The Vision



Vision plan demonstration

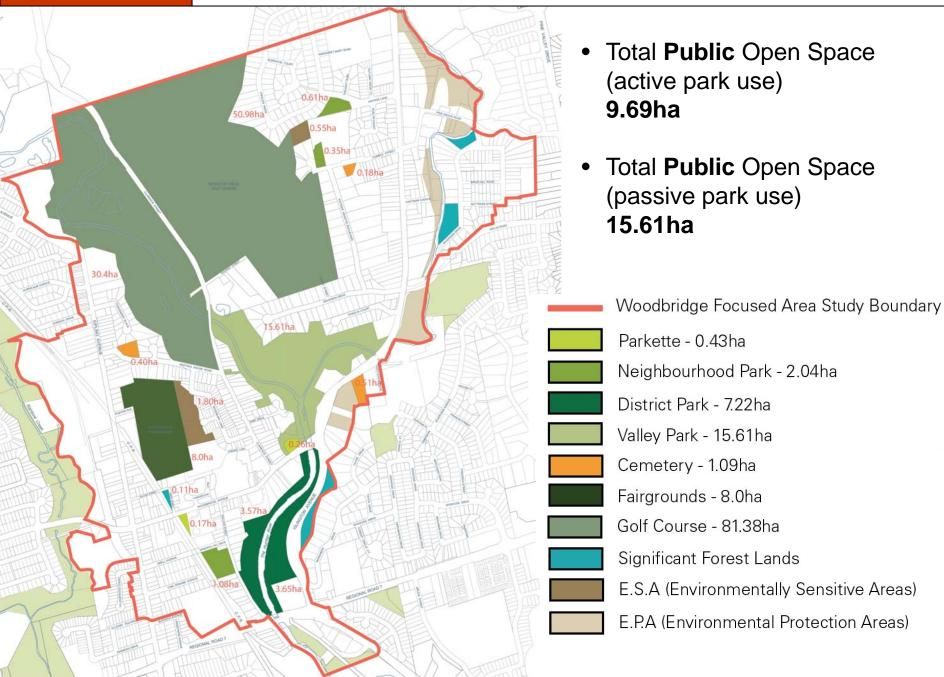
Demonstration of the Vision

Urban Design Guidelines Open Space



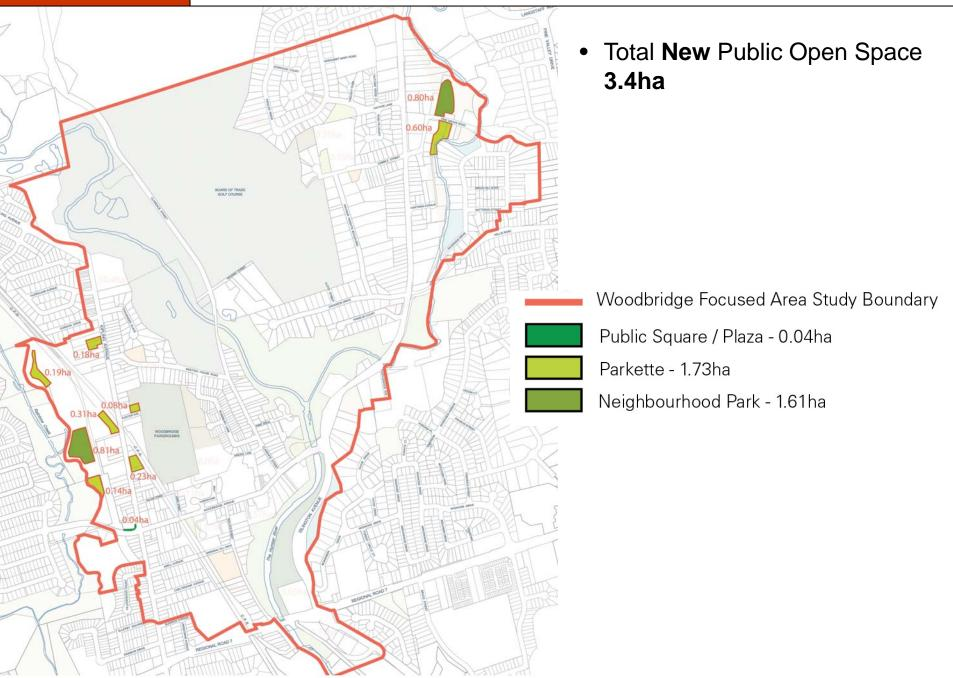
Guidelines

Open Space - Existing Parks and Open Space



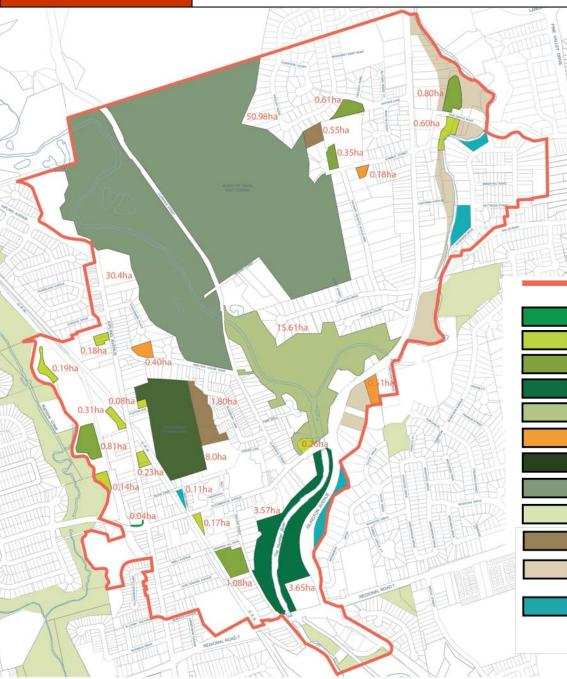
Guidelines

Open Space – Proposed Parks and Open Space



Guidelines

Open Space - A Complete Parks and Open Space Framework



- Total Public Open Space (active park use)
 13.07ha
- Total Public Open Space (passive park use)
 15.61ha

Woodbridge Focused Area Study Boundary

Public Square / Plaza - 0.04ha

- Parkette 2.16ha
- Neighborhood Park 3.65ha
- District Park 7.22ha
- Valley Parks 15.61ha

Cemetery - 1.09ha

Fairgrounds - 8.0ha

Golf Course - 81.38ha

Adjacent Park Opportunities

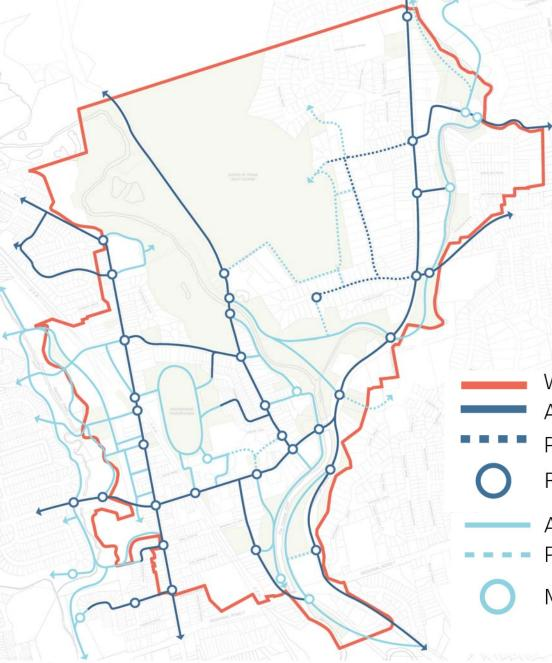
Environmentally Sensitive Areas - Trails Opportunities

Environmental Protection and Significant Forest Areas -Trail Opportunities

Significant Forest Lands

Guidelines

Open Space - A Complete Pedestrian and Bicycle Trails Network



Trails network established in:

- OPA #695
- OPA #597
- WHCD
- Woodbridge Core Urban
 Design Guidelines
- City of Vaughan Pedestrian and Bicycle Trails Master Plan
- + New trails identified in this study
- Woodbridge Focused Area Study Boundary
- Approved Road Trails
- Proposed Road Trails
 - Road Trail Heads
 - Approved Multi Use Trails
- Proposed Multi UseTrails
 - Multi Use Trail Heads

Guidelines Open Space - Views and Landmarks

