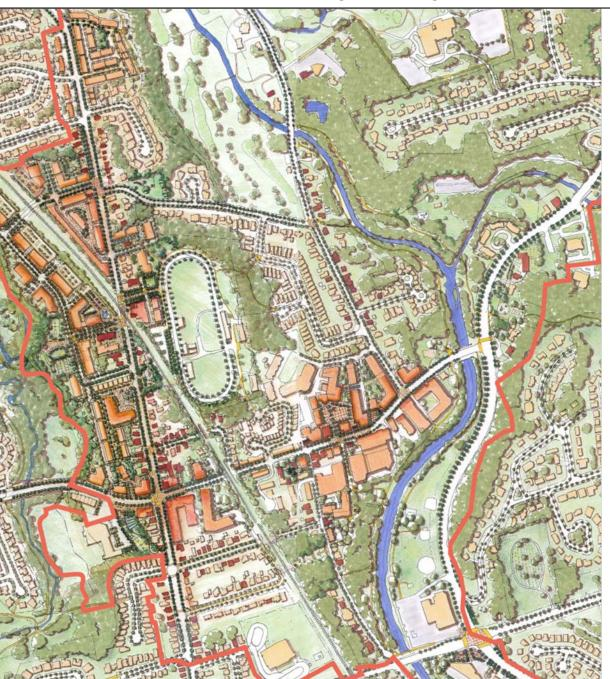
Urban Design Guidelines Specific









Protect heritage resources and heritage neighbourhoods

Protect heritage landscapes

Enhance Woodbridge Core:

- Create a pedestrian oriented, animated and distinct area
- Enhance the commercial street Woodbridge Avenue
- Create a community hub Market Lane
- Improve the public realm one that is walkable, connected, and accessible
- Establish a streetscape plan in keeping with the Kipling Avenue Corridor Master Plan

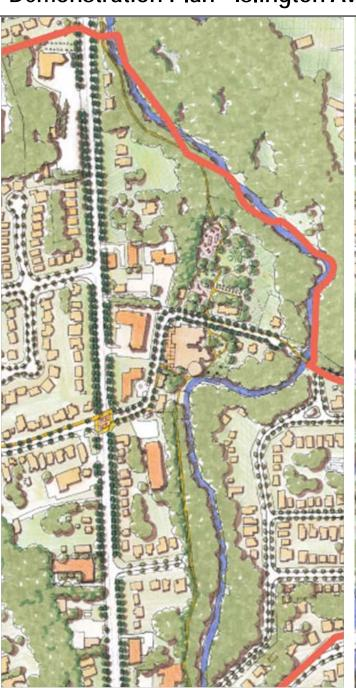
Create a community hub – Market Lane:

- Create a mixed-use community destination and landmark, with defined open spaces and animated at-grade uses
- Ensure a fine network of pedestrian connections that are linked to existing and proposed trails, neighbourhoods, and open spaces
- Create flexible and inviting open spaces to be used year-round, on a daily basis and in all four seasons
- Protect, enhance, and transition from all contributing heritage buildings in accordance with the WHCD policies
- Allow public/private land exchange opportunities to optimize development potential and configuration of the land
- Create a pedestrian priority zone with minimized surface parking, below grade parking and consolidated servicing access

Demonstration Plan - Kipling Avenue Corridor



- Permeable block patterns and a fine network of vehicular and pedestrian connections with a structure of landmark sites, gateways and nodes
- Increased public access and a hierarchy of linkages to main streets, new neighbourhoods, parks, trails and open space amenities
- A Streetscape Master Plan: double row of street trees, bike lanes, wide sidewalks, pedestrian priority nodes, safe crosswalks and active at-grade uses
- Mixed commercial/residential intensification along Kipling Avenue which respect the heritage fabric





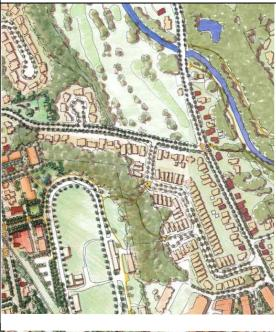
- Protect and enhance the heritage character and resources – the distinct neighbourhoods, Regional Significant Forests, and the Environmentally Sensitive Areas
- Establish a streetscape plan in keeping with the Kipling Avenue Corridor Master Plan
- Provide a diversity of land uses, densities, and house forms that enhance and define the character of the area
- Maintain the healthy neighbourhoods and distinct neighbourhood characteristics – deep frontyard setbacks, forest landscape setting, access to open spaces
- Ensure a multi-modal, transit friendly corridor provide frequent and accessible transit service and amenities, bike lanes, sidewalks, and street furniture



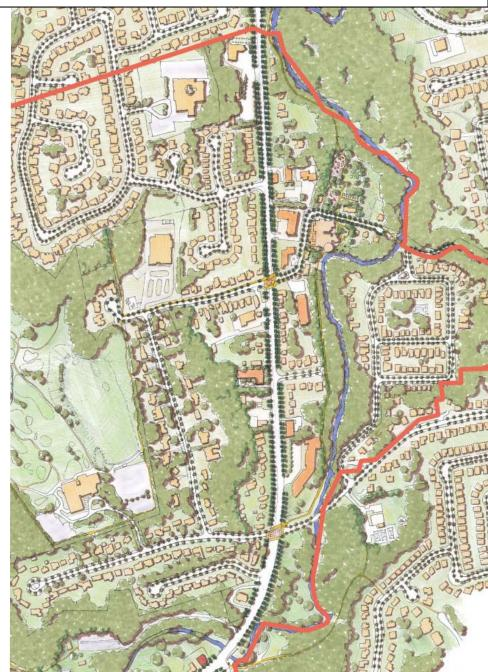
- Define the intersection as a "Gateway" into the Woodbridge Focused Area, with enhanced landscaping, and art
- Create a safe pedestrian movement with clearly marked crossings, signage, and enhanced streetscape treatments
- Improve the Woodbridge Memorial Arena frontage and pedestrian accessibility – provide enhanced landscaping, sustainable parking surfaces, and an improved pedestrian entryway
- Improve the south commercial frontages minimize the vehicular entryways, provide enhanced landscaping to screen parking lots, and maintain view corridors to valley

- Provide clear and visible access to the Humber River Valley and south trail connections
- Consider new park opportunities within the river valley behind the commercial uses
- Improve the mobility amenities such as bike racks, bus shelters, and wayfinding and trail signage

Demonstration Plan – The Stable Residential Neighbourhoods







- Protect the stable residential neighbourhoods, characterized by single family homes with deep frontyard setbacks and unique built form character; quiet, well connected accessible walkable streets, lined with healthy, mature trees, rolling topography; the proximity of large open spaces and heritage resources
- Respect and conserve adjacent heritage fabric and landscapes
- Improve the "green" character of the neighbourhood enhance existing heritage forests with additional tree planting and landscaping
- Protect significant views and connections to open spaces