BLOCK 27 Secondary Plan Public Open House # 3 April 5, 2017

AMEC Foster Wheeler | Natural Resource Solutions Inc. Macaulay Shiomi Howson Ltd. AUGHAN Hemson Consulting Ltd. | Tate Economic Research Inc. **Brook McIlroy Inc.** Archaeological Services Inc. | Halsall Associates Ltd.

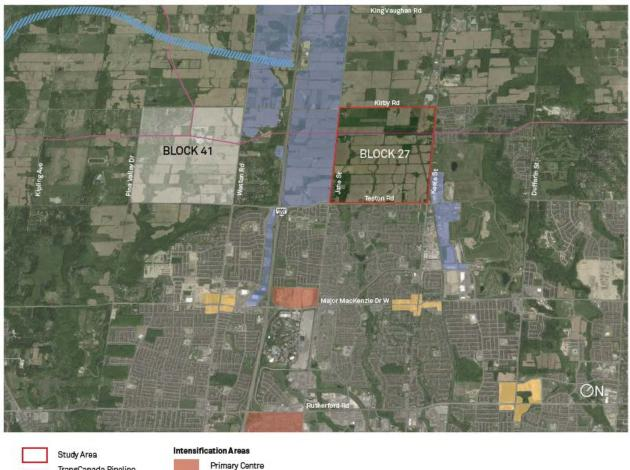
Presentation Outline

- Study Purpose
- Study Area
- Study Process and Status
- Supporting Studies
- Vision and Guiding Principles
- Key Structural Considerations
- Emerging Land Use Concept
- Evaluation

Study Purpose

To prepare a Secondary Plan for the New Community Area of Block 27. The Plan will guide future development of a community which will be primarily residential. It will have a mix of housing types, and will also include retail stores, restaurants, offices, parks, community facilities, and schools, as well as the new Kirby GO Rail Station.

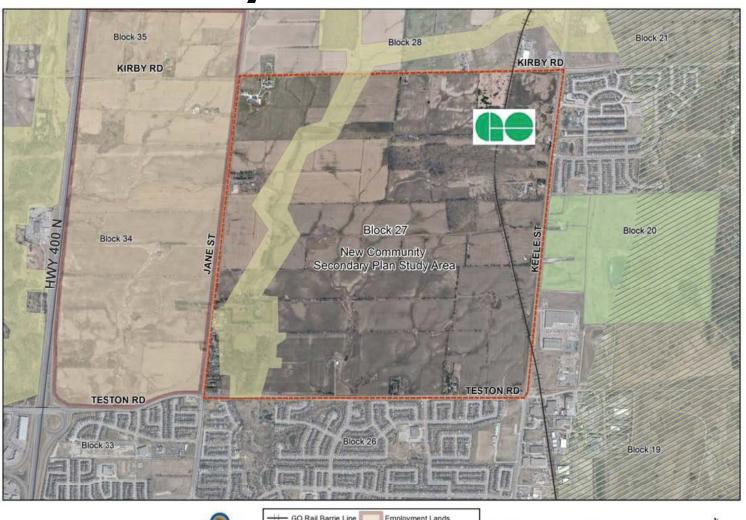
Study Area Context





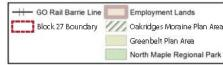
Note: For the exact location and size of Streets & Centres, please refer to Schedules in Vaughan Official Plan 2010.


Study Area Context





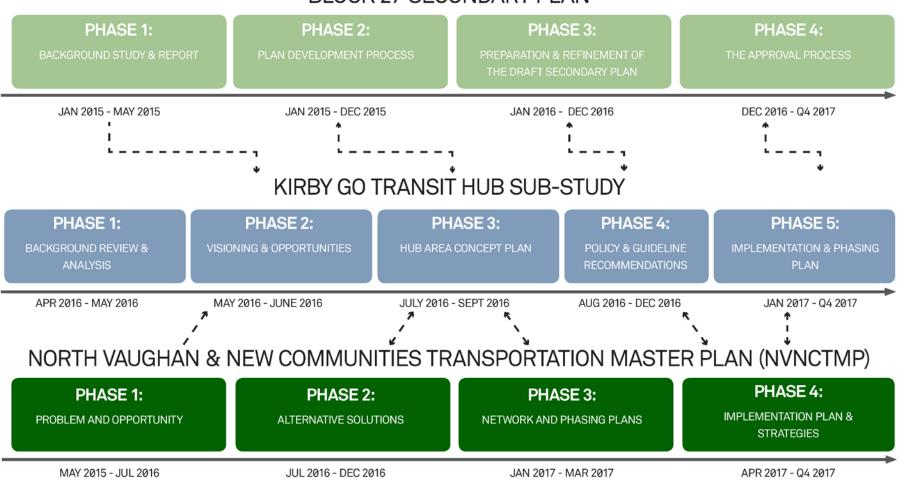






Study Process and Status

BLOCK 27 SECONDARY PLAN



Supporting Studies

- Secondary Plan Background Studies such as Land Budget/ Housing Mix Analysis and Community Services Needs Assessment
- Kirby GO Transit Hub Sub-Study to provide direction for the Local Centre to be developed around the proposed Kirby GO Transit Hub
- North Vaughan & New Communities
 Transportation Master Plan to develop a well-integrated and sustainable transportation network to accommodate growth in North Vaughan including the New Community Areas

Vision

Block 27 will be a complete community that prioritizes people, sustainability and livability with a high quality of urban design. The community will feature a range of low to mid-rise buildings that blend a variety of residential, commercial and institutional uses. It will be anchored by a local centre that features institutional uses such as schools, community facilities and a transit hub. Finally, building upon the area's abundant natural heritage features, a variety of parks and open spaces will provide residents with space for leisure and recreation.

Development Principles

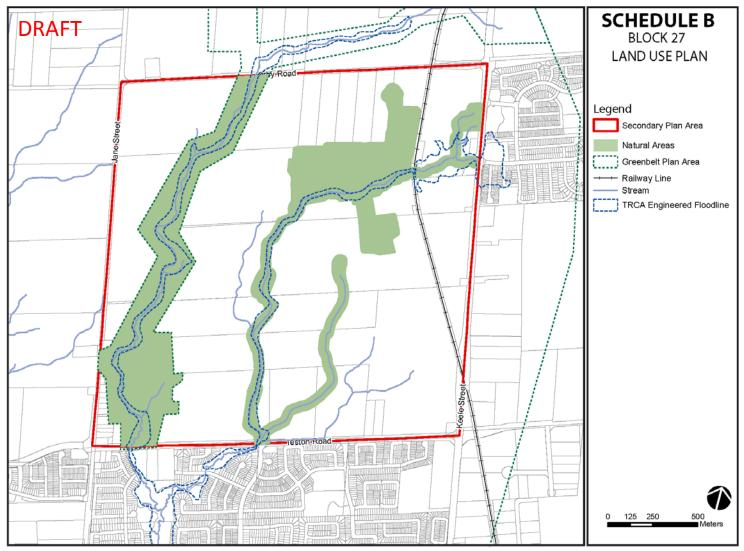
- An intimate community character through the use of Low-Rise and Mid- Rise building form and scale
- Walkable, sustainable and amenity-rich community
- Design excellence
- Streetscape design will support a variety of uses and conditions, including automobile, cycling and pedestrian activity
- Block configurations will follow modified grid pattern
- Seamless integration of alternative modes of transportation

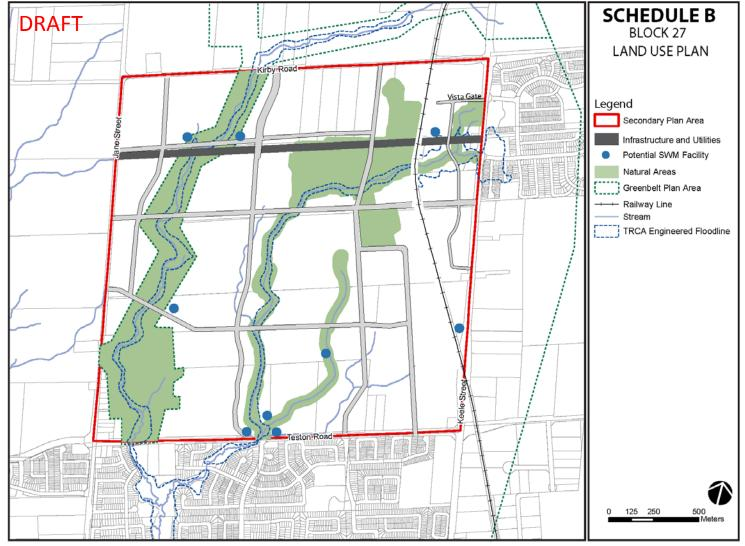
Development Principles

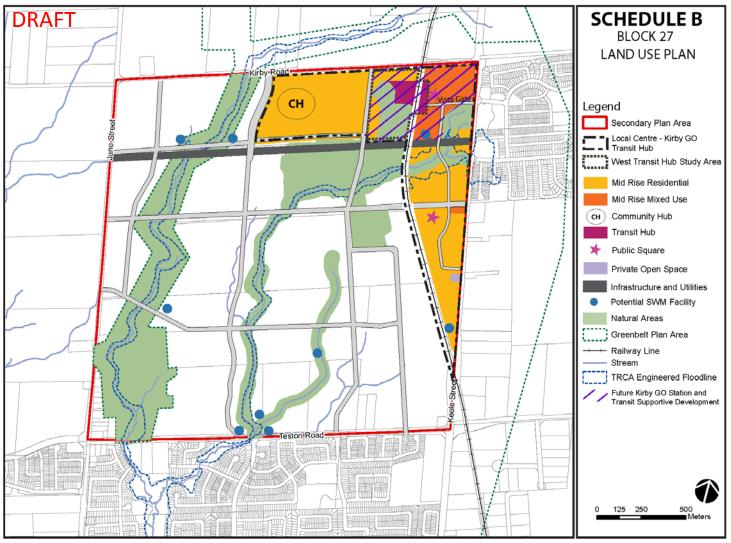
- Community facilities will be promoted and situated to create a social and cultural hub for the community
- A hierarchy of parks and open spaces with a range of programming opportunities
- Preservation of natural heritage features
- Sustainability will be encouraged through consideration of City guidelines

Secondary Plan Key Structural Elements

- Connected Natural Heritage Network
- Interconnected Grid-like pattern of streets and blocks that are walkable and cyclable
- Local Centre/GO Station
- High Quality integrated network of connected public parks and open spaces including connections to North Maple Regional Park east of Keele Street
- Provision for Community Hub, elementary schools and one secondary school
- Recognition of potential SWM locations

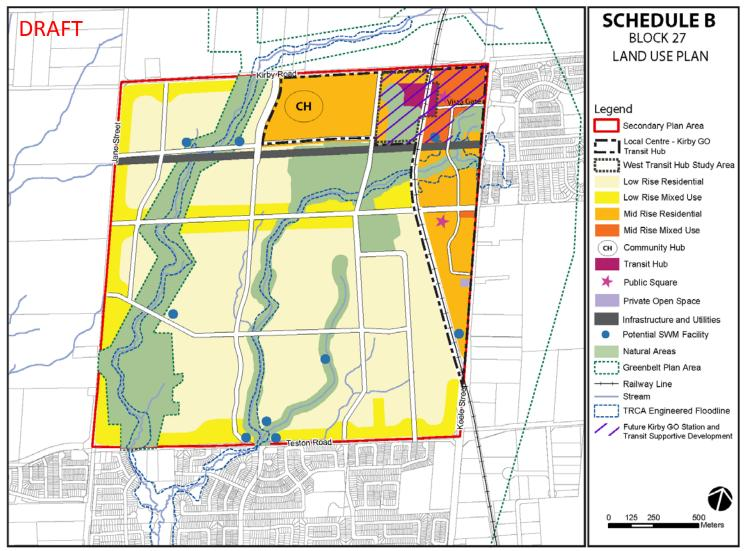






Local Centre/GO Station Precinct

- Area will develop as a Local Centre with:
 - Local retail, commercial, cultural and community services including a Community Hub;
 - Mid-Rise Mixed-Use in community core to the east of the tracks including residential and office uses as well as commercial uses
 - Mid-Rise Residential in other areas
 - Townhouses, stacked towns and low rise buildings may be located on the periphery adjacent to low and medium density residential

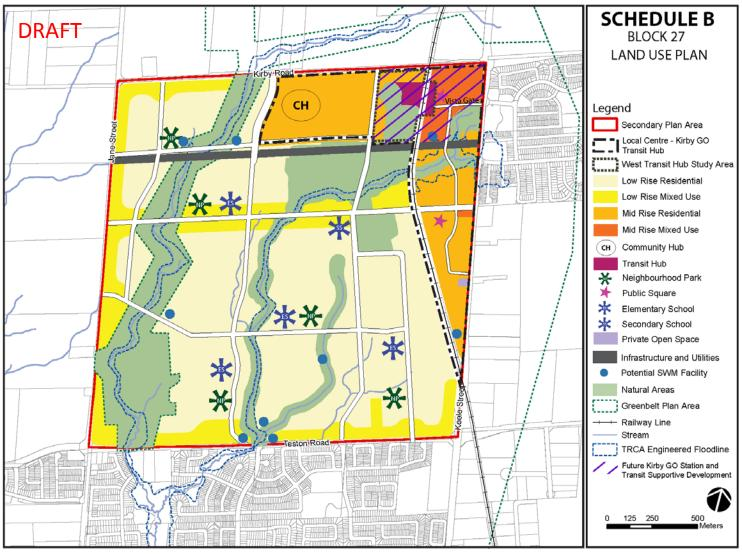


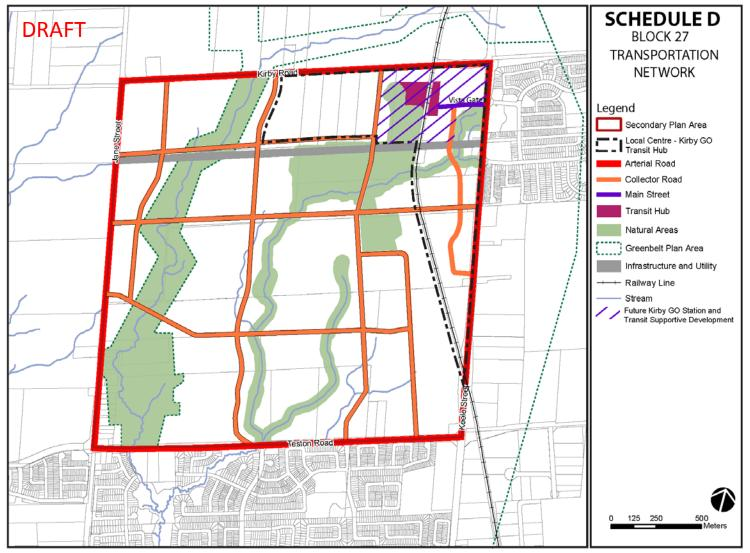
Low-Rise Residential

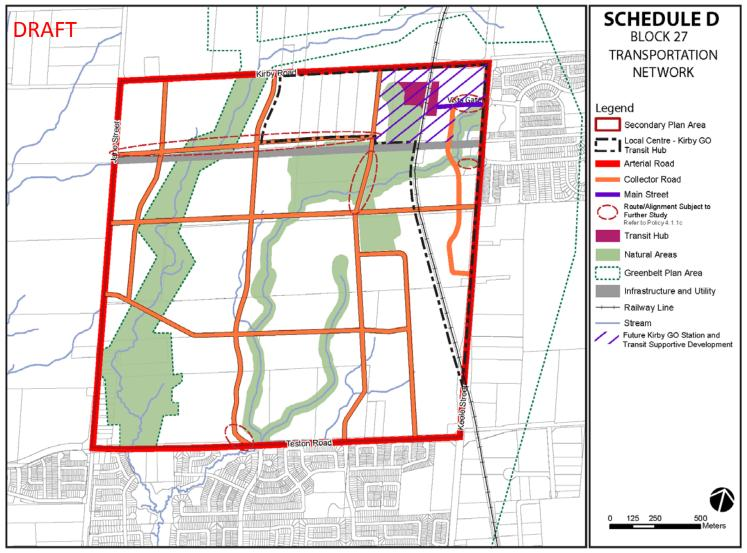
- Permitted uses:
 - Up to 3 storeys
 - Primarily Detached and Semi-Detached
 - Townhouses would also be permitted
 - Home occupations and private day care
 - Small-scale convenience retail

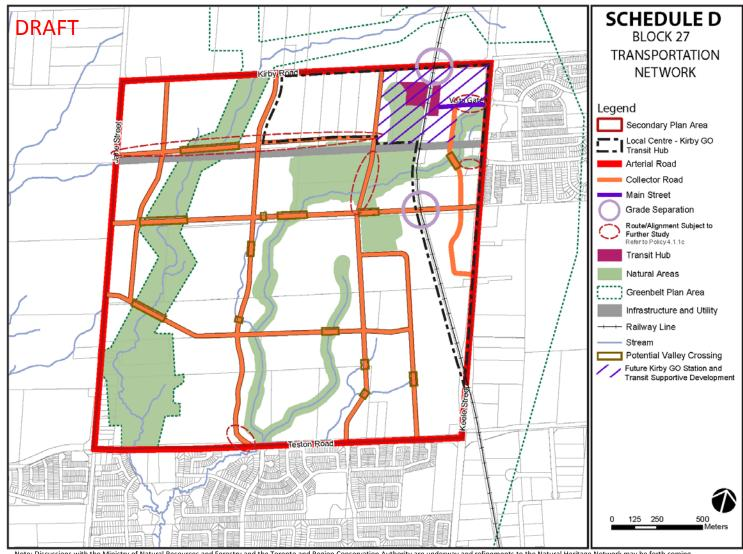
Low-Rise Mixed Use

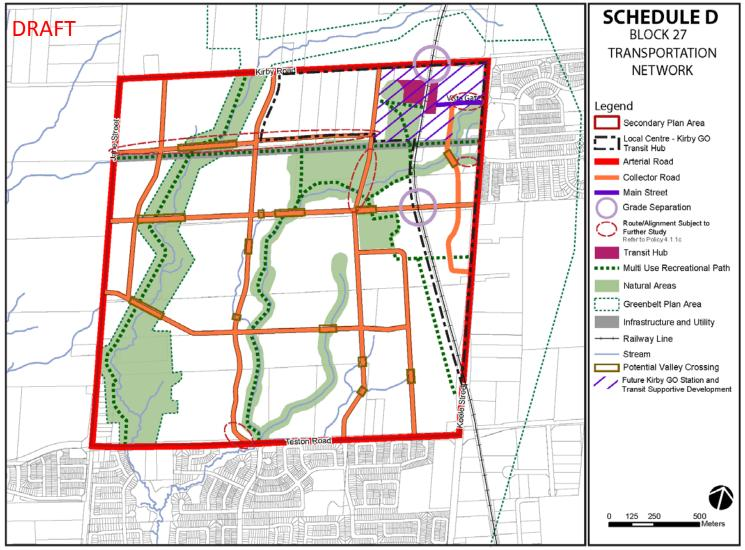
- Located along arterial roads and major east/west collector road
- Permits townhouses, stacked townhouses and Low-Rise Buildings as well as retail and office uses

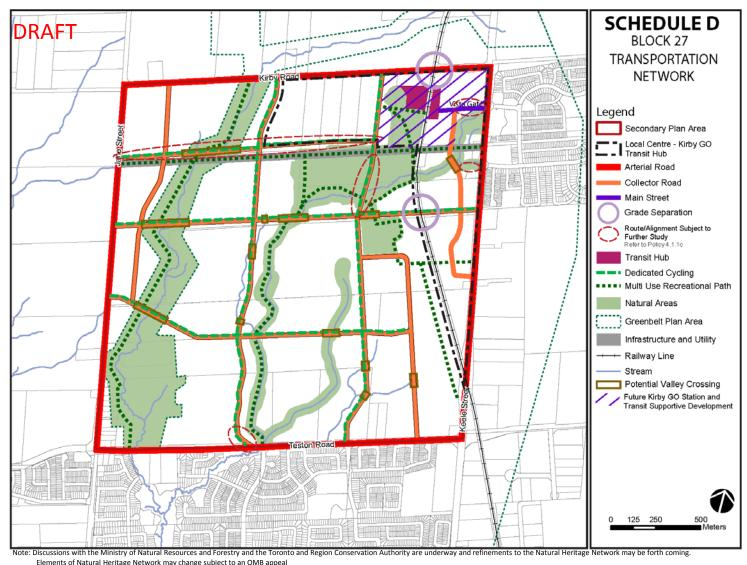




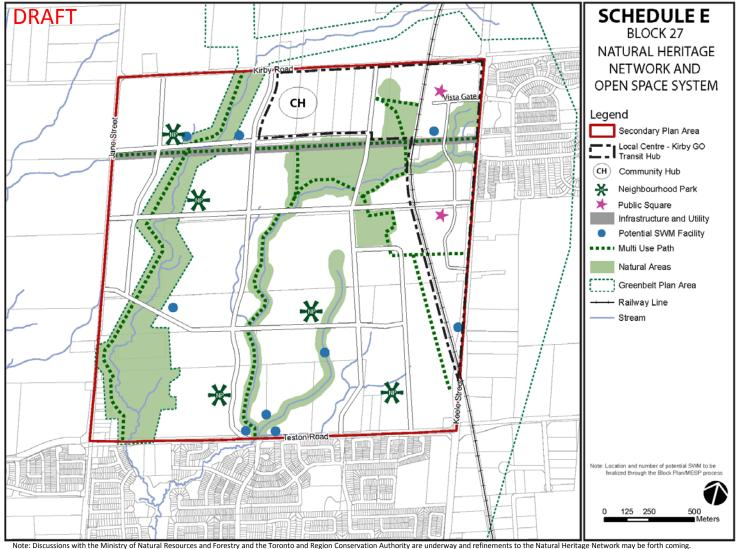








Secondary Plan: Open Space



Next Steps

- Proposed Secondary Plan policies and schedules will be reviewed and refined based on public input
- Review process will also include ongoing discussion with Metrolinx and other agencies
- Draft Secondary Plan including the proposed Transit Hub will be presented to Committee of the Whole and Council for their consideration at a statutory public meeting(opportunity for public input)
- Public input will be reviewed and a final recommended Secondary Plan prepared
- Recommended Secondary Plan will be brought forward to Committee of the Whole and Council (further opportunity for public input)
- Final Secondary Plan (if adopted by Council) to be forwarded to Region of York for review and approval

THANK YOU

Opportunities and Constraints

