

## **Edgeley Pond + Park** Public Meeting

February 21, 2017

## Purpose of the meeting

This Public Meeting is an opportunity for you to review the project background, process and provide input.

City of Vaughan staff and members of the Project Team are available to answer any questions that you may have about the project and how it may impact you.

Following this Public Meeting, all comments and suggestions will be reviewed and used to inform the design.



## Agenda

- Project Team
- Project Introduction
- Key Decision Points
- Draft Guiding Principles & Vision
- Help us design the park uses and landscapes through an interactive activity at the end of this presentation



## In the Beginning...



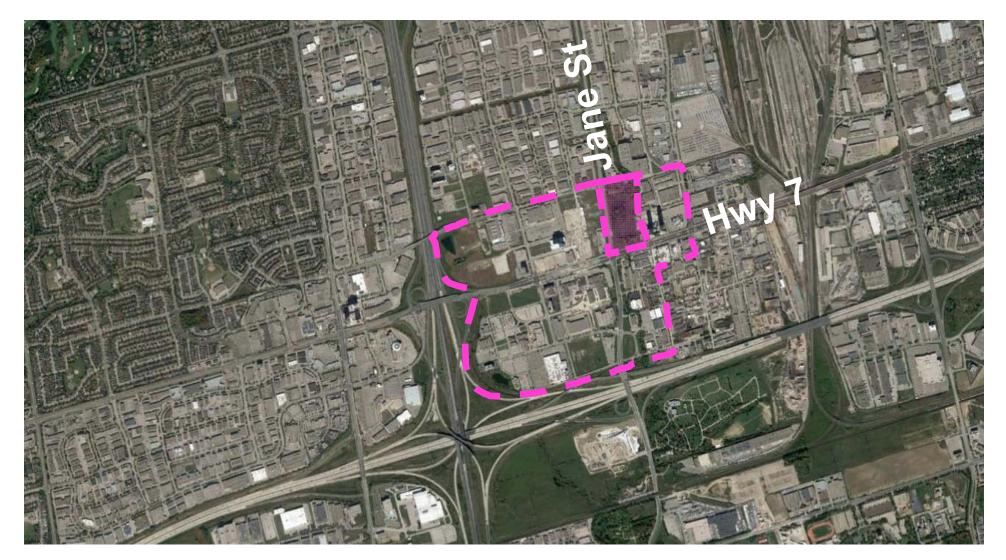


## The Village of Edgeley





## VMC Context






### Site Context





## **Project Introduction**

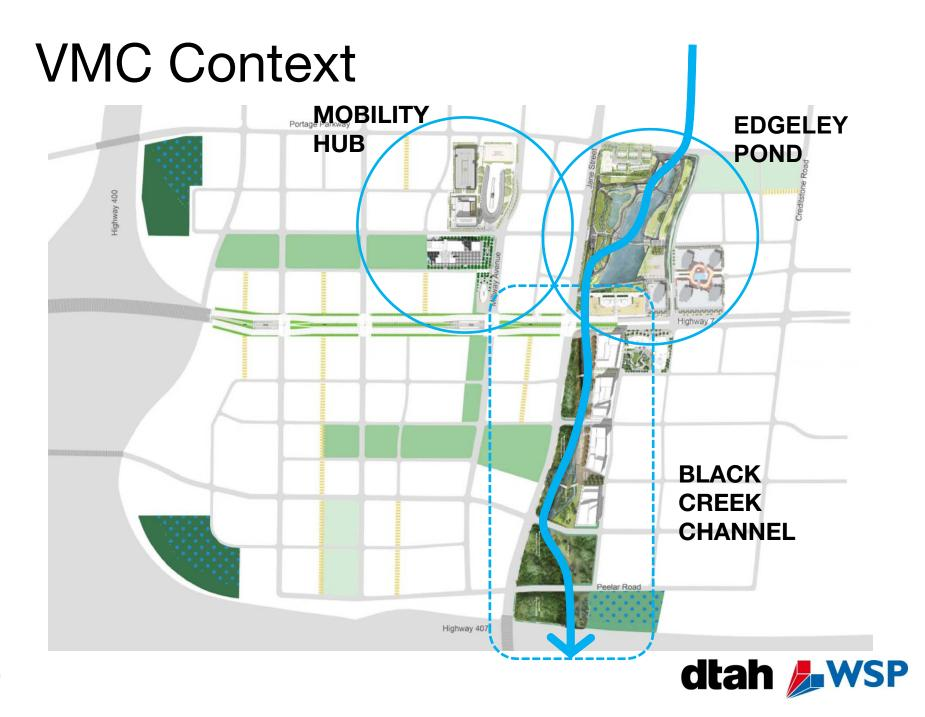
Stormwater Management



Public Park & Open Space







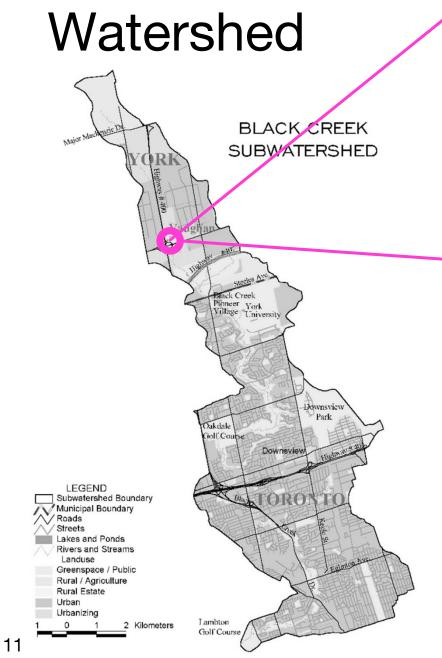
## Fulfilling the Vision for the VMC

"The upgraded pond and new naturalized creek channel will be **integrated in design** to a **high urban design** and **sustainability standard** and as complementary landscapes."

VMC Secondary Plan 5.6.7









What we know about the watershed:

- High imperviousness ratio / flashy hydrographs
- Humber River Watershed Plan

### What we know about upstream conditions:

 Upper watershed: 50% of baseflows generated upstream of Highway 7

### What we know about downstream conditions:

- Chronic flooding
- Aquatic and terrestrial habitat issues

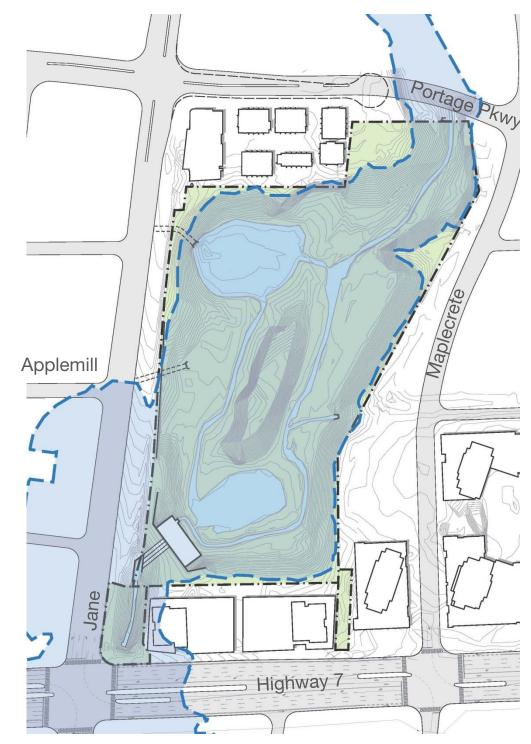
### Showcasing SWM Innovation:

 Update Hydrologic Model to provide reliable sustainability metrics




# This is a dynamic space

Current limits of Regulatory Floodplane (Hurricane Hazel 1954)



## Approved VMC Municipal Servicing EA Master Plan

Plan produced in 2012





## **Black Creek EA Process** & Financial Strategy

LEGEND




# TMIG and Schollen Plan

Plan produced in 2015



## Black Creek / Jane Street

Looking North





## North SWM Pond

Looking North





## Large Weir Structure

### Looking North East





## South SWM Pond

### Looking South East

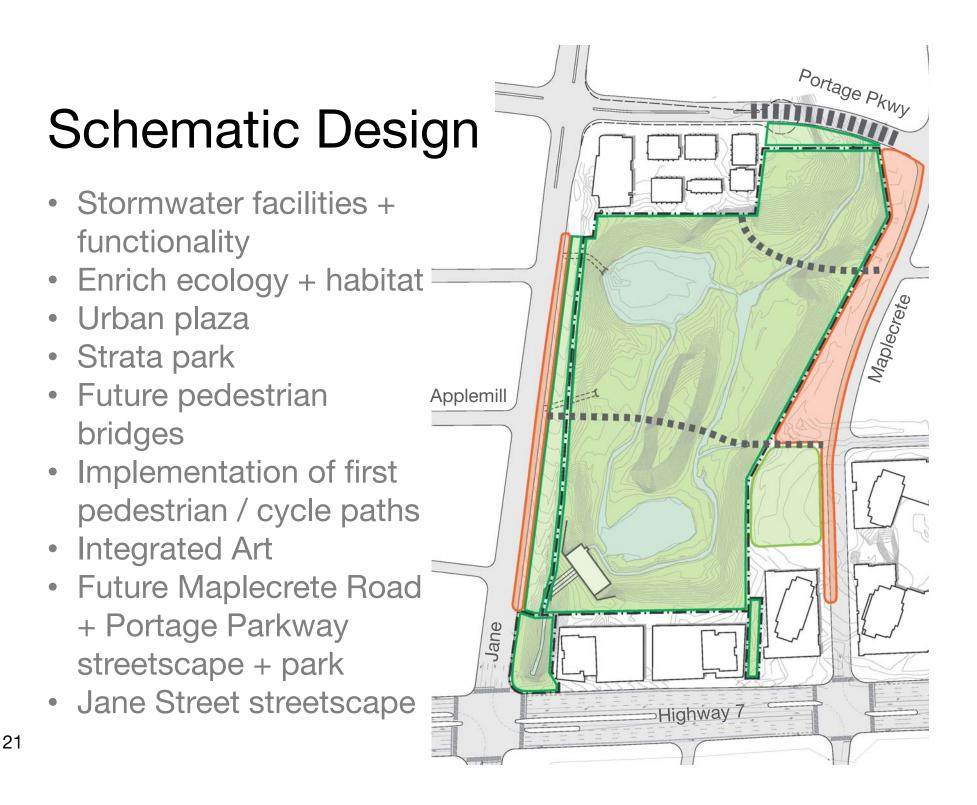




## **Fixed Points**

- SWM outfalls
- Proposed Applemill outfall
- Elevation + size of existing Black Creek culvert under Hwy 7
- Elevation + alignment of existing northern entry of Black Creek into Edgeley Park
- Existing + proposed grades adjacent to streets and developments
- Block 5 parking garage grades



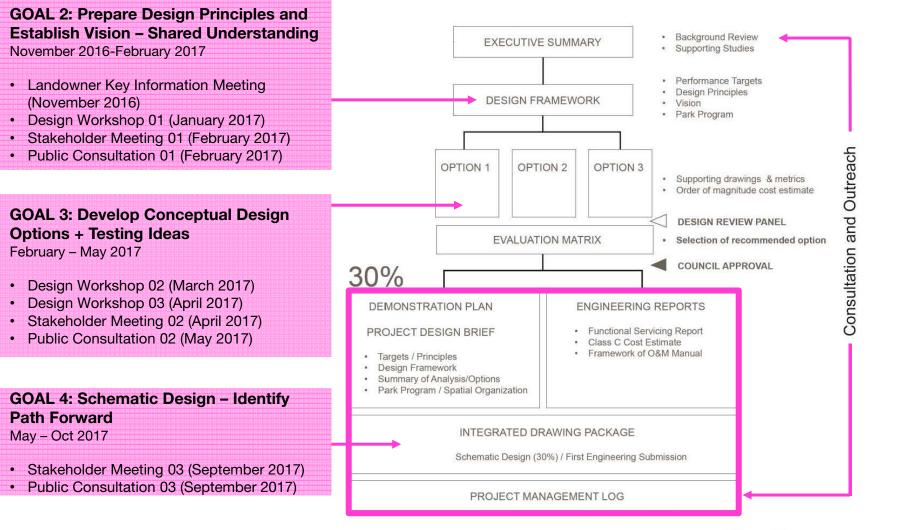


## **Detailed Design**

- SWM facilities + functionality
- Enrich ecological + habitat
- Urban plaza
- Strata park
- Implementation of first pedestrian / cycle paths
- Integrated Art



## **Project Process**





# What activities should take place in the park?





# What kind of landscapes should be in the park?















## What role does the Black Creek play in the form of the park?















## What are the desired public uses?

- Flexible spaces for gathering / events?
- Children's play opportunities?
- Splash pad?
- Accessible walking circuits with multiple trail loop options?
- Outdoor skating?
- Bird observation deck?
- Sustainable / stormwater information + education?
- Community gardens?
- Integrated art in the park?

- All-season washroom facilities?
- VMC wetland arboretum?
- Innovative re-use of stormwater?
- Aesthetic water body (potential for recreation)?
- Sustainable transitional water feature?
- Dog off-leash area?
- Art garden with revolving installations?
- Picnic / shelter areas?



**Big Picture** 

- This site has terrific potential
- Needs to be unique, innovative + aesthetically pleasing
- This project can make people more excited about the VMC
- The stormwater ponds need to be functional but they also have to give people a reason to come to the park
- Figuring out how to pay for this park and future work along Black Creek south of Hwy 7 is a significant accomplishment



Design

- Define the soul of the project
- Use foresight to imagine what the city will look like in 20-30 years
- Location, access and connectivity are key. The park is within 5 minutes to the subway.
- Engage the senses
- Consider the park in context with future parks nearby (Edgeley Pond + Park could be a place of tranquility and reflection)



Park Uses

30

- Create opportunities to walk this is a priority
- There should be places to sit
- Create flexible spaces for programming
- Park use ideas: public art, fountains, moving water, washroom facilities

Water Management

- Make sure the ponds manage SWM water and protect upcoming developments
- Consider SWM water quality treatment + maintenance
- Connect to the Black Creek work happening south of Hwy 7
   dtah JSP

Process

- Be clear on what's open and not open for design influence
- Engage stakeholders and the public early

Timing

 Stay connected with adjacent developments to align construction timing as much as possible



## **Draft Vision Elements**

A dynamic and iconic integrated open space that:

- Improves Black Creek water quality
- Improves SWM water quality
- Control flooding
- Celebrate water and the Black Creek heritage
- Builds on native ecology
- Functioning ecological creek
- Connect the VMC
  neighbourhood
- Reflects on local history
- Creates a unique public experience

- Mature tree canopy
- Year-round programming and amenities
- Provides strong connections to adjacent developments
- Enhance animal and bird habitat
- Create space for gathering
- Connect urban to natural experiences
- Protect and enhanced natural heritage
- Incorporates public art
- Showcase innovate sustainable landscapes



## **Draft Principles**

- 1. A Park for People
- 2. Celebrate Water
- 3. Enhance Ecology + Establish Habitat
- 4. Create a Hierarchy of Connections
- 5. Transition Space Between Urban + Natural Landscapes
- 6. Demonstrate + Educate + Activate
- 7. Create an Iconic Landscape
- 8. Design for the Future







## Edgeley Pond + Park

Keep up to date at Vaughan.ca/EdgeleyPond

Email us at edgeley@dtah.com

