EXTRACT FROM COUNCIL MEETING MINUTES OF JUNE 28, 2016

Item 45, Report No. 27, of the Committee of the Whole, which was adopted, as amended, by the Council of the City of Vaughan on June 28, 2016, as follows:

By receiving Communication C11 from Oliver Dawson and Lisa Johnson, dated June 28, 2016.

PROPOSED ADDITION TO THE REGISTER OF PROPERTY OF CULTURAL HERITAGE VALUE All WARDS – CITY WIDE

The Committee of the Whole recommends:

1) That the Heritage Vaughan recommendation contained in the following report of the City Clerk, dated June 21, 2016, be approved:

Recommendation

45

The City Clerk, on behalf of the Heritage Vaughan Committee, forwards the following recommendation from its meeting of June 15, 2016 (Item 2, Report No. 4) for Council's consideration:

The Heritage Vaughan Committee recommends:

- 1) That the recommendation contained in the following report of the Director of Development Planning, dated June 15, 2016, be approved; and
- 2) That Communication C1, from Mr. Don Given, Malone Given Parsons Ltd., Renfrew Drive, Markham, dated June 15, 2016, be received.

Report of the Director of Development Planning, dated June 15, 2016

Recommendation

The Director of Development Planning recommends:

 THAT Council approve the proposed additions to the Heritage Register of Property of Cultural Heritage Value as per Section 27 of the Ontario Heritage Act.

Contribution to Sustainability

This report is consistent with the goal and objective within *Green Directions Vaughan*, the City's Community Sustainability and Environmental Master Plan, specifically:

Goal 4: To create a vibrant community where citizens, business and visitors thrive

Objective 4.1: "To foster a city with strong social cohesion, an engaging arts scene, and a clear sense of its culture and heritage"

Economic Impact

There are no requirements for new funding associated with this report.

Communications Plan

All current property owners of the properties noted in this report have been notified via mail and have been invited to the Heritage Vaughan Committee meeting where this proposal will be presented.

EXTRACT FROM COUNCIL MEETING MINUTES OF JUNE 28, 2016

Item 45, CW Report No. 27 - Page 2

All materials related to the Heritage Vaughan Committee are posted on the City's website.

Purpose

The purpose of this report is for Heritage Vaughan Committee to consider the proposed additions to the Register of Property of Cultural Heritage Value as per Section 27 of the Ontario Heritage Act

Background - Analysis and Options

Background

Section 27 of the Ontario Heritage Act enables municipalities to create a Heritage Register of properties of "cultural heritage value or interest". The current City of Vaughan Register was established and approved by Council on June 27, 2005. The Register has not been updated since that date. The Register also includes properties that are individually Designated under Part IV, Section 29 of the Ontario Heritage Act.

Criteria for Determining Cultural Heritage Value

Ontario Regulation 9/06 defines what constitutes "cultural heritage value or interest". The complete version of this regulation can be viewed at www.ontario.ca. Properties are deemed to have cultural heritage value if they possess one or more of the following:

- 1. Design Value or Physical Value
- Historical or Associative Value
- Contextual Value

All of the properties recommended for inclusion on the Register have been evaluated and it is determined that they possess at least one of the three criteria for cultural heritage value or interest.

City of Vaughan Policies

Section 6.1.2.1 in Vaughan Official Plan (VOP) 2010 states that the City shall maintain a Register of Cultural Heritage Resources.

Sections 6.1.2.3 and 6.1.2.4 in VOP 2010 require that heritage resources that are not yet Listed on the Register be evaluated and included on the Register when deemed to have cultural heritage value and that "identification of cultural heritage resources is an on-going process". Additions to the register may be made through evaluations that arise from development activities.

Benefits

Currently, the City of Vaughan maintains a heritage inventory of approximately 1200 properties that includes all designated and registered properties as well as properties that are only "of interest". The Official Plan contains policies that pertain to these properties "of interest" and these properties are typically evaluated through submitted development applications. These properties "of interest" do not benefit from any protection under the Ontario Heritage Act. For instance, there is no mechanism to stop or slow down a demolition application for a property of interest.

Properties Listed on the Register, however, are protected under the *Ontario Heritage Act* because demolition proposals require a decision by Council. Once a proposal under the *Ontario Heritage Act* is submitted for demolition to the City, Council must render a decision within 60

EXTRACT FROM COUNCIL MEETING MINUTES OF JUNE 28, 2016

Item 45, CW Report No. 27 - Page 3

days. It should be noted that the Act specifically states that a property cannot be added to the Register after a demolition application has been submitted. This is to encourage proactive listing and a transparent process.

Properties proposed to be Listed on the Register

All of the following properties proposed to be Listed on the Register are already included on the inventory as properties "of interest", and are being recommended by Cultural Heritage staff within the Vaughan Development Planning Department to be added to the Heritage Register of Property of Cultural Heritage Value as per Section 27 of the Ontario Heritage Act, as they all contribute as follows:

1) 46 Monsheen Drive (Attachment #1)

Design Value or Physical Value - Designed by noted Canadian architect Jerome Markson and nicknamed "the television house", this property is a Canadian regional variant of the 1950s modernist style. The building uses existing topography and landscaping to create a smooth transition between house and environment and utilizes earth-tone materials.

Historical or Associative Value – This property is part of the post-World War II inventory of custom designed homes in the modernist style that were constructed in Vaughan. It is also has associative value due through its association with its designer Jerome Markson.

Contextual Value - The subject property is important in defining, maintaining and supporting the mid-Century modernist Seneca Heights development, envisioned and realized by builder and land developer Jack Grant in the early 1950s, a time of post-war growth for the Woodbridge Community. Furthermore, the house and property is physically and visually linked to its location on the Humber River ravine.

2) 82 Monsheen Drive (Attachment #2)

Design Value or Physical Value - This property is a Canadian regional variant of the 1950s modern style, built in 1958, and is associated with the work of Stanley Bennett Barclay. Barclay was a partner in practice of Eric Arthur in their firm Fleury, Arthur, Barclay and Stern (1949-1965). The architectural design of the house represents a fluid relationship between interior, exterior and interior spaces, and an uncluttered flow of interior spaces, where clarity of structural elements and non-load-bearing partitions is discerned.

Historical or Associative Value – This property is part of the post-World War II inventory of custom designed homes in the modernist style that were constructed in Vaughan.

Contextual Value - The subject property is important in defining, maintaining and supporting the mid-Century modernist Seneca Heights development, envisioned and realized by builder and land developer Jack Grant in the early 1950s, a time of post-war growth for the Woodbridge Community. Furthermore, the house and property is physically and visually linked to its location on the Humber River ravine.

3) 2720 King-Vaughan Road (Attachment #3)

Design Value or Physical Value - This property is an excellent example of an 1890s Ontario Farmhouse but with wider proportions than other Vaughan examples. It is constructed of brick with a side-gable roof and 2 over 2 and 1 over 1 hung windows with a central front gable and hipped-roof verandah.

EXTRACT FROM COUNCIL MEETING MINUTES OF JUNE 28, 2016

Item 45, CW Report No. 27 - Page 4

Historical or Associative Value - It is known as the McBride House, due to its longstanding association with the McBride family, an early settler family of Vaughan and King Township. David McBride is listed as the owner in the 1860 Tremaine Map.

Contextual Value - The property also contains several farm buildings from different periods creating a significant context as a rural cultural heritage landscape.

4) 8811 Huntington Road (Attachment #4)

Design Value or Physical Value - The building associated with this property is known as the Henry Burton House and was constructed in 1832 in the Georgian Cottage style. The building is a one and a half storey (likely log construction) building with a one storey rear tail with horizontal wood siding and board and batten siding on a rubble stone foundation. This property was evaluated by staff and received a grade of 74/100. According to the Built Heritage Evaluation, which is based on Ontario Regulation 9/06 (Criteria for Determining Cultural Heritage Value or Interest) but includes additional information, properties ranging from 60-79 are "Significant" while properties 80-100 are deemed as "Very Significant" (Attachment #4).

Historical or Associative Value – Henry Burton was a stone mason and one of the original European settlers in this area Vaughan. Burton came from Hawick, Roxburghshire, Scotland, in 1830.

Contextual Value – The house is a typical farmhouse type property with a series of buildings on a large rural lot setback far from the main road.

5) <u>10980 Jane Street</u> (Attachment #5)

Design Value or Physical Value - The subject property is an archetypical example of the Ontario Farmhouse, also referred to as Ontario Gothic, architectural style. This one and a half storey side gable brick building with a front facing dormer is a highly popular architectural style in farm properties in Vaughan and Ontario. The building is a wood-frame construction with a brick veneer laid out in stretcher bond on a coursed rubble stone foundation. The building contains 2/2 hung windows with detailed frames on both the windows and doors. On the exterior, the windows are detailed with substantial arches. The front porch is an Edwardian style porch, so this was likely a later construction or replacement in the 1920s.

This property was evaluated by Cultural Heritage staff and it received a grade of 76/100. According to the Built Heritage Evaluation, which is based on Ontario Regulation 9/06 (Criteria for Determining Cultural Heritage Value or Interest) but includes additional information, properties ranging from 60-79 are "Significant" while properties 80-100 are deemed as "Very Significant" (Attachment #5).

Historical or Associative Value – The house was constructed circa 1880 in a style that was common in the 1860s and the porch was replaced or added in the 1920s.

The property is associated with Thomas Armstrong who was a labourer from Ireland and likely continued farming practices on the subject property in Vaughan.

Contextual Value – The subject property is located in Teston Village, formerly known as Thamesville, on the west side of Jane Street. The area known as Teston Village occupies the area of Jane and Teston and is comprised of both commercial properties and farmland properties. The east side of this portion of Jane Street contains commercial-type buildings that were built close to the road to create a street presence to cater to pedestrian traffic. 10980 Jane Street is located on the west side of Jane and set farther back into the property as this building

EXTRACT FROM COUNCIL MEETING MINUTES OF JUNE 28, 2016

Item 45, CW Report No. 27 - Page 5

functioned as a farmhouse and provides a contrast to the historical type of development on the east side of Jane Street.

6) 10533 Keele Street (Attachment #6)

Design Value or Physical Value - This property is a unique example of a wood-clad board and batten 1890s Ontario Farmhouse. It is a 1 ½ storey side-gable building with 1 over 1 hung windows and a central gable on the front elevation (Attachment #6).

Historical or Associative Value – This house on this property was constructed in the 1890s. According to the 1878 Historical Atlas of the County of York, the south half of Concession 3, Lot 24 was owned by Archibald McQuarrie while the north half was owned by T. Watson. 10533 Keele Street appears to fall within the south half. Archibald McQuarrie, sat on Vaughan Township Council as a Councillor in 1872 and 1873. He was also a Trustee of Hope School S.S. No. 5 and helped with the purchasing of land for the new school. Archibald married Emma Pickering and together they had ten children (Reaman).

Contextual Value – The subject property is located outside the official boundaries of the Maple Heritage Conservation District but, historically, was associated with the Village of Maple.

7) 9151 Huntington Road (Attachment #7)

Design Value or Physical Value - This property is a 2 storey brick and stone foundation Georgian house, constructed circa 1850.

Historical or Associative Value - It is known as the John Fleming House and is associated with the Fleming family who arrived in Vaughan Township in the 1830's and was a significant family within the area.

Contextual Value – the property is associated with the hamlet of Elder's Mills.

Relationship to Term of Council Service Excellence Strategy Map (2014-2018)

This report relates to the Term of Council Service Excellence Strategy Map (2014-2018) by supporting the following initiative:

Support and promote arts, culture, heritage and sports in the community

Regional Implications

N/A

Conclusion

Cultural Heritage staff have evaluated these seven properties to determine that they contain sufficient cultural heritage value or interest to be included on the Register of Property of Cultural Heritage Value. These recommendations fulfil specific policies in Section 6 of the City of Vaughan's Official Plan. Should the Committee concur, the staff recommendation can be adopted.

- 1. Photograph of 46 Monsheen Drive
- 2. Photographs of 82 Monsheen Drive
- 3. Photograph of 2720 King-Vaughan Road

EXTRACT FROM COUNCIL MEETING MINUTES OF JUNE 28, 2016

Item 45, CW Report No. 27 - Page 6

- 4. Photographs of 8811 Huntington Road
- 5. Photographs of 10980 Jane Street
- 6. Photograph of 10533 Keele Street
- 7. Photograph of 9151 Huntington Road
- 8. Context Location Map
- 9. Communication C1 from D. Given, Malone Given Parsons Ltd.

Report prepared by:

Daniel Rende, Cultural Heritage Coordinator, ext. 8112 Katrina Guy, Cultural Heritage Coordinator, ext. 8115 Moira Wilson, Senior Urban Designer, ext. 8353 Rob Bayley, Manager of Urban Design and Cultural Heritage, ext. 8254

(A copy of the attachments referred to in the foregoing have been forwarded to each Member of Council and a copy thereof is also on file in the office of the City Clerk.)

Magnifico, Rose

Subject:

FW: Council meeting June 28, 2016 - Item #45 Report No. 27 of the Committee of the

Whole

Communication
COUNCIL: June 28/16

----Original Message-----

From: Oliver Dawson [mailto:odawson@sympatico.ca]

Sent: Tuesday, June 28, 2016 6:51 AM

To: Clerks@vaughan.ca

Subject: Council meeting June 28, 2016 - Item #45 Report No. 27 of the Committee of the Whole

To whom it may concern,

Regretfully we were not able to attend the meeting on June 15th but would like to declare our support for this ongoing initiative. Our 82 Monsheen Drive property in Woodbridge is listed and we encourage our Seneca Heights neighbours who live in Mid Century Modern designed homes to consider the same.

Preserving our heritage is an important factor in securing value for the future.

Thank you.

Oliver Dawson & Lisa Johnson

COMMITTEE OF THE WHOLE JUNE 21, 2016

PROPOSED ADDITION TO THE REGISTER OF PROPERTY OF CULTURAL HERITAGE VALUE AII WARDS – CITY WIDE

Recommendation

The City Clerk, on behalf of the Heritage Vaughan Committee, forwards the following recommendation from its meeting of June 15, 2016 (Item 2, Report No. 4) for Council's consideration:

The Heritage Vaughan Committee recommends:

- 1) That the recommendation contained in the following report of the Director of Development Planning, dated June 15, 2016, be approved; and
- 2) That Communication C1, from Mr. Don Given, Malone Given Parsons Ltd., Renfrew Drive, Markham, dated June 15, 2016, be received.

Report of the Director of Development Planning, dated June 15, 2016

Recommendation

The Director of Development Planning recommends:

1. THAT Council approve the proposed additions to the Heritage Register of Property of Cultural Heritage Value as per Section 27 of the *Ontario Heritage Act*.

Contribution to Sustainability

This report is consistent with the goal and objective within *Green Directions Vaughan*, the City's Community Sustainability and Environmental Master Plan, specifically:

Goal 4: To create a vibrant community where citizens, business and visitors thrive

Objective 4.1: "To foster a city with strong social cohesion, an engaging arts scene, and a clear sense of its culture and heritage"

Economic Impact

There are no requirements for new funding associated with this report.

Communications Plan

All current property owners of the properties noted in this report have been notified via mail and have been invited to the Heritage Vaughan Committee meeting where this proposal will be presented.

All materials related to the Heritage Vaughan Committee are posted on the City's website.

Purpose

The purpose of this report is for Heritage Vaughan Committee to consider the proposed additions to the Register of Property of Cultural Heritage Value as per Section 27 of the Ontario Heritage Act.

Background - Analysis and Options

Background

Section 27 of the Ontario Heritage Act enables municipalities to create a Heritage Register of properties of "cultural heritage value or interest". The current City of Vaughan Register was established and approved by Council on June 27, 2005. The Register has not been updated since that date. The Register also includes properties that are individually Designated under Part IV, Section 29 of the Ontario Heritage Act.

Criteria for Determining Cultural Heritage Value

Ontario Regulation 9/06 defines what constitutes "cultural heritage value or interest". The complete version of this regulation can be viewed at www.ontario.ca. Properties are deemed to have cultural heritage value if they possess one or more of the following:

- 1. Design Value or Physical Value
- 2. Historical or Associative Value
- 3. Contextual Value

All of the properties recommended for inclusion on the Register have been evaluated and it is determined that they possess at least one of the three criteria for cultural heritage value or interest.

City of Vaughan Policies

Section 6.1.2.1 in Vaughan Official Plan (VOP) 2010 states that the City shall maintain a Register of Cultural Heritage Resources.

Sections 6.1.2.3 and 6.1.2.4 in VOP 2010 require that heritage resources that are not yet Listed on the Register be evaluated and included on the Register when deemed to have cultural heritage value and that "identification of cultural heritage resources is an on-going process". Additions to the register may be made through evaluations that arise from development activities.

Benefits

Currently, the City of Vaughan maintains a heritage inventory of approximately 1200 properties that includes all designated and registered properties as well as properties that are only "of interest". The Official Plan contains policies that pertain to these properties "of interest" and these properties are typically evaluated through submitted development applications. These properties "of interest" do not benefit from any protection under the Ontario Heritage Act. For instance, there is no mechanism to stop or slow down a demolition application for a property of interest.

Properties Listed on the Register, however, are protected under the *Ontario Heritage Act* because demolition proposals require a decision by Council. Once a proposal under the *Ontario Heritage Act* is submitted for demolition to the City, Council must render a decision within 60 days. It should be noted that the Act specifically states that a property cannot be added to the

Register after a demolition application has been submitted. This is to encourage proactive listing and a transparent process.

Properties proposed to be Listed on the Register

All of the following properties proposed to be Listed on the Register are already included on the inventory as properties "of interest", and are being recommended by Cultural Heritage staff within the Vaughan Development Planning Department to be added to the Heritage Register of Property of Cultural Heritage Value as per Section 27 of the Ontario Heritage Act, as they all contribute as follows:

1) 46 Monsheen Drive (Attachment #1)

Design Value or Physical Value - Designed by noted Canadian architect Jerome Markson and nicknamed "the television house", this property is a Canadian regional variant of the 1950s modernist style. The building uses existing topography and landscaping to create a smooth transition between house and environment and utilizes earth-tone materials.

Historical or Associative Value – This property is part of the post-World War II inventory of custom designed homes in the modernist style that were constructed in Vaughan. It is also has associative value due through its association with its designer Jerome Markson.

Contextual Value - The subject property is important in defining, maintaining and supporting the mid-Century modernist Seneca Heights development, envisioned and realized by builder and land developer Jack Grant in the early 1950s, a time of post-war growth for the Woodbridge Community. Furthermore, the house and property is physically and visually linked to its location on the Humber River ravine.

2) 82 Monsheen Drive (Attachment #2)

Design Value or Physical Value - This property is a Canadian regional variant of the 1950s modern style, built in 1958, and is associated with the work of Stanley Bennett Barclay. Barclay was a partner in practice of Eric Arthur in their firm Fleury, Arthur, Barclay and Stern (1949-1965). The architectural design of the house represents a fluid relationship between interior, exterior and interior spaces, and an uncluttered flow of interior spaces, where clarity of structural elements and non-load-bearing partitions is discerned.

Historical or Associative Value – This property is part of the post-World War II inventory of custom designed homes in the modernist style that were constructed in Vaughan.

Contextual Value - The subject property is important in defining, maintaining and supporting the mid-Century modernist Seneca Heights development, envisioned and realized by builder and land developer Jack Grant in the early 1950s, a time of post-war growth for the Woodbridge Community. Furthermore, the house and property is physically and visually linked to its location on the Humber River ravine.

3) <u>2720 King-Vaughan Road</u> (Attachment #3)

Design Value or Physical Value - This property is an excellent example of an 1890s Ontario Farmhouse but with wider proportions than other Vaughan examples. It is constructed of brick with a side-gable roof and 2 over 2 and 1 over 1 hung windows with a central front gable and hipped-roof verandah.

Historical or Associative Value - It is known as the McBride House, due to its longstanding association with the McBride family, an early settler family of Vaughan and King Township. David McBride is listed as the owner in the 1860 Tremaine Map.

Contextual Value - The property also contains several farm buildings from different periods creating a significant context as a rural cultural heritage landscape.

4) 8811 Huntington Road (Attachment #4)

Design Value or Physical Value - The building associated with this property is known as the Henry Burton House and was constructed in 1832 in the Georgian Cottage style. The building is a one and a half storey (likely log construction) building with a one storey rear tail with horizontal wood siding and board and batten siding on a rubble stone foundation. This property was evaluated by staff and received a grade of 74/100. According to the Built Heritage Evaluation, which is based on Ontario Regulation 9/06 (Criteria for Determining Cultural Heritage Value or Interest) but includes additional information, properties ranging from 60-79 are "Significant" while properties 80-100 are deemed as "Very Significant" (Attachment #4).

Historical or Associative Value – Henry Burton was a stone mason and one of the original European settlers in this area Vaughan. Burton came from Hawick, Roxburghshire, Scotland, in 1830.

Contextual Value – The house is a typical farmhouse type property with a series of buildings on a large rural lot setback far from the main road.

5) <u>10980 Jane Street</u> (Attachment #5)

Design Value or Physical Value - The subject property is an archetypical example of the Ontario Farmhouse, also referred to as Ontario Gothic, architectural style. This one and a half storey side gable brick building with a front facing dormer is a highly popular architectural style in farm properties in Vaughan and Ontario. The building is a wood-frame construction with a brick veneer laid out in stretcher bond on a coursed rubble stone foundation. The building contains 2/2 hung windows with detailed frames on both the windows and doors. On the exterior, the windows are detailed with substantial arches. The front porch is an Edwardian style porch, so this was likely a later construction or replacement in the 1920s.

This property was evaluated by Cultural Heritage staff and it received a grade of 76/100. According to the Built Heritage Evaluation, which is based on Ontario Regulation 9/06 (Criteria for Determining Cultural Heritage Value or Interest) but includes additional information, properties ranging from 60-79 are "Significant" while properties 80-100 are deemed as "Very Significant" (Attachment #5).

Historical or Associative Value – The house was constructed circa 1880 in a style that was common in the 1860s and the porch was replaced or added in the 1920s.

The property is associated with Thomas Armstrong who was a labourer from Ireland and likely continued farming practices on the subject property in Vaughan.

Contextual Value – The subject property is located in Teston Village, formerly known as Thamesville, on the west side of Jane Street. The area known as Teston Village occupies the area of Jane and Teston and is comprised of both commercial properties and farmland properties. The east side of this portion of Jane Street contains commercial-type buildings that were built close to the road to create a street presence to cater to pedestrian traffic. 10980 Jane Street is located on the west side of Jane and set farther back into the property as this building

functioned as a farmhouse and provides a contrast to the historical type of development on the east side of Jane Street.

6) <u>10533 Keele Street</u> (Attachment #6)

Design Value or Physical Value - This property is a unique example of a wood-clad board and batten 1890s Ontario Farmhouse. It is a 1 ½ storey side-gable building with 1 over 1 hung windows and a central gable on the front elevation (Attachment #6).

Historical or Associative Value – This house on this property was constructed in the 1890s. According to the 1878 Historical Atlas of the County of York, the south half of Concession 3, Lot 24 was owned by Archibald McQuarrie while the north half was owned by T. Watson. 10533 Keele Street appears to fall within the south half. Archibald McQuarrie, sat on Vaughan Township Council as a Councillor in 1872 and 1873. He was also a Trustee of Hope School S.S. No. 5 and helped with the purchasing of land for the new school. Archibald married Emma Pickering and together they had ten children (Reaman).

Contextual Value – The subject property is located outside the official boundaries of the Maple Heritage Conservation District but, historically, was associated with the Village of Maple.

7) 9151 Huntington Road (Attachment #7)

Design Value or Physical Value - This property is a 2 storey brick and stone foundation Georgian house, constructed circa 1850.

Historical or Associative Value - It is known as the John Fleming House and is associated with the Fleming family who arrived in Vaughan Township in the 1830's and was a significant family within the area.

Contextual Value – the property is associated with the hamlet of Elder's Mills.

Relationship to Term of Council Service Excellence Strategy Map (2014-2018)

This report relates to the Term of Council Service Excellence Strategy Map (2014-2018) by supporting the following initiative:

Support and promote arts, culture, heritage and sports in the community

Regional Implications

N/A

Conclusion

Cultural Heritage staff have evaluated these seven properties to determine that they contain sufficient cultural heritage value or interest to be included on the Register of Property of Cultural Heritage Value. These recommendations fulfil specific policies in Section 6 of the City of Vaughan's Official Plan. Should the Committee concur, the staff recommendation can be adopted.

- 1. Photograph of 46 Monsheen Drive
- 2. Photographs of 82 Monsheen Drive
- 3. Photograph of 2720 King-Vaughan Road


- 4. Photographs of 8811 Huntington Road
- 5. Photographs of 10980 Jane Street
- 6. Photograph of 10533 Keele Street
- 7. Photograph of 9151 Huntington Road
- 8. Context Location Map
- 9. Communication C1 from D. Given, Malone Given Parsons Ltd.

Report prepared by:


Daniel Rende, Cultural Heritage Coordinator, ext. 8112 Katrina Guy, Cultural Heritage Coordinator, ext. 8115 Moira Wilson, Senior Urban Designer, ext. 8353 Rob Bayley, Manager of Urban Design and Cultural Heritage, ext. 8254



46 Monsheen (photo: staff July 21, 2005)



82 Monsheen (photo: staff June 13, 2011)



82 Monsheen (photo: staff November 26, 2011)



82 Monsheen (photo: staff November 26, 2011)



2720 King-Vaughan Road (photo: staff August 29, 2005)




8811 Huntington Road (photos: staff April 30, 2015)



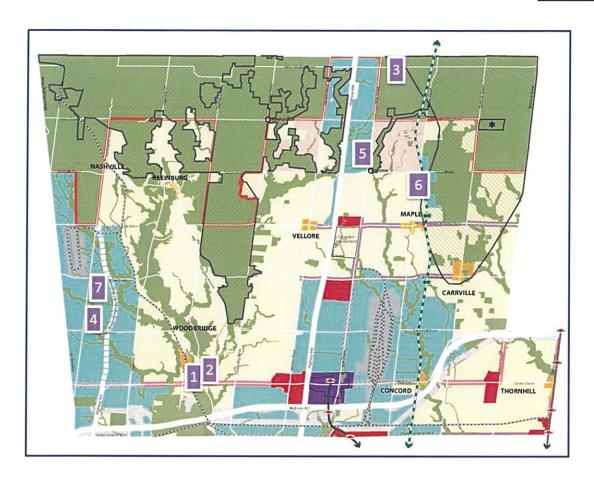




10533 Keele Street (photo: Google 2015)




9151 Huntington Road (Staff Photo: circa 2006)



Location Map

- 1. 46 Monsheen Drive
- 2. 82 Monsheen Drive
- 2720 King-Vaughan Road 8811 Huntington Road 10980 Jane Street 3.
- 4.
- 5.
- 10533 Keele Street 6.
- 7. 9151 Huntington Road







140 Renfrew Drive, Suite 201 Markham, Ontario L3R 6B3 Tel: 905-513-0170 Fax: 905-513-0177 www.map.ca

MGP File:

16-2488

Heritage Vaughan Committee City of Vaughan 2141 Major Mackenzie Drive Vaughan, ON L6A 1T1

June 15, 2016

VIA EMAIL: <u>clerks@vaughan.ca</u>

Dear Members of the Heritage Vaughan Committee:

RE: Item — Proposed Addition to the Register of Property of Cultural Heritage Value Robintide Farms Limited – 2720 King-Vaughan Road

We are the land use planners to Robintide Farms Limited, owners of 48 acres of land located at the northeast corner of King-Vaughan Road and Jane Street, municipally known as 2720 King-Vaughan Road (the "Subject Property").

We are writing in response to Item 4 – Proposed Addition to the Register of Property of Cultural Heritage Value, which recommends including the subject property within the Register of Property of Cultural Heritage Value. Robintide Farms Limited was given late notification of the meeting through a letter dated June 9th, 2016, received today. We have not had sufficient opportunity to review the report and currently do not understand the basis for inclusion of the subject property.

Therefore, we are requesting that the Heritage Vaughan Committee defer decision on adding the subject property to the Register until we have had discussions with staff and our heritage experts to understand the implication of this recommendation.

We respectfully request that this letter be added as correspondence on Item 4 and be circulated to Members of Committee in advance of the meeting. Should you have any questions or require additional information, please contact me at 905.513.0170.

Yours very truly,

MALONE GIVEN PARSONS LTD.

Don Given, MCIP, RPP

President

dgiven@mgp.ca

cc:

Daniel Rende, City of Vaughan