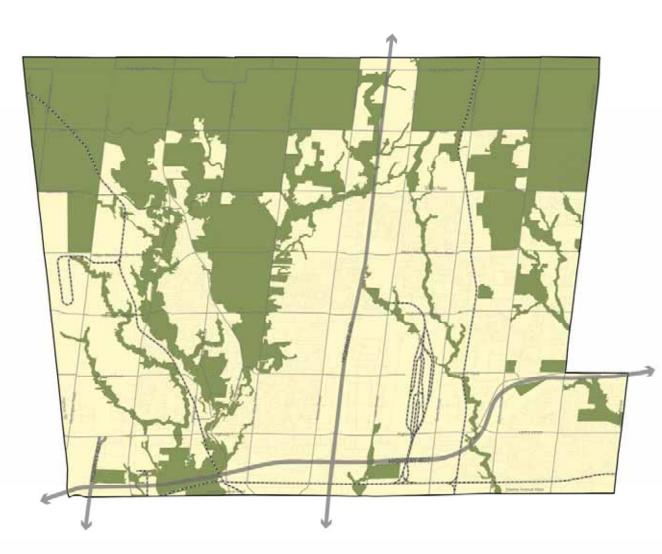
# Proposed Urban Structure to 2031

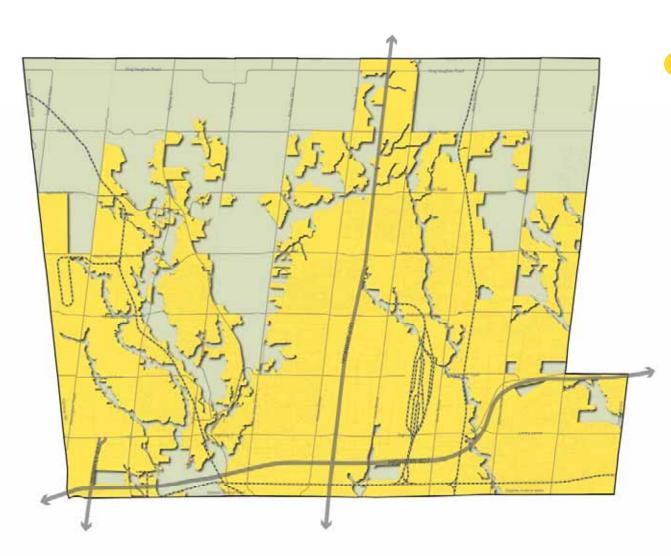


## **Proposed Urban Structure to 2031**



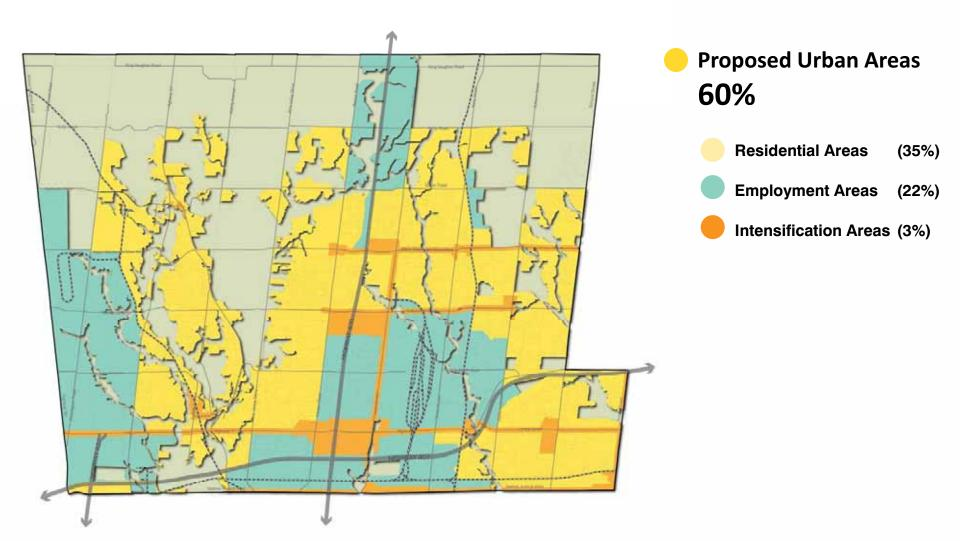
Proposed Countryside And Natural Areas 40%

## **Proposed Urban Areas**

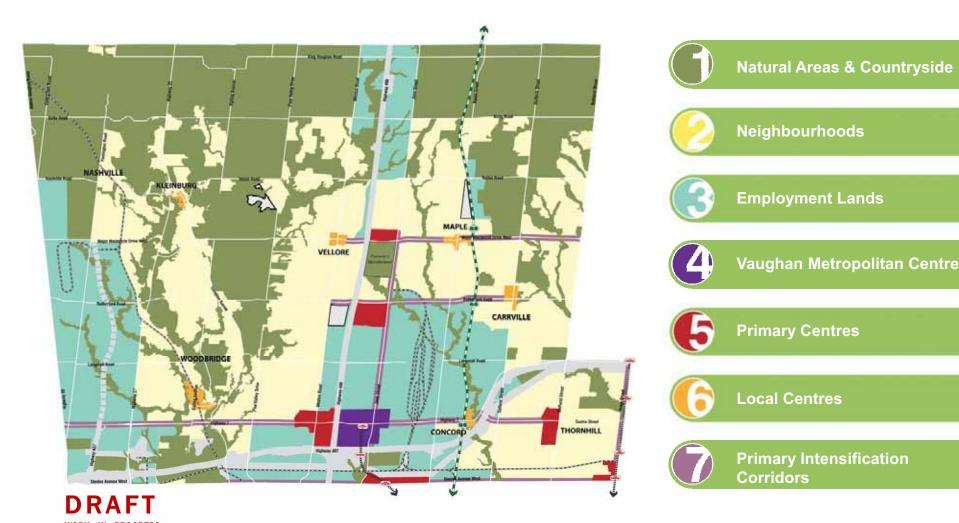


Proposed Urban Areas 60%

#### **Proposed Urban Areas**



## **Proposed Urban Structure**



WORK IN PROGRESS FOR ILLUSTRATVE PURPOSES ONLY





DRAFT WORK IN PROGRESS FOR ILLUSTRATVE PURPOSES ONLY







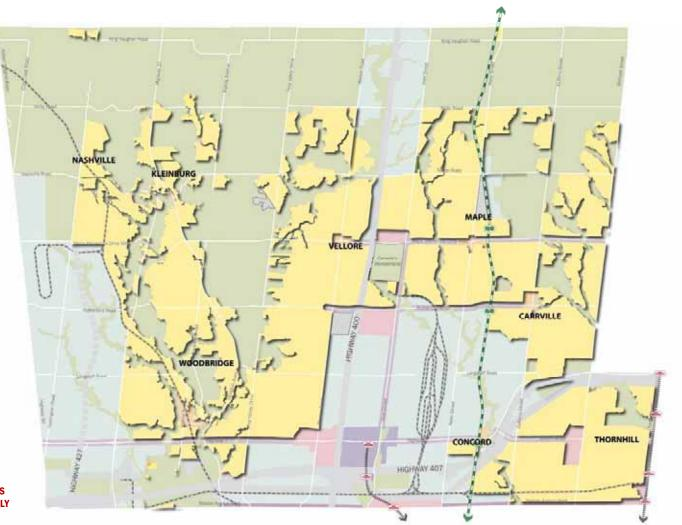
# Natural Areas & Countryside











DRAFT WORK IN PROGRESS FOR ILLUSTRATION ONLY

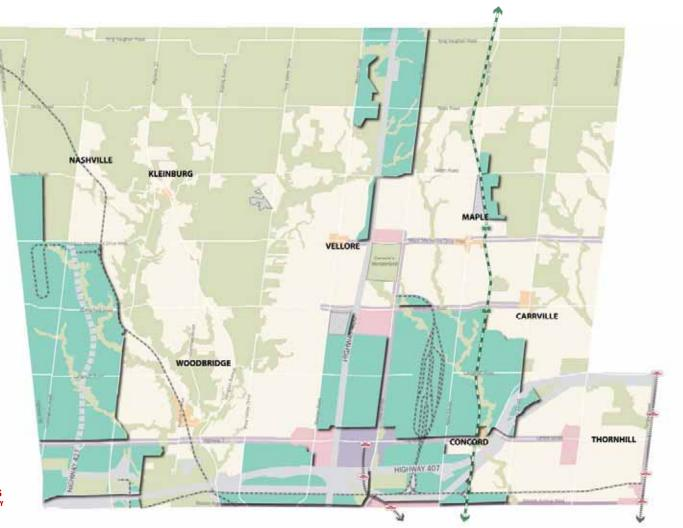












DRAFT WORK IN PROGRESS FOR ILLUSTRATVE PURPOSES ONLY







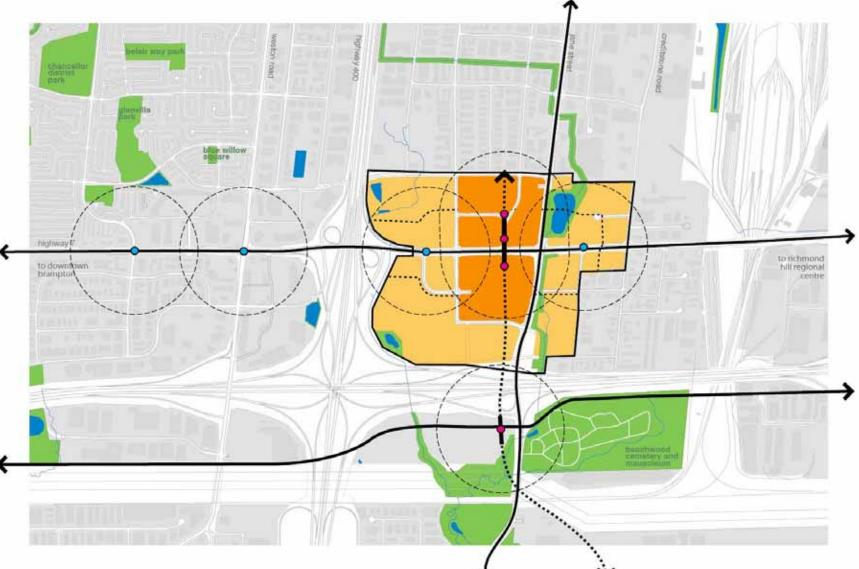


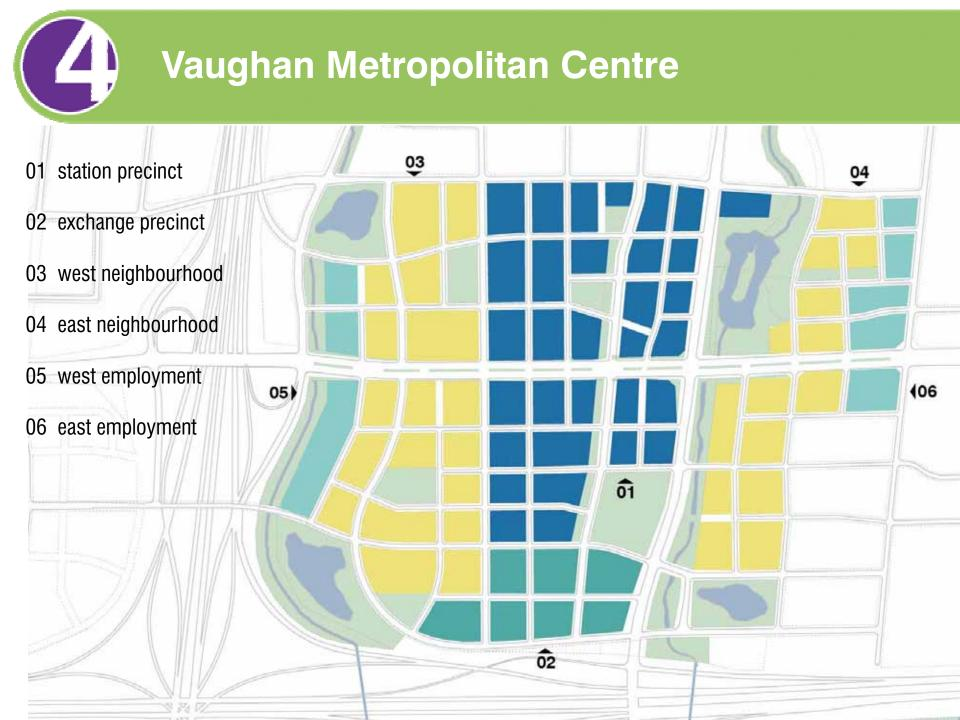




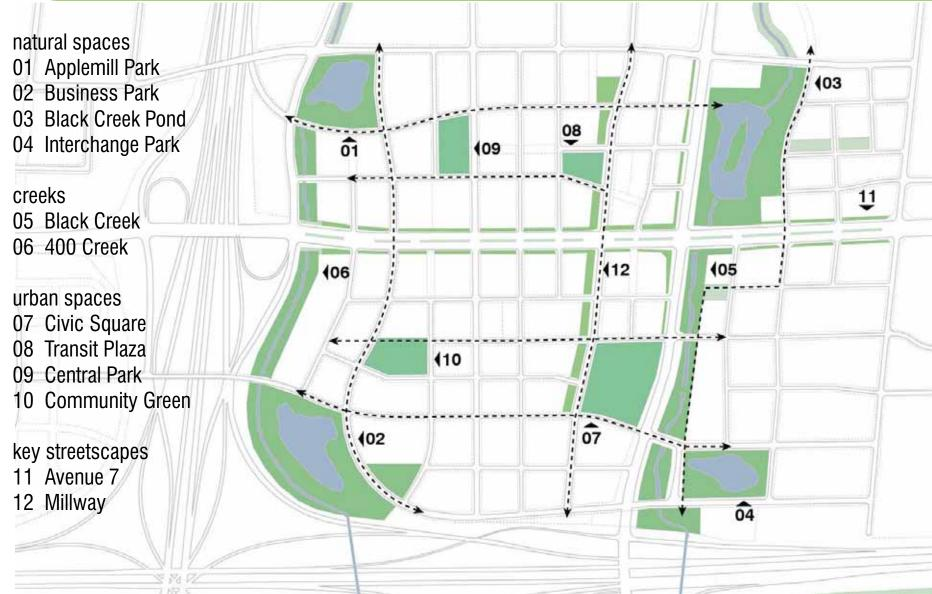




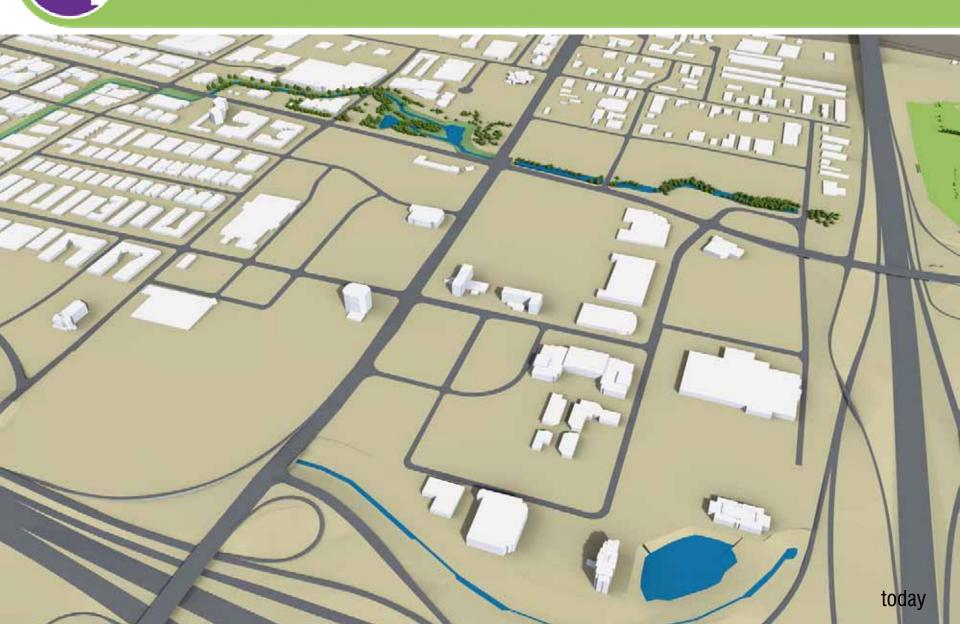




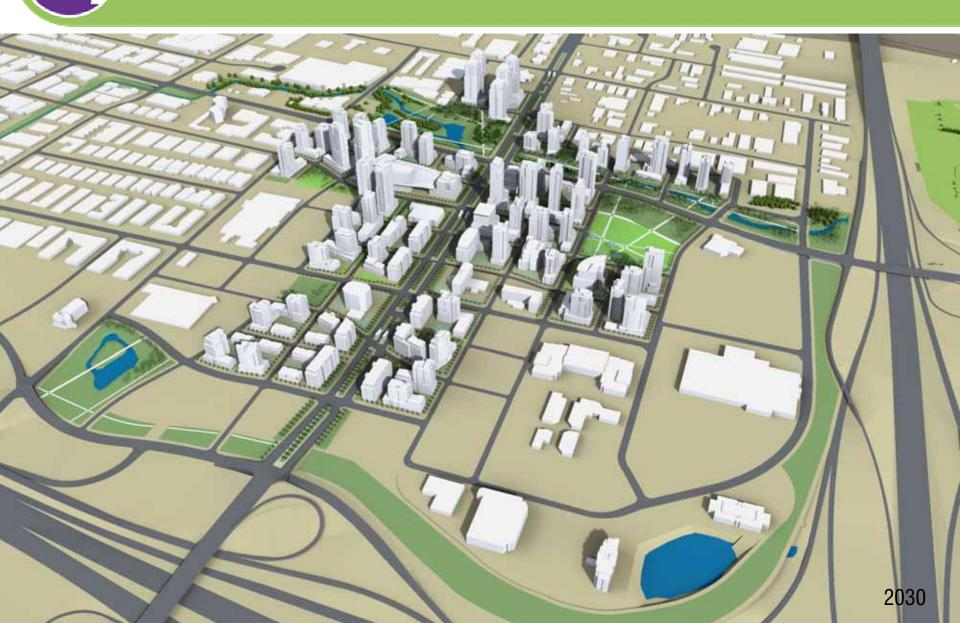




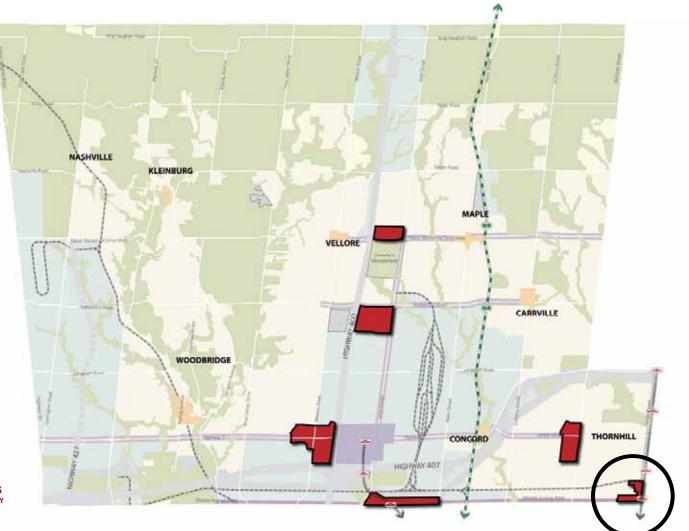
4



4





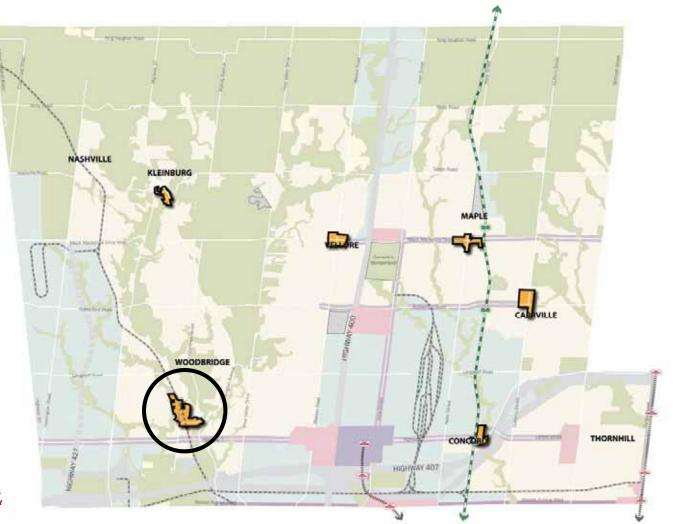


DRAFT WORK IN PROGRESS FOR ILLUSTRATIVE PURPOSES ONLY







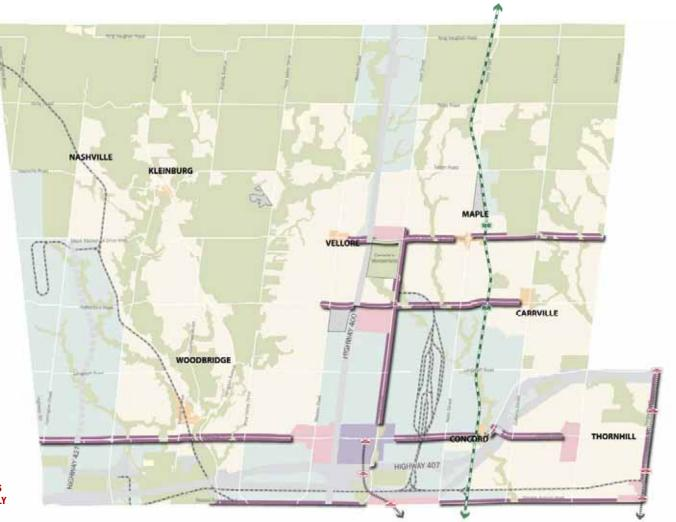


DRAFT WORK IN PROGRESS FOR ILLUSTRATIVE PURPOSES ONLY









**DRAFT** WORK IN PROGRESS FOR ILLUSTRATION ONLY








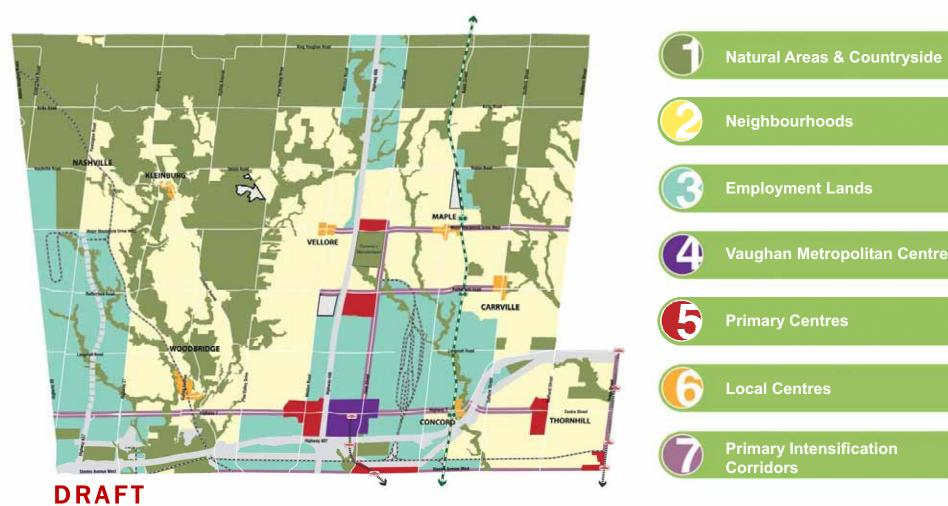






Components of the New Official Plan

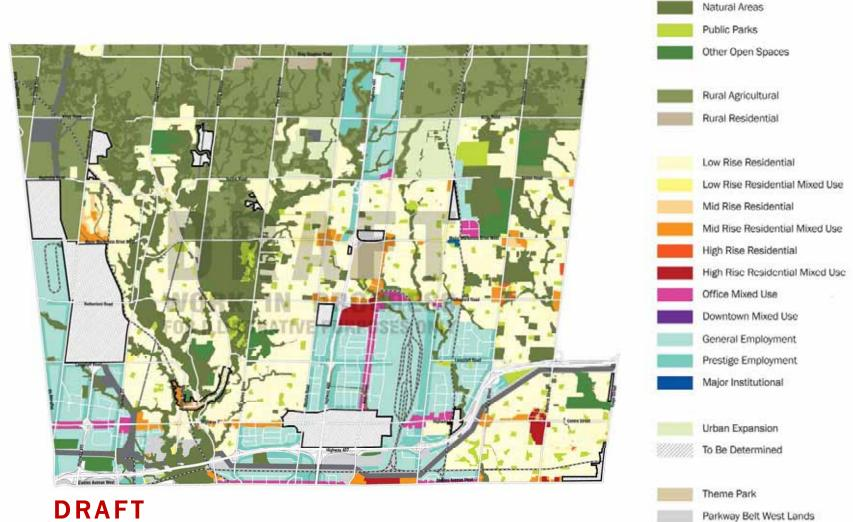
### **The Urban Structure Guides Land Use**



WORK IN PROGRESS

Components of the New Official Plan

#### **The Urban Structure Guides Land Use**



Utilities

WORK IN PROGRESS