
What are the key elements of the New Official Plan?



Vaughan's New
Official Plan
Conforms with
Provincial &
Regional policies

A new Provincial and Regional Planning Framework is in place

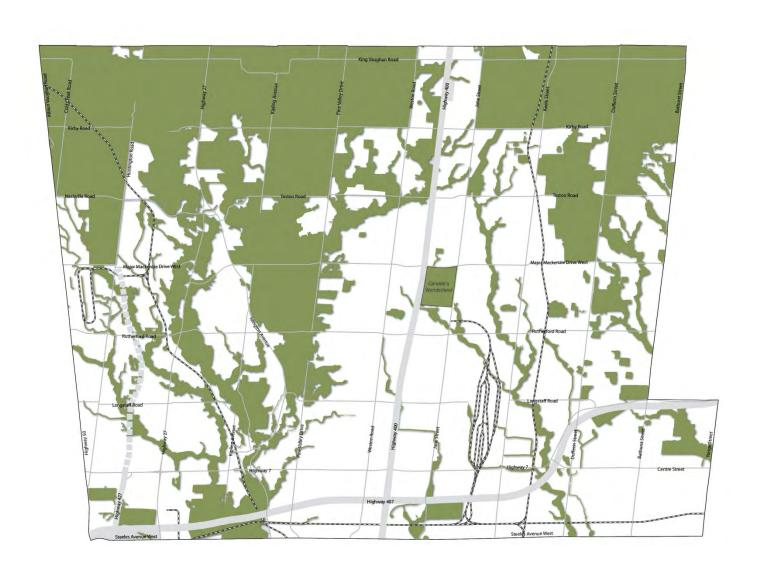


PLANNING FRAMEWORK:

- Apply Provincial/Regional growth forecasts
- Protect Greenbelt and other Countryside/Natural Features
- Set intensification targets
- •Identify any employment land use conversions
- Minimize urban boundary expansions

Vaughan's New
Official Plan
Protects & enhances
the places that make
Vaughan great


40% of Vaughan is protected as <u>Natural Areas</u> and <u>Countryside</u>



40% of Vaughan is protected as <u>Natural Areas</u> and <u>Countryside</u>







36% of Vaughan is maintained as **Community Areas**



36% of Vaughan is maintained as **Community Areas**







20% of Vaughan is designated as **Employment Areas** to support economic and job growth



20% of Vaughan is designated as **Employment Areas** to support economic and job growth







Vaughan's New
Official Plan
Provides a balanced
and responsible
approach to achieve
sustainable growth

The urban boundary will expand by only 3%



This is the smallest urban expansion in Vaughan's history

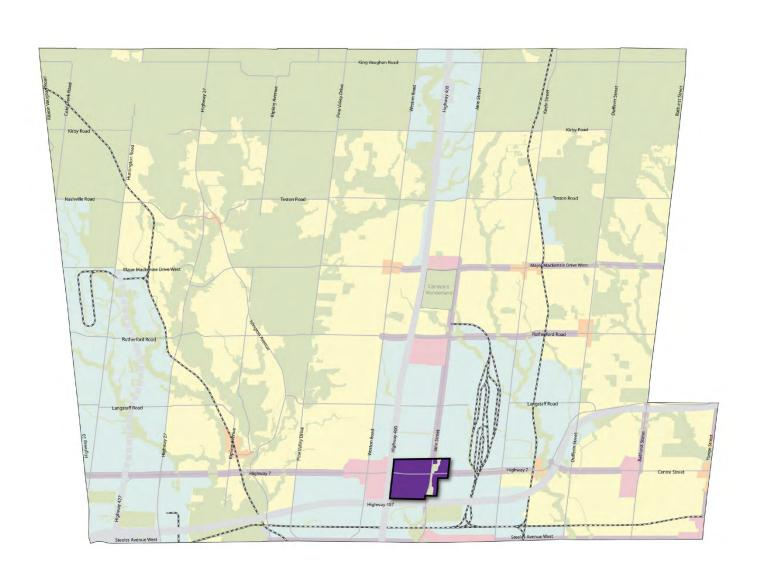


45% of new development will be through Intensification




Vaughan's New
Official Plan
Will achieve
intensification targets
through different
scales of mixed-use
development

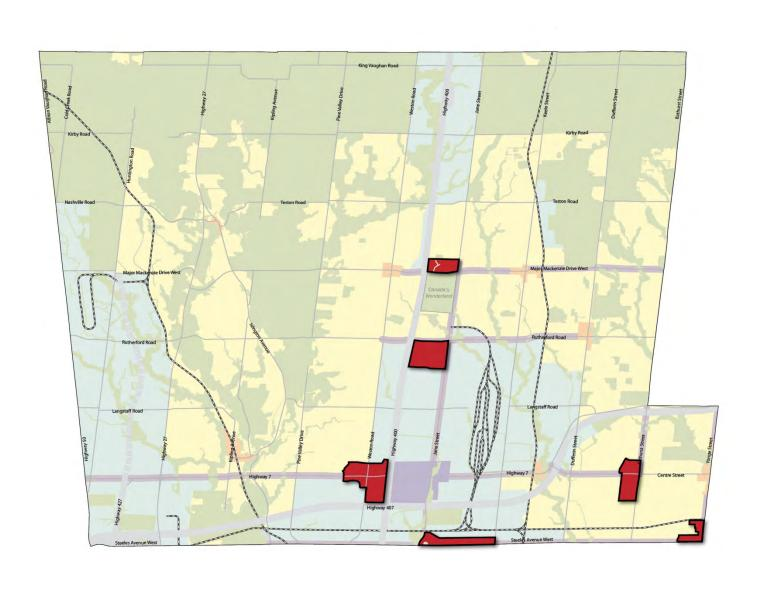
The Vaughan Metropolitan Centre will be the City's downtown



The <u>Vaughan Metropolitan Centre</u> will have the tallest buildings in the City



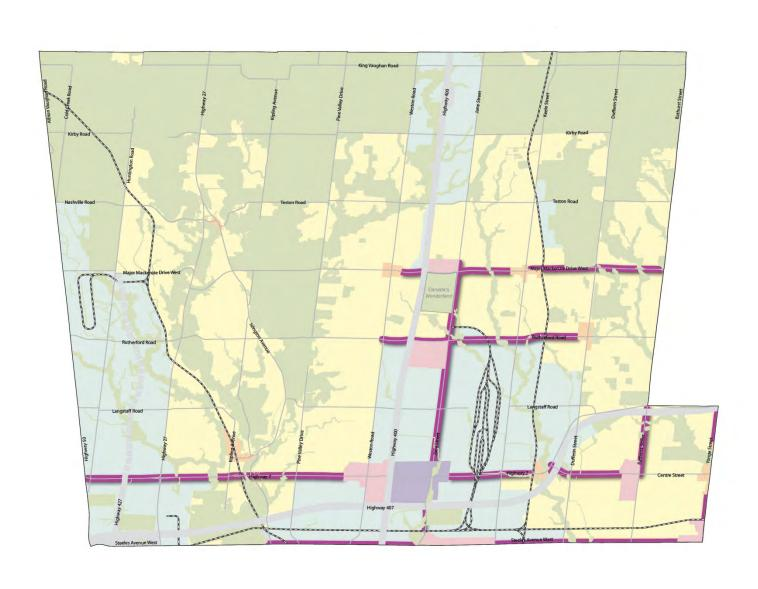
Primary Centres will accommodate a range of uses



Steeles West is an example of a Primary Centre



Primary Intensification Corridors will link Centres




Highway 7 is a Primary Intensification Corridor



Local Centres will act as the focus for Communities



The Historic Woodbridge Village is a Local Centre



Vaughan's New
Official Plan
Shifts transportation
policy emphasis to
transit, cycling and
walking

Vaughan's New Official Plan shifts transportation policy emphasis to transit, cycling and walking





POLICY HIGHLIGHTS:

- •Transit modal split target for 2031: 30% Citywide and 50% in Intensification Areas
- •50% of residents will be within 200m of transit, 90% of residents will be within 500m of transit
- •Land-use policies are linked to transit service



Vaughan's New
Official Plan
Will ensure it remains
one of Canada's
strongest cities for
job growth & economic
development

Job Growth & Economic Development



POLICY HIGHLIGHTS:

- •1,200 ha of vacant employment lands available for development
- •Major Office and Retail uses are directed to Intensification Areas
- •Attract green industries





Vaughan's New
Official Plan
Positions it as a leader
in environmental
protection and
sustainability

Environmental Protection and Sustainability



POLICY HIGHLIGHTS:

- •Natural Heritage Network protects a system including core features
- •Policies to support water and energy conservation, and to encourage sustainable buildings
- •Policies to protect agricultural production and support urban agriculture



Vaughan's New
Official Plan
Emphasizes
design excellence

Design Excellence



POLICY HIGHLIGHTS:

- •Emphasis on placemaking
- •Design policies to guide pubic realm improvements
- •Introduction of a Design Review Process
- Promotion of Public Art





Vaughan's New
Official Plan
Ensures the continued
vitality of Vaughan's
retail sector

Retail Sector





POLICY HIGHLIGHTS:

- •Policies to leverage retail to promote mixed-use development
- •Major retail defined as over 10,000 square metres, prohibited in employment areas
- •Restrictions and guidelines for drive-throughs



Vaughan's New
Official Plan
Responds to
community &
social service needs

Community and Social Service Needs



POLICY HIGHLIGHTS:

- Provide a wide variety of housing types
- •Universal Design policies
- •Community and Social Services facilities directed to Intensification Areas and those served by transit
- •Promote hospital and health care campus

