What are the key elements of the New Official Plan?



Vaughan's New
Official Plan
Conforms with
Provincial &
Regional policies

A new Provincial and Regional Planning Framework is in place



PLANNING FRAMEWORK:

- Apply Provincial/Regional growth forecasts
- Protect Greenbelt and other Countryside/Natural Features
- Set intensification targets
- •Identify any employment land use conversions
- Minimize urban boundary expansions

Vaughan's New
Official Plan
Protects & enhances
the places that make
Vaughan great

40% of Vaughan is protected as <u>Natural Areas</u> and <u>Countryside</u>



40% of Vaughan is protected as <u>Natural Areas</u> and Countryside







36% of Vaughan is maintained as **Community Areas**



36% of Vaughan is maintained as **Community Areas**








20% of Vaughan is designated as **Employment Areas** to support economic and job growth



20% of Vaughan is designated as **Employment Areas** to support economic and job growth







Vaughan's New
Official Plan
Provides a balanced
and responsible
approach to achieve
sustainable growth

The urban boundary will expand by only 3%



This is the smallest urban expansion in Vaughan's history

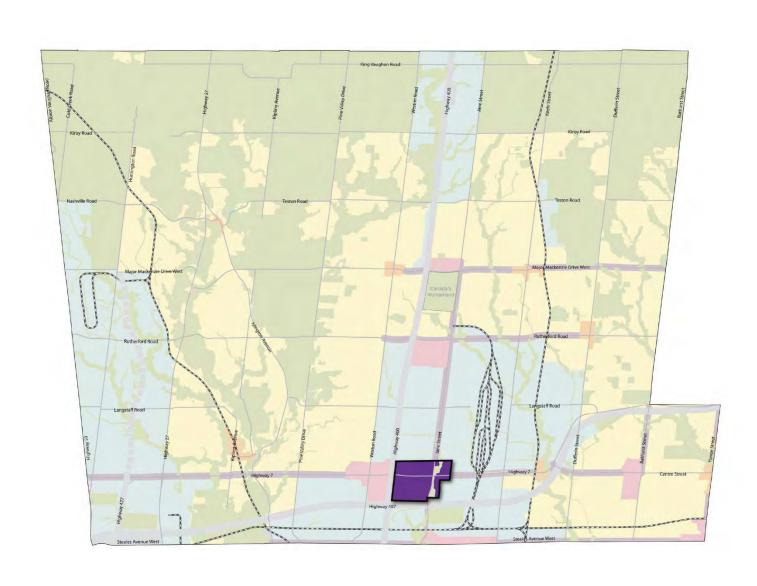


45% of new development will be through Intensification

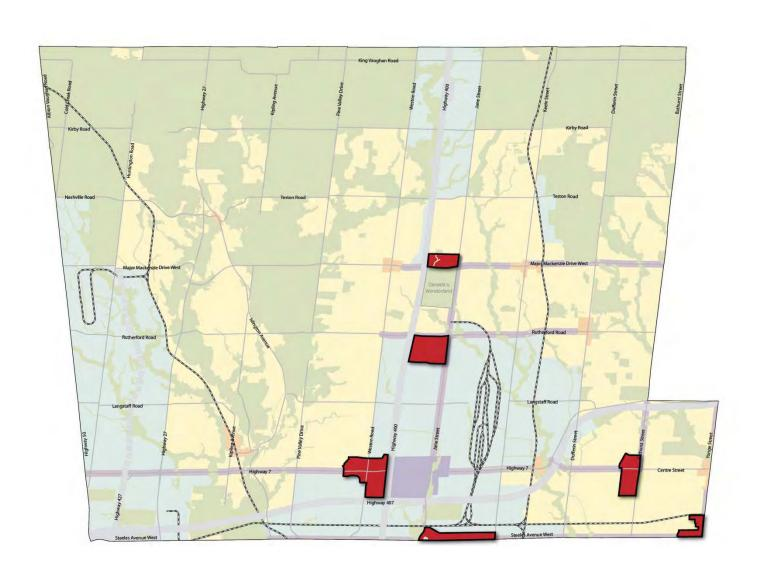


Vaughan's New
Official Plan
Will achieve
intensification targets
through different
scales of mixed-use
development

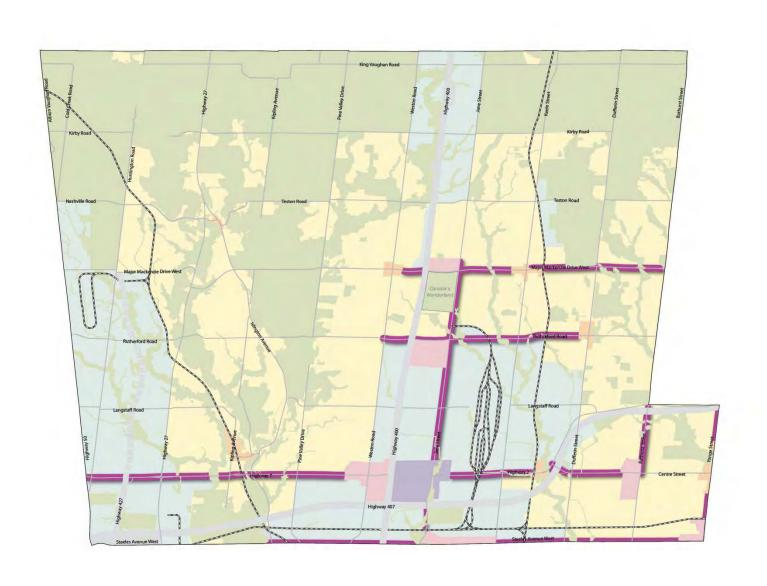
The Vaughan Metropolitan Centre will be the City's downtown



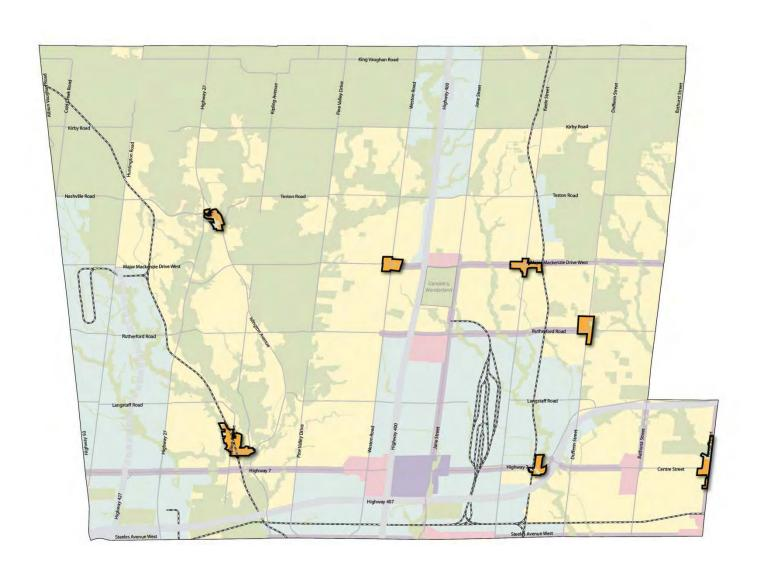
Primary Centres will accommodate a range of uses



Primary Intensification Corridors will link Centres



Local Centres will act as the focus for Communities



Vaughan's New
Official Plan
Shifts transportation
policy emphasis to
transit, cycling and
walking

Vaughan's New Official Plan shifts transportation policy emphasis to transit, cycling and walking





POLICY HIGHLIGHTS:

- •Transit modal split target for 2031: 30% Citywide and 50% in Intensification Areas
- •50% of residents will be within 200m of transit, 90% of residents will be within 500m of transit
- •Land-use policies are linked to transit service



Vaughan's New
Official Plan
Will ensure it remains
one of Canada's
strongest cities for
job growth & economic
development

Job Growth & Economic Development



POLICY HIGHLIGHTS:

- •1,200 ha of vacant employment lands available for development
- •Major Office and Retail uses are directed to Intensification Areas
- Attract green industries





Vaughan's New
Official Plan
Positions it as a leader
in environmental
protection and
sustainability

Environmental Protection and Sustainability



POLICY HIGHLIGHTS:

- •Natural Heritage Network protects a system including core features
- •Policies to support water and energy conservation, and to encourage sustainable buildings
- •Policies to protect agricultural production and support urban agriculture



Vaughan's New
Official Plan
Emphasizes
design excellence

Design Excellence



POLICY HIGHLIGHTS:

- •Emphasis on placemaking
- •Design policies to guide pubic realm improvements
- •Introduction of a Design Review Process
- Promotion of Public Art





Vaughan's New
Official Plan
Ensures the continued
vitality of Vaughan's
retail sector

Retail Sector





POLICY HIGHLIGHTS:

- •Policies to leverage retail to promote mixed-use development
- •Major retail defined as over 10,000 square metres, prohibited in employment areas
- •Restrictions and guidelines for drive-throughs



Vaughan's New
Official Plan
Responds to
community &
social service needs

Community and Social Service Needs



POLICY HIGHLIGHTS:

- Provide a wide variety of housing types
- •Universal Design policies
- •Community and Social Services facilities directed to Intensification Areas and those served by transit
- •Promote hospital and health care campus

