

paradigm

# **Project Purpose**



- ► As part of the MoveSmart Mobility Management Strategy, the City of Vaughan is furthering its commitment to road safety by conducting six In-Service Road Safety and Corridor Operational Reviews (Corridor Reviews: 3 rural and 3 urban corridors).
- ► The Corridor Reviews will examine the current and future transportation planning and mobility infrastructure needs for six corridors across Vaughan.
- By assessing traffic operations in these areas, the City can identify additional road safety opportunities for pedestrians, cyclists, and transit and vehicular road users to better serve all modes of transportation.
- ► These reviews will enable City staff to make recommendations on short- and long-term implementation plans to address any areas of improvement identified in these areas.

#### What is a Corridor?

A corridor refers to a linear road and its associated land uses.

This can include a main roadway and any sidewalks, bike lanes, greenspace and/or bus stops located along that roadway.





### **Project Components**



- Identify existing and future transportation needs, including when traffic control measures changes are required (including pedestrian facilities, cycling crossings, stop signs, traffic signals etc.)
- Address the existing and future multi-modal transportation needs for the corridor, which should balance the demand and needs of all modes of transportation
- Address area resident interests concerning traffic operations, traffic safety, operating speeds, pedestrian and cycling safety
- Identify opportunities for transportation improvements to address identified areas and interests







#### Stage 1 (Fall 2022 - Winter 2023)

- Resident & stakeholder engagement
- Background research
- Assess existing conditions

Stage 2 (Spring 2023)

- Resident & stakeholder engagement
- Analysis of alternatives
- Develop short-term and long-term goals
- Develop recommendations for improvements

Stage 3 (Fall 2023)

- Resident & stakeholder engagement
- Conceptual design
- Reporting
- Report study findings to Council







**Project Start**September 2022

Background Research and Existing Conditions

October – December 2022

Resident and
Stakeholder
Engagement Session #1
January 2023

Stage 1







Identification of Alternatives
February – March 2023

Resident and Stakeholder Engagement Session #2
Early Spring 2023

Development of Recommendations
Early Spring 2023

Conceptual Design
Spring 2023

Stage 2







We Are Here

Resident and Stakeholder On-Line Review Project Completion
Q2 2024

Stage 3





# **Work Completed**



#### To date, we have completed the following:

- Background Research and Existing Conditions
  - Field Observations
  - Traffic Data Collection
  - Intersection Analysis
  - Corridor Assessments
  - Collision Review
- Stakeholder/Agency/Councilor Engagement Round 1 January 2023
- Identification of Issues and Alternatives
- Stakeholder/Agency/Councilor Engagement Round 2 April 2023
- Development of Conceptual Designs

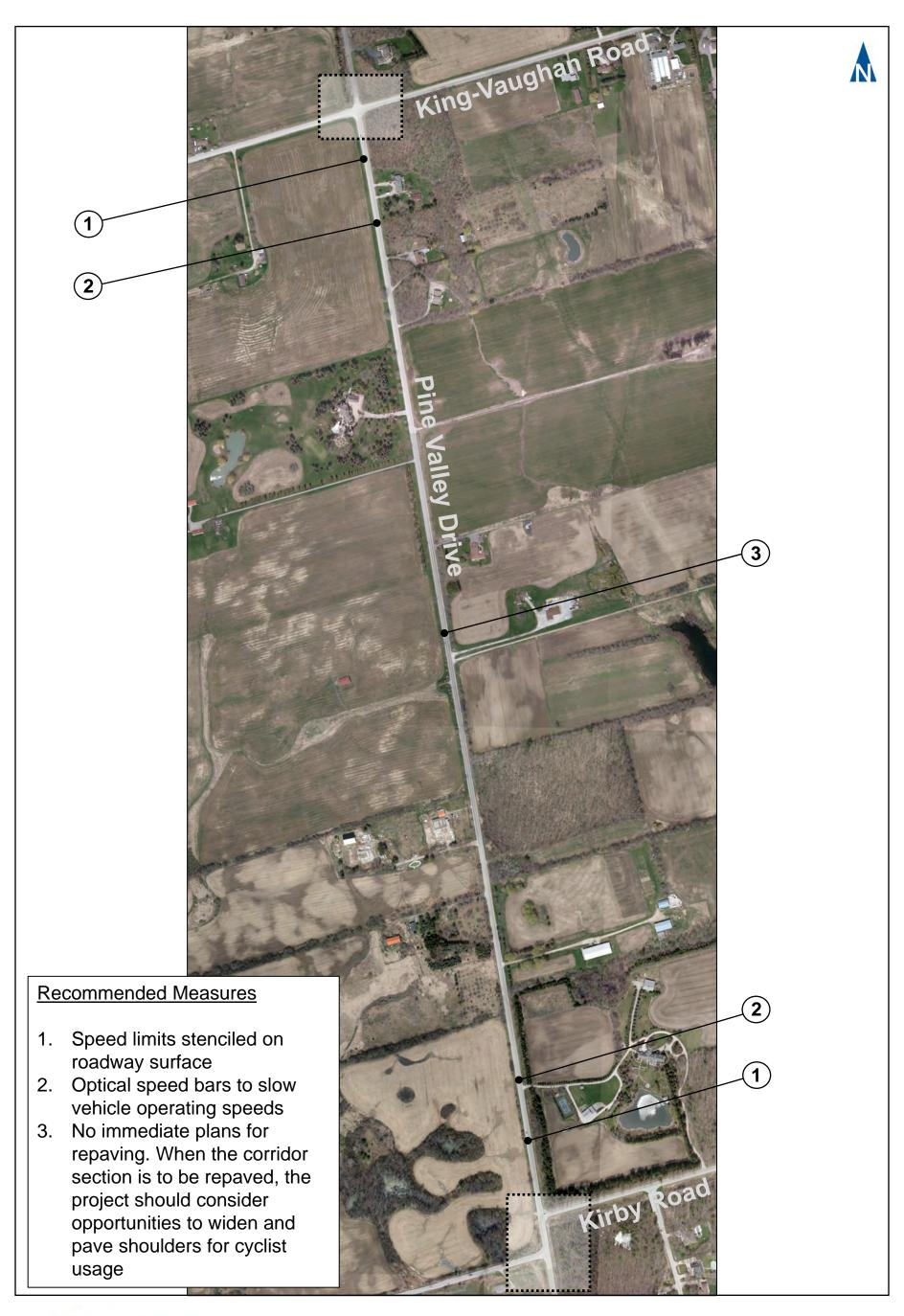




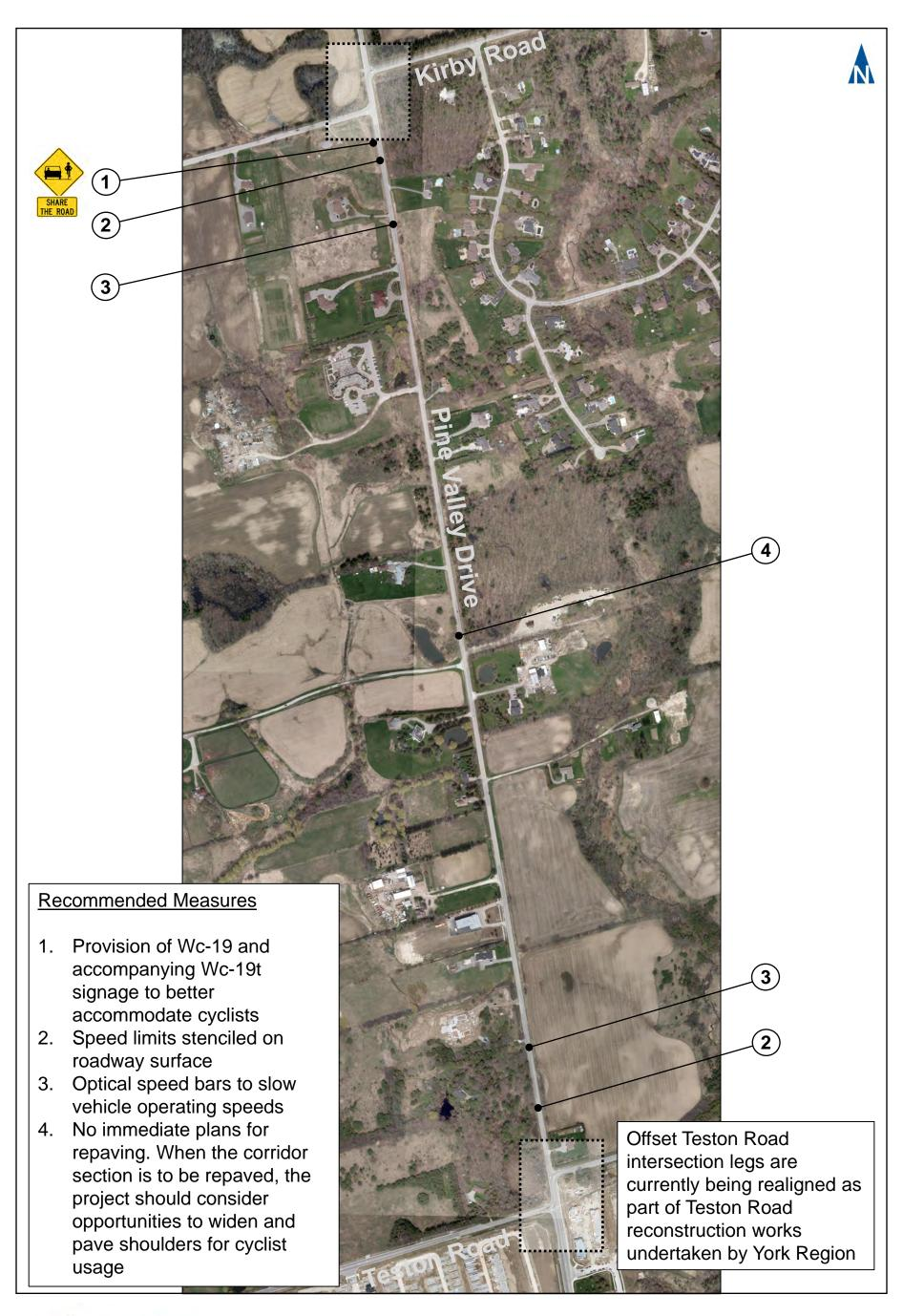
# Pine Valley Drive between Teston Road and King-Vaughan Road



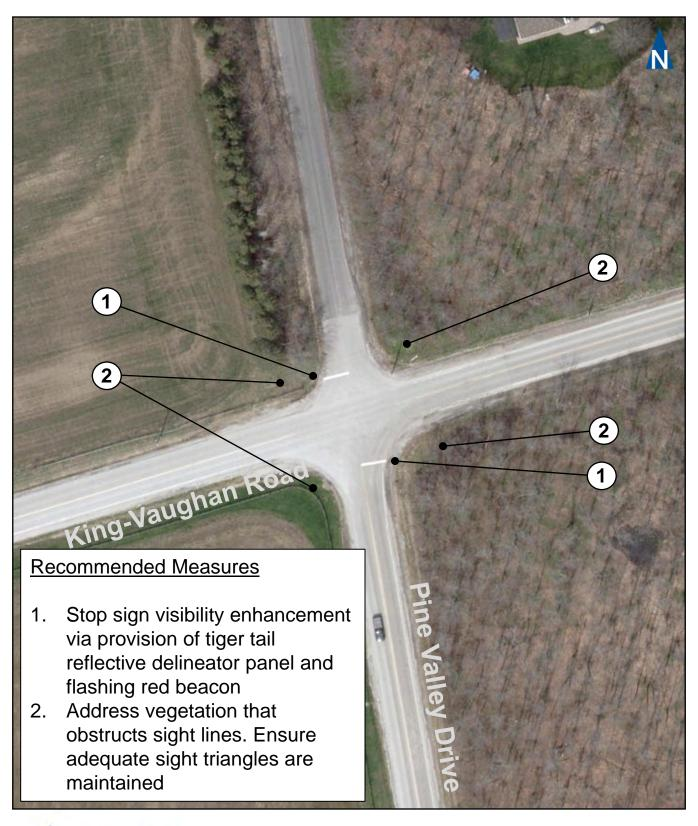















Pine Valley Drive and King-Vaughan Road





Pine Valley Drive and Kirby Road

#### **Other Treatments**



- When pavement resurfacing is planned, consider opportunities to widen and pave shoulders for rural / non-urbanized cross-section for cyclists and pedestrians
- Speed limit signage with radar-actuated LEDs around the sign boarder
- Passive Traffic Calming Measures
  - Education, awareness, and enforcement
  - Radar Speed Boards: To educate and raise awareness of motorist travel speed to improve road safety
  - Promotion of the Road Watch Program. A community driven program that provides citizens with a means to report dangerous of unlawful driver behaviour such as speeding
  - #SlowDownVaughan. A social media campaign to encourage motorists to obey posted speed limits



paradian

### **Next Steps**



- Finalize conceptual drawings (Date To Be Determined)
- Complete reports for each rural corridor
- Project Completion Spring 2024
- Implementation
  - Signage and Pavement Marking Treatments (<18 months)</li>





# Thank You!

#### **Project Website Link**

https://www.vaughan.ca/about-city-vaughan/projects-andinitiatives/transportation-projects/movesmart-mobility-managementstrategy/corridor-reviews

Sari Liem, Project Manager sari.liem@vaughan.ca

Lee Low, Project Lead lee.low@vaughan.ca

City of Vaughan I Transportation and Fleet Management Services



