

# Secondary Plan

Draft 1 for Discussion

August 10 2023







## City of Vaughan WESTON 7 Secondary Plan - Draft 1 for Discussion

## **Table of Contents**

PAR	TA: Th	e Preamble	1	
1.0	CONTEX	⟨Т	1	
2.0	PURPOS	SE	1	
3.0		ON		
4.0		CONTEXT		
5.0	PLANNING APPROACH			
6.0	APPLICA	ATION	5	
D 4 D	T D. Th	a Occasional Plans	-	
		e Secondary Plan + PRINCIPLES		
1.0		+ PRINCIPLES		
1.1		es		
1.2	•	H MANAGEMENT		
<b>2.0</b> 2.1		WESTON 7 in Vaughan's Urban Structure		
2.1		ion and Employment Allocations		
2.3	•			
3.0	_	NG A SUCCESSFUL COMMUNITY		
<b>3.</b> 1		ng Housing Options		
3.2		ing a Strong Economy		
3.3		ing a Healthy Community		
3.4		g High Quality Urban Design		
3.5	•	ing Environmental Sustainability + Adapting to Climate Change		
4.0		SE + BUILT FORM POLICIES		
• 4.1		se Specific Policies		
•	4.1.1	Land Uses Permitted in All Land Use Designations		
	4.1.2	Land Uses Prohibited in All Land Use Designations		
	4.1.3	Sensitive Land Uses		
	4.1.4	Additional Needs Housing	16	
	4.1.5	Live-Work Units	16	
	4.1.6	Home-Based Businesses	17	
	4.1.7	Short-Term Accommodations	17	
	4.1.8	Day Care Facilities	17	
	4.1.9	Institutional Uses	18	
	4.1.10	Entertainment Uses	18	
	4.1.11	Places of Worship	18	
	4.1.12	Public Service Facilities	18	
4.2	Built Fo	rm Specific Policies	19	
	4.2.1	High Quality Development	19	
	4.2.2	Low-Rise Buildings	21	
	4.2.3	Mid-Rise Buildings		
	4.2.4	High-Rise Buildings		
5.0		SE DESIGNATIONS		
5.1		v-Rise Residential Designation		
5.2		ed-Use I Designation		
5.3		ed-Use II Designation		
6.0		DESTRIAN REALM NETWORK		
6.1	•	g The Pedestrian Realm Network		
6.2		Park Spaces		
	6.2.1	Intent		
<b>.</b> -	6.2.2	Policies for Urban Park Spaces		
6.3		ting Links and Courtyards		
	6.3.1	Intent  Policies for Connecting Links and Courtvards	_	
	6.3.2	FUNCIES FOR CONTRECUNE LINKS AND COULTVALUS		

## WESTON 7 Secondary Plan - Draft 1 for Discussion

6.4	Streetscapes				
6.4.1	Intent				
6.4.2	Policies for All Streetscapes				
7.0	TRANSP	PORTATION, SERVICE INFRASTRUCTURE + UTILITIES	34		
7.1	A Multi-Modal Transportation System				
	7.1.1	Intent	34		
	7.1.2	The Active Transportation Network	35		
	7.1.3	The Road Network	35		
	7.1.4	Colossus Drive Corridor Protection Area	36		
	7.1.5	Public Transit	36		
	7.1.6	Parking, Access and Service Facilities	37		
	7.1.7	Transportation Demand Management	38		
	7.1.8	Implementation of the Transportation System	38		
7.2	Service Infrastructure + Utilities				
	7.2.1	General Policies	39		
	7.2.2	Municipal Water and Wastewater Servicing Infrastructure	39		
	7.2.3	Stormwater Management Infrastructure	39		
	7.2.4	Utilities and Telecommunications Facilities	40		
8.0	IMPLEM	IENTATION + INTERPRETATION	40		
8.1	Implementation				
	8.1.1	Upper Tier Legislation/Plans	40		
	8.1.2	Infrastructure	40		
	8.1.3	This Plan	40		
	8.1.4	Development Applications	42		
	8.1.5	Implementing Zoning By-laws	44		
	8.1.6	Site Plan Approval	44		
	8.1.7	The Committee of Adjustment	45		
	8.1.8	The Subdivision of Land	45		
	8.1.9	Existing Uses	45		
	8.1.10	Other Planning Tools	45		
	8.1.11	Conveyance/Acquisition of Lands	48		
	8.1.12	Municipal Finance	48		
8.2	Interpretation				
	8.2.1	Land Use Boundaries and Roads	49		
	8.2.2	Numeric Standards	49		
	8.2.3	Subsequent Legislation/Companion Documents	49		
	8.2.4	Technical Revisions	49		

## Schedules

Schedule 1 – Land Use Designations

Schedule 2 – Building Height

Schedule 3 – Pedestrian Realm Network

Schedule 4 – Transportation System

## **PART A: The Preamble**

## 1.0 CONTEXT

The WESTON 7 Secondary Plan (this Plan) is designed to provide a planning framework that will guide the future development of the Weston Road and Regional Road 7 Area (WESTON 7) which is a strategic location and a Primary Centre in the City's Urban Structure. This Plan, through a focus on mixed-use development, supports the continued evolution of the area as a Primary Centre which is transit-supportive, vibrant, inclusive, healthy, sustainable and diverse.

It is the intent of this Plan to provide for a range and mix of housing types and tenures, and will have Low-Rise, Mid-Rise and High-Rise Buildings, with an intensity of development that is supportive of public transit, as well as providing for non-residential uses including retail and service commercial uses, restaurants, offices and public service facilities to serve the community. It will be developed based on a fine-grained street grid that incorporates sidewalks and bicycle facilities, and an urban built form that creates active and attractive streets for all seasons. This Plan will ensure high quality development that is compatible with surrounding land uses and transit supportive.

#### 2.0 PURPOSE

The purpose of this Plan is to establish a comprehensive land use planning, urban design and transportation and infrastructure policy framework to guide new development in WESTON 7. It is recognized that development within WESTON 7 will happen incrementally over the long-term - likely well beyond the planning horizon of this Plan. New development will take many forms and will respond to the adjacent built form context, market forces, financial feasibility and political directions over many years.

It is therefore the purpose of this Plan is to provide a clear policy framework that is about making strategic choices and shaping the future evolution of WESTON 7. This Plan:

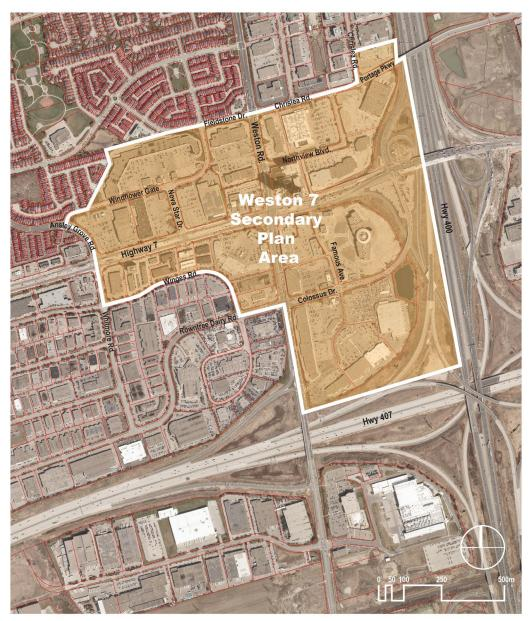
- a) Sets out the vision for where and how WESTON 7 is expected to grow to the year 2051. Principles and policies move the City towards achieving its vision for the future of this Primary Growth Centre;
- b) Is about getting the fundamentals right. Building a successful mixed-use urban community means making sustainable choices about how growth will be accommodated; and
- c) Provides a strategy for phasing and the assignment of municipal service infrastructure and transportation system capacity over time.

## 3.0 LOCATION

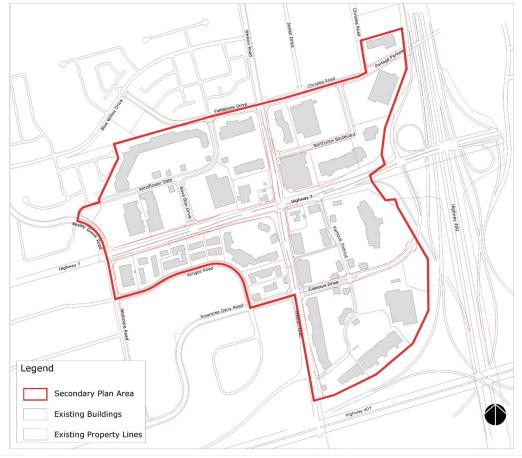
WESTON 7 is located in the City of Vaughan, as identified on Map 1. Generally, WESTON 7 is:

- a) Bounded on its eastern boundary by Highway 400, which separates WESTON 7 from the Vaughan Metropolitan Centre (VMC);
- b) The southern boundary is defined primarily by Highway 407;
- c) To the north, WESTON 7 is bounded by Fieldstone Drive and Portage Parkway. Abutting WESTON 7 to the northwest are established low-rise residential neighbourhoods, and to the northeast are commercial and employment uses; and
- d) Ansley Grove Road and Whitmore Road form the western boundary of WESTON 7 and are adjacent to low density employment uses. Regional Road 7 divides WESTON 7 in an east-west direction. The road right-of-way accommodates higher order transit (the VivaNext Bus Rapid Transit Route), dedicated cycle lanes, an enhanced pedestrian environment and 6 lanes of vehicular traffic.

WESTON 7 is approximately 104 hectares in gross land area (all lands within the WESTON 7 boundary, including roads and storm water management facilities) and is comprised of 31 properties that are largely characterized by large footprint commercial buildings and associated large surface parking lots. As it exists today, as identified on **Map 2**, the core function of WESTON 7 is a commercial and entertainment destination for the City of Vaughan and the broader region. WESTON 7 also includes a range of smaller scale service commercial uses and restaurants and a number of light industrial uses.



Map 1 – Weston 7 Secondary Plan location map



Map 2 – Weston 7 Secondary Plan existing conditions

Major roads - Regional Road 7 bisects WESTON 7 on a n east-west axis and Weston Road forms the north-south axis. Together these roads functionally divide WESTON 7 into four distinct quadrants as identified on **Map 3**:

- a) Northwest Quadrant The Northwest Quadrant incorporates approximately 30 hectares of land that is suitable for high density, mixed-use development. A key consideration is the interface with a low-rise residential community located adjacent and to the west of this Quadrant;
- b) Southwest Quadrant The Southwest Quadrant incorporates approximately 15 hectares of land that is suitable for high density, mixed-use development. A key consideration is the interface with an existing employment area located adjacent and to the south of this Quadrant;
- c) Northeast Quadrant The Northeast Quadrant incorporates approximately 24 hectares of land that is suitable for high density, mixed-use development. A key consideration is the interface with an existing employment area located adjacent and to the north of this Quadrant; and
- d) Southeast Quadrant The Southeast Quadrant incorporates approximately 35 hectares of land that is suitable for high density, mixed-use development. This Quadrant is defined by, and is abutting major road and highway facilities.



Map 3 – Weston 7 Secondary Plan quadrants

#### 4.0 POLICY CONTEXT

WESTON 7 is identified as a Primary Centre in the Vaughan Official Plan 2010 (VOP 2010) Urban Structure. Primary Centres accommodate mixed-use intensification and require the preparation of a Secondary Plan. This Plan builds on the policy framework established at the Provincial and local level. In conformity with those policy directions, this Plan provides a planning framework that will guide the development of WESTON 7 over the long-term.

The policies in this Plan are designed to facilitate the development of this area as a high density, mixed-use community, characterized by high quality development that is compatible with surrounding land uses and is transit supportive. New development will contribute to the evolution of WESTON 7 as a complete community which is transit-supportive, vibrant, inclusive, healthy, sustainable and diverse.

## 5.0 PLANNING APPROACH

From a planning policy perspective, and as previously noted, WESTON 7 is identified as a Primary Centre in VOP 2010 where growth and intensification are directed. As defined in VOP 2010, Primary Centres are mixed use areas that support a range of housing types, retail uses, institutional uses, office uses, community facilities, and human services and are expected to serve the local community and the City as a whole. They are to be developed at densities supportive of planned transit and as pedestrian friendly areas with a fine grain of streets to support walking and cycling, and public spaces such as parks and plazas. To ensure a successful transformation, a comprehensive planning process will be undertaken that relies on market analysis, sustainability measures, phasing of infrastructure, urban design guidelines, balanced housing options including affordable housing, and community services and public realm delivery.

The concept inherent to this Plan is to focus more on built form than on land use. The key elements of this Plan that will go along with that concept are as follows:

- a) Each quadrant of WESTON 7 should include a relatively substantial element of the Pedestrian Realm Network to act as a focal point and to provide a somewhat larger scale open space elements to serve what is expected to become a high density residential/mixed-use community;
- b) The distribution and requirement for retail, service commercial and restaurant uses should focus on key streets within WESTON 7 where those uses will be required at-grade, other streets within WESTON 7 will permit those uses will be permitted, but not required at-grade; and
- c) The regulatory regime that affects built form needs to be clear and explicit to ensure the appropriate evolution of WESTON 7, and the accommodation of Low-Rise, Mid-Rise and High-Rise Buildings over time.

It is understood that the Weston 7 Secondary Plan Area (WESTON 7) will evolve into a mixed-use community, to be developed at much higher densities and in much taller buildings than exist today. This ongoing evolution is expected to take a long time to fully achieve. WESTON 7 is planned to accommodate an estimated population of over 40,750 new residents and over 13,750 jobs. This level of development combines to accommodate almost approximately 54,500 persons and jobs combined, achieving a gross density of approximately 524 persons and jobs combined per hectare to ultimate build-out.

Notwithstanding these ambitious population and job projections, one of the key drivers that will both frustrate, and eventually facilitate the orderly development of WESTON 7 is the availability of capacity to accommodate growth within the available public service facilities, municipal service infrastructure, including the sewage collection and treatment system, the water distribution system and the transportation network.

As a result of the long-term vision/expectation established in this Plan, the phasing of development, and particularly the harmonious accommodation of new development within the context of the existing development will be a key consideration. Another key consideration with respect to phasing is to manage the evolution in lock-step with the capacity of the infrastructure systems (sewer, water, storm water management and transportation) over time. It must be a fundamental objective of this Plan to ensure that development decisions are directly linked to the ability to provide full urban services over time.

## 6.0 APPLICATION

- a) The lands affected by this Secondary Plan (this Plan) are identified on **Schedule 1**, and are known as the Weston 7 Secondary Plan Area (WESTON 7). The vision, principles, policies and schedules contained in this Plan constitute the WESTON 7 Secondary Plan.
- b) The City shall ensure that this Plan is in conformity with the Planning Act. Further, the City shall ensure that this Plan is consistent with the Provincial Planning Statement. Where there is a conflict between this Plan and any Provincial legislation or policy, the Provincial policies, or the more restrictive policies shall prevail.
- c) This Plan forms part of the VOP 2010. This Plan builds on the policies in Volume 1 of the VOP 2010 and provides a more detailed local development policies to guide growth and change within WESTON 7. This Plan is to be read in conjunction with the relevant policies of Volume 1 of the VOP 2010. Where there is a conflict between the designations and policies of this Plan and any policy of the VOP 2010, the policies of this Plan shall prevail.
- d) This Plan is purposefully written to celebrate inclusivity and diversity, and therefore avoids the identification of any person, or group of people in the vision, principles and subsequent land use policy frameworks.
- e) This Plan establishes a framework for growth and development to the year 2051. It is the City's primary tool for implementing the desired development within WESTON 7. The detailed policies of this Plan build upon the vision for the future and a number of supportive principles. Together, the vision, principles and policies of this Plan are inextricably linked to provide the City with a comprehensive framework within which to guide decision making about future growth, and to manage change in a way that ensures that the evolution of WESTON 7 occurs in a way that enhances its reputation as a successful and desirable place to live, work, play and to invest in.
- f) This Plan shall be read and interpreted as a fully integrated and comprehensive whole. The vision, principles and policies of this Plan must be considered together to guide its interpretation and determine conformity. Individual policies should not be read or interpreted in isolation from other relevant policies. Decision making will be based on conformity with all the relevant policies of this Plan. The following text and schedules constitute this Plan:
  - i. Schedule 1 Land Use Designations;
  - ii. Schedule 2 Building Height;
  - iii. Schedule 3 Pedestrian Realm Network; and
  - iv. **Schedule 4** Transportation System.
- g) It is intended that this Plan will form the basis of implementing zoning regulations, either on a site or area specific basis. All implementing zoning by-laws shall conform to the intent and the specific policies of this Plan. Where a proposed implementing Zoning By-law application for any development proposal is not considered in conformity with this Plan, then the application shall be refused, or an Official Plan Amendment process shall be required.
- h) The VOP 2010, this Plan, the Implementing Zoning By-law and any applicable Council adopted Design Guidelines, Master Plans, or any sustainable development standards adopted by the City all work together to establish the planning and development framework for WESTON 7. It is required that City Council, and all the Committees of Council make decisions in conformity with the vision, principles and policy framework of this Plan.
- i) Council adopted companion documents including Manuals, Master Plans, Guidelines and Strategies are needed to bring this Plan to life. All development shall be required to be consistent with the relevant concepts and directives of those companion documents. All Council adopted Manuals, Master Plans, Guidelines and Strategies are expected to support one another and support the Vision and Principles set out in this Plan. Where there is a conflict between the policies of this Plan and the concepts and directives of any Council Adopted Manual, Master Plan, Guidelines, or Strategies, the policies of this Plan shall prevail. The City shall endeavor to periodically update companion documents to ensure that they remain supportive of appropriate and innovative forms of development and community building.
- j) Where there is a conflict between this Plan and any existing development approval, the existing development approval shall prevail. Further, there are development applications in process at the City. All development applications deemed complete by the City prior to the approval of

## City of Vaughan WESTON 7 Secondary Plan - Draft 1 for Discussion

this Plan shall be subject to the Official Plan policies in place at the time the development application was deemed complete by the City. For further clarity, amendments, extensions or revisions to existing approvals that require applications under the Planning Act after the adoption and approval of this Plan shall be subject to the policies this Plan.

## **PART B: The Secondary Plan**

#### 1.0 VISION + PRINCIPLES

#### 1.1 Vision

a) WESTON 7 aspires to be a healthy and complete community that is inclusive, accessible, compact and well connected through all modes of travel – and prioritizes active transportation. WESTON 7 will be a beautiful and diverse urban community that fulfills its role in the urban structure of the City and includes a full array of opportunities to live, work, learn and play in proximity. WESTON 7 will be recognized as an excellent community to invest in.

## 1.2 Principles

a) To achieve the vision, the policies of this Plan build upon the following principles:

#### Principle 1

**Recognize WESTON 7 as a Mixed-Use and Highly Urban Community** - WESTON 7 will be recognized as a highly urban, vibrant mixed-use community with a distinct, definable identity and a balanced mixture of places to live, work, learn and play all served by a multi-modal transportation network that is connected to the entire Region. WESTON 7 will be planned to fulfill its defined role within the City's hierarchy of urban centres and corridors.

#### Principle 2

**Promote Intensification** - New development in WESTON 7 will support the ongoing evolution of the City's urban structure of diverse mixed-use centres and corridors. New development will recognize existing development patterns, while supporting an evolution to a higher density, more compact, walkable and transit-supportive development pattern. New development will be efficient, and will be provided with municipal infrastructure systems and community services in a cost-effective and fiscally responsible manner.

#### Principle 3

**Provide a Full Range and Mix of Land Uses** - WESTON 7 will be a complete community. It will be welcoming and inclusive, providing a full range of opportunities for educational, recreational, cultural, social and public service facilities and a Pedestrian Realm Network that will be accessible to everyone, for all to enjoy. Policies will ensure that WESTON 7 remains a high end office cluster and shopping district within an expanding high-rise residential community. WESTON 7 will be an important location for investment in residential, commercial, institutional, cultural, entertainment and context appropriate higher density forms of development.

#### Principle 4

**Provide a Full Range of Housing Options** - WESTON 7 will provide higher density housing options that meet the social, health, economic and well-being requirements of future residents, including additional needs housing and needs arising from demographic changes and employment opportunities. The range and mixture of housing options will accommodate a full spectrum of households, including housing options that meet the economic and affordability requirements of a growing and diverse population.

#### Principle 5

**Promote High Quality Design** - High quality urban design will support the importance of this highly urban, vibrant and mixed-use community within the structure of the City. New development will demonstrate high quality urban design that contributes to the recognition of WESTON 7 as a beautiful and successful mixed-use and highly urban community. Adjacent low-rise residential communities will be protected from the impacts of high-rise development forms. Public parks, buildings and infrastructure will set the standard and will define the quality of development that is expected.

#### Principle 6

**Be a Healthy and Diverse Community** - WESTON 7 will be a healthy community that is accessible, connected and inclusive with a diversity of mobility options and a range of housing options. Amenities and services, including the Pedestrian Realm Network, will be close to where people live and will be connected through a comprehensive active transportation system. WESTON 7 will be a community where diversity is celebrated, residents are engaged, socially connected, and have equitable access to housing, support services and cultural activities.

## WESTON 7 Secondary Plan - Draft 1 for Discussion

#### Principle 7

**Respond to a Changing Climate** - WESTON 7 will respond to a changing climate by promoting intensified and high density development in support of an evolving high order transit system and robust active transportation network. Policies will identify a host of opportunities to promote green building technologies and green infrastructure emplacement.

#### Principle 8

Establish Integrated Pedestrian Realm + Active Transportation Networks - Active transportation planning will be integrated with the Pedestrian Realm Network to ensure development includes a robust system of publicly accessible open spaces and supports an enhanced level of active transportation modes, including walking and cycling. The Pedestrian Realm and Active Transportation Networks will be recognized as a highly interconnected, safe and conveniently located.

#### Principle 9

Support Local and Regional Transit - Transit planning in WESTON 7 will be integrated with land use planning to ensure that new development supports an enhanced level of transit service over time. The transit network will grow to connect core user groups and key destinations within WESTON 7 and throughout the City and beyond, with direct routes and street-side amenities that make taking public transit an attractive and practical travel option for everyone. The key requirements for Transit Supportive Development must be achieved.

Principle 10 Focus the Funds Generated into WESTON 7 - The array of funds and required land contributions that are generated over time by the development activity within WESTON 7 through various instruments under the Planning Act and the Development Charges Act need to be spent by the City and the Region on appropriate public improvement projects or community benefits within WESTON 7. This focus will ensure that there is a clear recognition, and response to the link between growth and the requirements for a full array of public service and cultural facilities, as well as the municipal service infrastructure requirements, transportation and transit investments and the Pedestrian Realm Network improvements required to properly accommodate anticipated growth.

#### 2.0 **GROWTH MANAGEMENT**

#### Role of WESTON 7 in Vaughan's Urban Structure 2.1

- Future growth in Vaughan will be directed and informed by the planned urban structure, as it is a) identified in the VOP 2010. Importantly, the VOP 2010 establishes a hierarchy of Intensification Areas that range in height and intensity of use, as follows:
  - i. The Vaughan Metropolitan Centre - The Vaughan Metropolitan Centre (VMC), located to the east of WESTON 7, on the opposite side of Highway 400, will be the major focus for intensification for a wide range of residential, office, retail, cultural and civic uses within the City. The Vaughan Metropolitan Centre will be the location of the tallest buildings and most intense concentration of development;
  - ii. Regional Intensification Corridors - Regional Intensification Corridors will be a major focus for intensification on the lands adjacent to major transit routes, at densities and in a form supportive of the adjacent higher-order transit. The Regional Intensification Corridors link the Vaughan Metropolitan Centre with other Intensification Areas in Vaughan and across York Region;
  - iii. Primary Centres - Primary Centres will be locations for intensification accommodated in the form of predominantly mixed-use high and mid-rise buildings, developed at an intensity supportive of transit, and including lower built forms, to facilitate an appropriate transition to neighbouring areas. WESTON 7 is identified as a Primary Centre; and
  - iv. Local Centres - Local Centres will provide the mixed-use focus for their respective communities, in a manner that is compatible with the local context. act as the focus for communities, are lower in scale and offer a more limited range of uses.
- b) As noted, WESTON 7 is identified as a Primary Centre in VOP 2010 where substantial growth and intensification is to be directed. WESTON 7 is expected to develop with lower buildings at less intense densities than the VMC. However, as defined in VOP 2010, WESTON 7 is expected to be a mixed use area that supports a range of housing types, retail and service commercial uses, institutional uses, office uses and public service facilities to serve the local community and the

City as a whole. WESTON 7 is to be developed at densities supportive of planned transit and as a pedestrian friendly area with a fine grain of streets to support robust Pedestrian Realm and Active Transportation Networks.

## 2.2 Population and Employment Allocations

- a) This Plan is premised on development in WESTON 7 to the year 2051. It is, however, recognized that the evolution of a mixed-use urban centre like WESTON 7 will occur well beyond that planning horizon of this Plan.
- b) It is expected that WESTON 7 will accommodate substantial population and employment growth in a primarily mid to high-rise built form and mixed-use format. The density of development within WESTON 7 is anticipated to be approximately 524 people and jobs combined per gross hectare. Based on that gross density and a land area of approximately 104 gross hectares, WESTON 7 is expected to accommodate approximately 54,500 people and jobs combined in the long-term. The allocation of growth within WESTON 7 over the long-term beyond 2051 will be considered in four Quadrants as identified on **Schedule 1**, and in accordance with **Table 1**:

Table 1 - Allocations of Growth by Quadrant - Long-Term\*

	Gross Land Area (ha)	Population (people)	Employment (jobs)	Combined (p+j)	Density (p+j/ha)
Northwest Quadrant	30 ha	11,210 people	3,610 jobs	14,820 p+j	494 p+j/ha
Southwest Quadrant	15 ha	5,995 people	1,935 jobs	7,930 p+j	529 p+j/ha
Northeast Quadrant	24 ha	9,640 people	3,740 jobs	13,380 p+j	557 p+j/ha
Southeast Quadrant	35 ha	13,905 people	4,465 jobs	18,370 p+j	525 p+j/ha
TOTALS	104 ha	40,750 people	13,750 jobs	54,500 p+j	524 p+j/ha

c) The population and employment projections included in this Plan shall be subject to the availability of capacity to accommodate growth within the available public service facilities, municipal service infrastructure, including the sewage collection and treatment system, the water distribution system and the transportation system.

## 2.3 Phasing

- a) The capacity of existing and identified future improvements to municipal service infrastructure systems and the transportation system is a fundamental issue within WESTON 7. The limitations on growth and development due to capacity constraints will require that all development proposals be evaluated on the ability of the City to ensure that capacity to municipal service infrastructure including the sewage collection and treatment system, the water supply distribution system and the transportation system is available to accommodate growth.
- b) All applications for development within WESTON 7 shall be evaluated on the basis of:
  - The capacity of the site and the capacity of WESTON 7 to accommodate the anticipated cumulative levels of growth with respect to the Pedestrian Realm Network and community facilities;
  - ii. The capacity of the site and the capacity of WESTON 7 to accommodate the anticipated cumulative levels of growth with respect to the available capacity within the municipal service infrastructure systems and the transportation system; and
  - iii. The existing and planned context within the Quadrant where the proposal is located, ensuring that all of the cumulative impacts are identified, and a comprehensive approach to paying for and delivering all of the necessary elements of the Pedestrian Realm and Active Transportation Networks, Public Service Facilities, municipal service infrastructure systems and the transportation systems. The City may require that a Development Concept Plan or Block Plan be prepared to ensure that comprehensive planning and implementation issues are fully considered;
- c) All development approvals within the City shall be conditional upon commitments from the City and/or the proponent of any development proposal to the timing and funding of any required element of the Pedestrian Realm and Active Transportation Networks, Public Service Facilities, municipal service infrastructure systems and the transportation system. Before any development is approved, all agreements must be in place, including financial agreements and development agreements, to provide for the identified and required elements of the Pedestrian Realm and Active Transportation Networks, Public Service Facilities, municipal service infrastructure systems and the transportation system, to the satisfaction of the City.

Alternatively, the City may approve an implementing Zoning By-law, with a holding (H) provision, pending the execution of all agreements including financial agreements and development agreements to provide for the identified and required elements of the Pedestrian Realm and Active Transportation Networks, Public Service Facilities, municipal service infrastructure systems and the transportation system, to the satisfaction of the City.

- d) It is the intent of this Plan to add an element of fairness and predictability to the process of capacity estimation and allocation, as well as to clarify for the development community and the public, how a finite resource will be managed to ensure approvals are granted to those projects that provide the greatest benefit to the community and that are most likely to proceed in the immediate future. The following is a series of capacity allocation criteria:
  - i. Achieves Transit Supportive Development, the efficient use of land and orderly development;
  - ii. Delivers attainable and/or assisted housing;
  - iii. Delivers needed Public Service Facilities, including the key elements of the Pedestrian Realm and Active Transportation Networks;
  - iv. Promotes economic development and achieves defined non-residential floor area requirements;
  - v. Considers compatibility, community impacts and community benefits;
  - vi. Integrates sustainable development elements; and
  - vii. Can be accommodated by municipal service infrastructure systems and transportation system capacity.
- e) These capacity allocation criteria will be periodically reviewed comprehensively, however changes can be made by Council at any time, and while such revisions do not require an Amendment to this Plan, they should be undertaken in a transparent manner that includes public consultation.
- f) The City, in partnership with the Region of York, will establish a biennial program to monitor and report on the level of development in WESTON 7. The monitoring program will address matters such as:
  - i. Population and employment generated by existing and approved development, including an understanding of the pace of development;
  - ii. Implementation of required municipal service infrastructure enhancements; and
  - iii. Implementation of road and intersection enhancements and consideration of any changes in modal split, travel behavior and parking requirements as WESTON 7 evolves.

## 3.0 BUILDING A SUCCESSFUL COMMUNITY

- a) This Plan promotes WESTON 7 as a Successful Community. As WESTON 7 evolves over the coming years, success will be measured through a host of elements that will continue to define WESTON 7 as a great place to live, to work, to play and to invest in.
- b) Being a Successful Community means making informed choices that take into consideration of a number of interrelated principles and policies. Every decision has implications for infrastructure, for quality of life, for growth management, for economic development and for social cohesion. Decision making must be interdisciplinary, integrated, and strategic to ensure economic, cultural, environmental, and social rewards. Building a successful community requires a focus on the Vision and principles already articulated in this Plan.

## 3.1 Providing Housing Options

- a) The City shall encourage a range and mix of higher density housing types, styles, tenures and affordability characteristics to meet the economic requirements and affordability needs of a growing and diverse population.
- b) In accordance with the policies the VOP 2010, a target of 35% of all housing units in WESTON 7 shall be attainable/assisted, and a portion of these units should be accessible to people with

disabilities. All development that includes a residential component shall demonstrate their contribution to meeting the WESTON 7 target for attainable/assisted housing through the preparation of an Attainable/Assisted Housing Delivery Strategy. The following definitions apply:

- i. Attainable housing Attainable housing is defined as housing that is at 80% of the average resale purchase price, or average market rent by housing type within the Vaughan Market Area. Attainable housing is typically delivered by the private sector, and can be achieved by building dwellings at higher than typical densities, and/or smaller dwelling units. The City may affect the cost of housing through reductions in Development Charges, parkland dedication requirements, parking requirements or other financial incentives.
- ii. Assisted housing Assisted housing is defined as housing that is built by, or is directly subsidized by the public sector, and provides dwelling units that are substantially below the identified value/rent of the housing supply by housing type. Assisted housing may be provided by the public or private sector, and may be in conjunction with senior government programs.
- c) To achieve the attainable/assisted housing target, the City may implement inclusionary zoning, throughout WESTON 7, as provided for under the Planning Act. In addition to inclusionary zoning, the following agreements/partnerships and associated implementation tools may be considered by the City in an effort to achieve its attainable/assisted housing target throughout WESTON 7:
  - i. Enact a Municipal Housing Capital Facilities By-Law under the Municipal Act to enable the City to enter into agreements with private and non-profit partners for the provision of attainable/assisted housing;
  - ii. Coordinate and collaborate with local housing advocacy groups, community partners, government agencies and the private sector to support the attainable/assisted housing policies of this Plan and to promote innovative housing forms, development techniques and incentives that will facilitate the provision of attainable/assisted housing;
  - iii. The City may become directly involved in the supply of attainable/assisted housing through land acquisitions, use of surplus land, development partnerships, the provision of financial incentives and/or establishment of a not-for-profit housing corporation; and
  - iv. The City may provide planning support services to local housing advocacy groups and community service agencies who are interested in pursuing the provision of attainable/assisted housing, as well as a full range of Additional Needs Housing.
- d) The following strategies may be considered by the City in an effort to achieve the attainable/assisted housing target:
  - i. Encourage the development of smaller dwelling units, where housing is considered to be more attainable due to lower construction costs;
  - ii. Encourage all forms of attainable/assisted housing to be cost-effective to manage and maintain;
  - iii. Establish alternative development standards and ensure that the provisions of the Zoning By-Law are sufficiently flexible to permit a range of innovative housing types and tenure models, including, for example, Additional Residential Units, tiny dwellings, cohousing, communal housing, and life-lease housing;
  - iv. Consider assisted housing as a priority use for surplus City-owned and Region-owned land, and work with all levels of government and institutional land owners to make surplus land available to providers of assisted housing at little or no cost;
  - v. Provide targeted relief from planning, permit and other fees normally charged for projects that provide permanent attainable/assisted housing. Relief from Development Charges is already legislated by the Province;
  - vi. Apply for government grants and/or subsidies, including land dedication;
  - vii. Explore the eligibility of attainable/assisted housing for grant programs established under a Community Benefits By-law;

- viii. Permit residential intensification initiatives with a significant attainable/assisted housing component to exceed applicable density ranges and heights, subject to appropriate zoning and Site Plan Approval, where appropriate;
- ix. Provide priority allocation of municipal service infrastructure and transportation system capacity for projects that provide appropriately secured attainable/assisted housing;
- x. Provide financial incentive programs established through a Community Improvement Plan;
- xi. Pre-approve or streamline the approvals process for projects that provide attainable/assisted housing; and
- xii. Establish reduced parkland and/or parking requirements for projects that provide attainable/assisted housing.

## 3.2 Promoting a Strong Economy

- a) This Plan supports a diverse range of employment generating uses to be located throughout WESTON 7. The City will foster investment readiness by deploying policies, programs, and standards that maximize the capacity to meet the needs and expectations of investors, leading to the attraction of key employment generators and the promotion of job creation. In doing so, it is the intent of this Plan to incorporate the flexibility necessary to facilitate the establishment and expansion of both traditional and emerging economic sectors in the City.
- b) The City will continue to diversify the economic base of WESTON 7 by supporting its evolving urban development forms, which includes a full range of commercial uses, including large and small scale office development, institutional uses and a variety of restaurants, retail, and service commercial businesses. Collectively, the lands designated for mixed-use development will provide requirements and opportunities to accommodate a complete range of commercial goods and services to foster competition and choice for the residents of WESTON 7, as well as residents of the City and the broader region.
- c) To help attract diverse opportunities for employment generating land uses, the City will support a strong and healthy economy within WESTON 7 by:
  - i. Constructing, upgrading and maintaining high quality, universally accessible municipal service infrastructure systems and public service facilities;
  - ii. Facilitating efficient and convenient transportation options for the movement of people and goods; and
  - iii. Planning for an appropriate range of housing to support the local labour force, home occupations, and home-based businesses, including artist studio/maker spaces and live/work units.
- d) The City recognizes the important contribution of post-secondary institutions, libraries and education service providers to the life-long learning opportunities for residents and the enhancement of the creative culture in Vaughan. The City will support the growth and expansion of creative and cultural industries and institutions throughout WESTON 7 as an important sector of the economy.

## 3.3 Supporting a Healthy Community

- a) Physical, social, and mental well-being are the necessary components of public health, including opportunities for physical activity. Objectives are to:
  - i. Ensure that public health considerations are a crucial part of decision-making and are fully integrated with requirements for equitable access to healthy food, clean air and water, safe environments and opportunities for physical activity;
  - ii. Commit to an enhanced level of community engagement, where equity, inclusion, information and participation are identified as key building blocks in accountable and transparent decision-making;
  - iii. Be well-connected through a comprehensive transit system enabling the City to provide all communities with equal access to recreation and leisure amenities, including for sports, arts and cultural activities; and

- iv. Enhance the active transportation network, designing communities around pedestrian activity with a substantial number of destinations, including parks, cultural and community facilities, shopping, and restaurant opportunities within walking distance to promote walking and cycling to encourage daily physical activity.
- b) A fundamental element of a healthy community within WESTON 7 is the inclusion of active transportation walking, cycling, using a wheelchair, scooters, inline skating, or skateboarding. As such, this Plan includes an active transportation system which is highly integrated and connected throughout the community and to transportation systems that serve the broader region. This Plan requires that all development contribute to the creation of a walkable and connected community with multiple destinations within walking distance of all residents.
- c) Active transportation linkages throughout WESTON 7 shall be identified, created and enhanced in tandem with the Pedestrian Realm Network to foster pedestrian and cycling activity, and include:
  - Sidewalks, cycling facilities and multi-use paths will connect to the street network and to the Pedestrian Realm Network and community facilities and will ensure that corridors between key destinations; and
  - ii. Key active transportation routes will include streetscaping elements that promote pedestrian and cyclist comfort and safety, are designed to enhance accessibility for all residents, and will comply with the Accessibility for Ontarians with Disabilities Act.

## 3.4 Ensuring High Quality Urban Design

- a) Urban design is the process of giving form, shape and character to the physical elements that comprise the various districts that comprise Vaughan. Good urban design contributes to the vitality and health of a community and to vibrant and successful public spaces.
- b) All development within WESTON 7 shall be compatible with the character of the surrounding community. Built form will be the key determining factor for the types of development permitted. The concept and definition of compatible development is intended to ensure that all new development enhances the image, livability and character of WESTON 7 as it evolves over time. Compatible development shall be considered in the evaluation of all development proposals throughout WESTON 7. The following shall be considered when evaluating the compatibility of development proposals:
  - i. The use, height, massing, orientation and landscape characteristics of nearby properties are properly considered and appropriate transitions between the built forms and uses shall be ensured;
  - ii. On-site amenity space is provided and is reflective of, or enhances, the existing patterns of private and public amenity space in the vicinity; and
  - iii. Appropriate streetscape patterns, including block lengths, setbacks and building separations are implemented.
- c) The transition between different building types, both within WESTON 7 and adjacent to it, will be a key consideration in determining compatible development. This Plan will provide guidance on the various planning and design tools to be implemented to ensure compatible development and an appropriate transition between different building types, heights and land uses.
- d) All new plans and development applications shall be consistent with the City's Urban Design Manual, to the satisfaction of the City. To demonstrate consistency, the City may require the submission of an Urban Design Report in support of any development application.
- e) The policies of this Plan shall be further implemented through the Zoning By-law and through the Plans of Subdivision/Condominium and/or Site Plan Approval process, where applicable. In addition, the City will continue to utilize the Design Review Panel in its evaluation of proposals for development.
- f) All development, with a focus on the Pedestrian Realm Network, parking lots and other publicly accessible areas, shall be evaluated for consistency/adequacy of achieving the following CPTED considerations:
  - i. Adequate lighting designed, where possible, with regard for vehicular, cyclist, and pedestrian requirements so that the size, height, and style of lighting reflects and complements the character of the community;

## WESTON 7 Secondary Plan - Draft 1 for Discussion

- ii. Clear sight lines, allowing view from one end of the walkway to the other;
- iii. Appropriate landscaping, but avoiding landscaping that might create blind spots or hiding places;
- iv. Adequate fencing;
- v. Clear signage that delineates permitted use and speed; and
- vi. Streetscape and building design that promotes "eyes on the street".
- g) All newly constructed and/or renovated City-owned, leased, funded, or operated public service facilities, parks and open spaces, municipal infrastructure systems and any other space that is accessible to the public, shall comply with all applicable Provincial legislation and standards.
- h) Barrier free design for private sector development shall be achieved through Site Plan Approval, and the enforcement of all applicable Provincial legislation and standards.
- i) The City shall pursue the installation of public art throughout WESTON 7. Further, in accordance with any enacted Community Benefits Charges By-law, and the applicable policies of this Plan, the City may identify public art as a defined community benefit, with the developer following the public art parameters as set out by the City.
- j) The City supports the ongoing investment in public transit service in WESTON 7. Urban design has an impact on ridership and modal choices by enhancing mobility and comfort at transit stops and along pedestrian routes to get to and from the transit stops. Special design attention is essential for all buildings, open spaces and movement networks adjacent to a transit stop. Key elements of transit supportive design include:
  - i. Transit Supportive Development must consider issues such as activity at street level, streetscape elements to create attractive, safe, and accessible surroundings, as well as convenient connections to destination points. The design must contribute positively to the quality of the pedestrian realm year-round. All development shall have regard for the York Region Transit-Oriented Development Guidelines and the Provincial Transit-Supportive Land Use Guidelines, as may be amended, through the development approvals process;
  - ii. Buildings should relate to adjacent streets and particularly to transit stops. Block patterns should be connected and permeable, providing access and frontage among buildings;
  - iii. The design of the transit stops themselves must consider the role and function that they play. Beyond their functional role, transit stops have an important role in land development with an impact on the character of the overall community; and
  - iv. Streetscapes shall be considered as public spaces for all users. They are to be designed as movement corridors for all transportation modes and be public places in themselves. Sidewalks, street trees and landscaping are all elements that contribute to comfortable streets.

## 3.5 Promoting Environmental Sustainability + Adapting to Climate Change

- a) This Plan promotes the development of WESTON 7 based on a conceptual design which inherently maximizes the potential for the creation of a complete community, sustainable development and healthy environments through the efficient use of land and infrastructure. This includes the distribution of heigh and density pattern, the Pedestrian Realm and Active Transportation Networks and multi-modal transportation system. As such, it is expected that WESTON 7 will grow as an environmentally sustainable community over the long term. The City will utilize planning and capital investment tools, as well as urban design approaches, in its strategic planning for infrastructure and the approval of new development. In addition, the City will encourage and provide policy direction on:
  - i. Initiatives related to water conservation, energy conservation, air quality protection and integrated waste management opportunities;
  - ii. Opportunities for energy efficiency and alternative energy strategies, such as district energy generation, renewable/alternative energy systems and distribution and demand management plans;

- iii. Innovative residential and public building designs that contribute to low carbon design, energy use reduction and natural resource conservation, as well as synergies between buildings and site management practices;
- iv. Green infrastructure to complement existing infrastructure, including the requirement for innovative low impact development opportunities and best practices that minimize the risks associated with natural hazards; and
- v. Consider the use of tools such as the Community Benefits By-law, Community Improvement Plans, and associated incentive programs to assist with the implementation of development standards that promote environmentally sustainable design and resiliency and that respond to a changing climate.
- b) The City will encourage and support alternative energy systems, renewable energy systems, and district energy systems to accommodate current and projected needs of the community. In addition, the City will: encourage and support:
  - i. Encourage energy efficient building design that meets Leadership in Energy & Environmental Design (LEED) standards, or equivalent; and
  - ii. Implement reductions in energy consumption in all City owned, maintained and operated facilities and equipment. The City will ensure that all new City facilities are designed to meet a high standard of environmentally conscious design for energy and water conservation.
- d) The City in implementing the goals and objectives of Green Directions Vaughan, will evaluate the contribution to sustainability of each development application in accordance with the sustainable development policies of the VOP 2010, as well as the Council approved Sustainability Performance Metrics. In addition to the objectives of Green Directions Vaughan, the City shall support and encourage strategies to reduce energy use and carbon neutrality for buildings and infrastructure to reduce its greenhouse gas emissions and increase its climate resiliency.
- c) To support reducing emissions in transportation sector, the City shall encourage the installation of a publicly accessible electric vehicle charging network throughout WESTON 7.

## 4.0 LAND USE + BUILT FORM POLICIES

## 4.1 Land Use Specific Policies

#### 4.1.1 Land Uses Permitted in All Land Use Designations

- a) Within all of the land use designations the following uses are permitted, subject to the relevant policies of this Plan:
  - i. Any element of the Pedestrian Realm Network;
  - ii. Emergency services facilities, generally having convenient access to Arterial Roads and appropriately integrated with the surrounding development, including appropriate architectural design, landscaping and buffering from residential buildings;
  - iii. Renewable energy systems, subject to relevant Provincial legislation and regulations;
  - iv. Municipal service infrastructure (sewer, water storm water management) and public and private roads; and
  - v. Public and private utilities, including electricity transmission and distribution systems, as well as telecommunication facilities subject to any regulatory requirements, such as the provisions of the Environmental Assessment Act.
- b) The location of such uses and facilities shall be justified and compatible with surrounding land uses.

## 4.1.2 Land Uses Prohibited in All Land Use Designations

a) The following uses are prohibited in all land use designations in this Plan:

## WESTON 7 Secondary Plan - Draft 1 for Discussion

- i. Uses that are noxious, polluting, or produce or store hazardous substances;
- ii. Uses that involve waste management, recycling and/or the storage of contaminated materials;
- iii. Uses that are prohibited pursuant to the provisions of the Environmental Protection Act.
- iv. Drive-through commercial and/or restaurant facilities;
- v. Commercial uses requiring extensive outdoor storage areas; and
- vi. Auto-oriented land uses including motor vehicle sales, gas stations and car washes.
- b) The Zoning By-law shall incorporate general provisions setting out those uses which are prohibited in all zone categories.

#### 4.1.3 Sensitive Land Uses

- a) Applications for residential development and other sensitive land uses within WESTON 7 shall have regard for potential noise, vibration and air pollution impacts from existing uses, major streets and transportation infrastructure such as from Highways 400 and 407. Where appropriate, applications for residential and other sensitive land uses shall include a Land Use Compatibility Study to identify appropriate measures to mitigate adverse impacts. Such a study shall be completed for residential development and sensitive land uses to the satisfaction of the City and in consultation with other agencies as required.
- b) Development proposals should refer to the Ministry of Environment Land Use and Compatibility Guidelines, as amended from time to time, which provide recommendations to ensure that sensitive land uses are appropriately designed, buffered and/or separated from each other.

#### 4.1.4 Additional Needs Housing

- a) Additional Needs Housing includes all types of residences licensed or funded under a Federal or Provincial statute for the accommodation of persons living under supervision and who, by reason of their age, emotional, mental, social, or physical condition, require a group living arrangement for their well-being.
- b) Additional Needs Housing shall conform to the associated criteria for Low-Rise, Mid-Rise or High-Rise Buildings that are also identified as permitted within the designation, subject to the Zoning By-law.
- c) Additional Needs Housing shall be subject to the provisions of the applicable Zoning By-law, and the satisfaction of the following criteria:
  - i. The site is adjacent to and has direct access to an Arterial or Collector Road;
  - ii. The site is located with convenient access to public service facilities;
  - iii. The lot size and configuration is sufficient to accommodate the building, required parking, green space and amenity areas;
  - iv. Any changes to a building resulting from the conversion to Additional Needs Housing shall be in keeping with the physical form and character of the surrounding neighbourhood;
  - v. Municipal property maintenance standards and all other relevant municipal regulations and standards shall apply to the Additional Needs Housing;
  - vi. Additional Needs Housing Facility operators shall obtain a license in accordance with the requirements of the applicable authority; and
  - vii. The proposed site is within 250 metres of an existing or planned public transit route and is in proximity to parks, community facilities and retail and service commercial facilities.

#### 4.1.5 Live-Work Units

a) Live-work units have the potential to integrate small-scale service commercial, retail or office uses at-grade. Live-work units are typically in a street Townhouse building and are subject to

the associated development policies identified in this Plan. Where live-work units are specifically identified as a permitted use in any designation in this Plan they shall provide:

- i. Amenity areas and buffering with planting and/or fencing from adjacent residential dwellings; and
- ii. Adequate parking and drop-off/pick-up facilities.

#### 4.1.6 Home-Based Businesses

- a) Where home-based businesses are identified as a permitted use they shall only be permitted in accordance with the following provisions:
  - i. The use does not substantially alter the character of the property, and the use is compatible with the adjacent community;
  - ii. The use is primarily carried out within the dwelling unit;
  - iv. The use is clearly secondary to the primary use of the property as a residence in terms of floor space utilization;
  - v. The property is the principal residence of the person carrying on the home occupation use;
  - vi. Outside storage of goods, materials, or equipment related to the home occupation use shall not be permitted; and
  - vii. Compliance with on-site parking requirements, including parking for service vehicles such as trailers and commercially licensed vehicles and other provisions regulating home occupations in the Zoning By-law.
- b) The Zoning By-law may include additional provisions regulating home-based businesses. The City may implement a Licensing By-law.

#### 4.1.7 Short-Term Accommodations

- a) Where short-term accommodations, including bed and breakfast establishments, are permitted as a home-based business, they shall only be permitted in the principal residence of the short-term accommodation owner, and shall be subject to the provisions of the Zoning Bylaw to ensure that the City is satisfied that:
  - i. The use does not substantially alter the character of the property, and the use is compatible with the adjacent community;
  - ii. Adequate off-street parking shall be provided at a standard of no less than one space per guestroom. When there are two or more guest rooms offered for rent, the guest parking shall be screened from adjacent properties;
  - iii. The unit or part of the unit shall only be made available for short-term accommodations if it conforms with the Ontario Building Code, Fire Code, and any other applicable legislation, regulation, or standard; and
  - iv. No short-term accommodation shall be established unless a license is issued by the City. The City may limit the number of licenses available to encourage a balance between long-term and short-term accommodations.

#### 4.1.8 Day Care Facilities

- a) Where day care facilities are identified as a permitted use in a designation in this Plan, they shall be permitted subject to specific regulations in the Zoning By-law and in accordance with the following policies:
  - i. The use will not cause any traffic hazards or an unacceptable level of congestion on surrounding roads;
  - ii. The use is intended to serve and support the surrounding community; and,
  - iii. The site is large enough to accommodate the building, on-site play areas, parking and pick-up/drop-off facilities and appropriate buffering, where required.

b) Where possible, day cares should be provided in the early phases of the development of WESTON 7 and integrated with public service facilities, mixed-use developments and residential developments.

#### 4.1.9 Institutional Uses

- a) Institutional uses will be located in buildings designed to reflect their role as focal points for the community. Such buildings should be oriented to the street and designed to maximize accessibility for pedestrians and bicyclists as well as for transit. Institutional buildings should establish an inviting public entrance on the main façade facing the public street.
- b) Institutional uses will be encouraged to locate in multi-storey building(s) and to provide for joint uses of parking lots/structures and open spaces to reduce land requirements, where multiple users are located on the same site or in the same building. In particular, public parks should be located adjacent to institutional uses to provide for joint use of facilities where feasible.
- c) A key consideration in the design of institutional uses and any adjacent element of the Pedestrian Realm and Active Transportation Networks is to ensure the efficient and effective use of land and to encourage residents to walk, cycle or use transit to access the facilities. To achieve this objective, consideration will be given to the establishment of maximum on-site parking requirements, including bicycle parking. In addition, wider sidewalks and bike lanes on key access routes and locations on transit routes may be pursued.

#### 4.1.10 Entertainment Uses

- a) entertainment uses should be within buildings that are oriented to the street and designed to maximize accessibility for pedestrians and bicyclists as well as for transit.
- b) Entertainment uses will be encouraged to locate in multi-storey building(s) and to provide for joint uses of parking lots/structures and open spaces to reduce land requirements, where multiple users are located on the same site or in the same building.
- c) A key consideration in the design of entertainment uses and any adjacent element of the Pedestrian Realm and Active Transportation Networks is to ensure the efficient and effective use of land and to encourage residents to walk, cycle or use transit to access the facilities. To achieve this objective, consideration will be given to the establishment of wider sidewalks and bike lanes on key access routes and locations on transit routes may be pursued.

## 4.1.11 Places of Worship

- a) Where a place of worship is specifically identified as a permitted use in a designation in this Plan, it shall be permitted, subject to the following criteria:
  - i. The use will not cause any traffic hazards or an unacceptable level of congestion on surrounding roads; and
  - ii. The site is large enough to accommodate the building, on-site parking areas and appropriate amenity areas and buffering, where required.

## 4.1.12 Public Service Facilities

- a) The relevant policies of the VOP 2010 will guide the provision of public service facilities. Public service facilities include facilities designed to meet the recreational, health, social, educational, self-directed learning and cultural needs of the residents including elementary and secondary schools, post-secondary educational facilities, public libraries, museums, cultural centres, community centres, or other similar uses. Public service facilities will be encouraged to provide multi-functional and shared-use facilities and services to better serve the residents and achieve capital and operating cost efficiencies.
- b) The City shall ensure that the public service facilities required for development are planned for in accordance with the Active Together Master Plan (ATMP) and secured as a part of the development approvals process and appropriately phased in accordance with the proposed development. The City shall work with the School Boards and other relevant agencies to monitor population growth and ensure the provision of appropriate public service facilities are provided to serve the needs of the growing population. Specifically, the City will work with the School Boards to develop schools that are appropriate within a highly urban context.
- c) In determining appropriate locations for public service facilities, the City shall have regard for the type of service provided by the facility, recognizing that some uses will serve a localized

population, while others will serve the whole or large portions of the City. Where appropriate, public service facilities are encouraged to be incorporated within both public and private development.

- d) Where public service facilities are specifically permitted within a designation in this Plan, they will be subject to the specific regulations in the Zoning By-law. It is desirable that public service facilities can be clustered together to promote cost-effectiveness and facilitate service integration. The development of public service facilities shall be subject to the following criteria:
  - i. The use will not cause any traffic hazards or an unacceptable level of congestion on surrounding roads;
  - ii. The site is large enough to accommodate the building, on-site parking areas and appropriate amenity areas and buffering, where required; and
  - iii. Direct access shall be provided to public service facilities from all parts of the surrounding community through a comprehensive active transportation network.

## 4.2 Built Form Specific Policies

#### 4.2.1 High Quality Development

- a) The intent of the built form policies is to define principles and policy directions that will help manage the physical form and character of new development as part of the intensification of WESTON 7. All developments will require the submission of detailed Concept Plans that demonstrate how these policies will be implemented. A particular consideration in the review of the concept plan will be ensuring smaller block sizes to promote walkability. Larger scale developments may be required to prepare a Block Plan that considers the comprehensive planning for an entire Quadrant of the WESTON 7 planning area, as identified on **Schedule 1**.
- b) The location, massing and design of buildings should include a varied skyline (i.e. a variety of roof forms), be integrated in an appropriate manner which transitions to surrounding development. Further a variety of building types is encouraged including Low-Rise, Mid-Rise and High-Rise Buildings. The perceived mass of Mid-Rise and High-Rise Buildings should be reduced through design measures such as the vertical articulation of the facades, building step-backs at the upper floors, and the use of a podium and tower built form. Overall, as WESTON 7 evolves, it needs to establish an image of well-designed buildings. All development shall:
  - i. Ensure excellence in design and demonstrate high quality architectural detailing;
  - ii. Accommodate an appropriate transition from higher building forms to abutting lower scale buildings to ensure compatibility with the surrounding context; and
  - iii. Implement sustainable development and building techniques and technologies.
- c) The intent of the policies of this Plan is to achieve a balance between a consistency of design as well as individual expression in new developments. This Plan promotes innovation. Rather than requiring a strict level of conformity, the design and architectural quality of development shall be measured according to its level of consistency with the following principles:
  - i. *Identity* Development shall achieve a unique expressive identity respectful of context. Where applicable, the ground floor of buildings shall be designed to express the individuality of the commercial or residential unit through architectural expression and the inclusion of entrance doors and windows addressing the street. In addition, development shall respect the existing physical character of its adjacent and surrounding context. All development:
    - > Shall respect and reinforce the general physical character, pattern, scale and massing of prevailing development context;
    - Shall require that the prevailing patterns of landscaped open space within the publicly or privately owned Pedestrian Realm Network are maintained or enhanced;
  - ii. Green Building All development shall incorporate green roofs and shall utilize sustainable construction and building technologies and techniques. Green roofs are encouraged as a means of retaining storm water, improving air quality and to add visual

- interest. All development shall achieve, at a minimum LEED Gold, or equivalent recognition;
- iii. Design Excellence All development shall demonstrate design excellence and compatibility with its surrounding context. Architectural detailing, landscape treatments, colour and building materials shall be representative of the highest quality possible;
- iv. Expressive Forms Development shall clearly express a base at the street level, the main body of the building, and a roof form. This will be achieved through various means including setbacks, step backs, textures and materials and other architectural treatments:
- v. Public Art Public art may be considered in all in all significant private *developments*, or on the adjacent streetscape or key element of the Pedestrian Realm Network, in accordance with the City-Wide Public Art Program;
- vi. Building Entrances The sense of arrival to a building shall be celebrated through the design and detailing of its entrance. Where appropriate, canopies extending towards the street providing weather protection may be provided;
- vii. Mechanical Penthouses Vents, mechanical equipment rooms and elevator penthouses shall be integrated with the architectural treatment of roofs and screened from view and excessive noise shall be appropriately mitigated. To create greater interest in the skyline, taller buildings shall introduce articulation in the upper floors to be achieved through the use of terracing and/or architectural appurtenances like projecting roof lines, trellises or other vertical elements;
- viii. Building Services All development shall locate and screen service areas, ramps and garbage storage to minimize the impact on the Pedestrian Realm Network and adjacent residences. It is encouraged that these facilities be located internally within new buildings. The locations for parking, driveways and service entrances and loading areas are to be carefully considered and coordinated with surrounding developments as well as with the locations for pedestrian entrances. The sharing of building services, service entrances and electrical services among buildings, and among development complexes is encouraged, and should be located below grade where possible;
- ix. Site Access Good site access is to be provided from major traffic routes in a safe traffic movement manner on flanking streets or laneways, where available. Any entrances that are placed along said major traffic routes must promote convenient pedestrian access as well as maintain the surrounding streetscape;
- x. Adequate Parking Adequate parking for residents, visitors and employees must be provided in order to prevent spill over parking. Parking should be coordinated with surrounding sites to accommodate shared parking facilities;
- xi. Window Design The detailing of window elements is important to avoid a 'tacked-on' appearance. The use of recessed windows, set into the façade will create a more solid expression and increased shadow lines and is encouraged;
- xii. Balconies Balconies shall be designed as an integral part of the building rather than appearing to be 'tacked-on';
- xiii. Roof Top Gardens Where appropriate, roofs and terraces shall be usable for private and communal outdoor patios, decks and gardens. Roof top gardens may also offer opportunities as dog stations;
- xiv. *Privacy* For residential units with direct access from the street, privacy will be enhanced through the creation of a buffer zone. This can be achieved through private outdoor amenity spaces, landscaping, and changes in grade;
- xv. Exterior Materials Cladding materials shall be high quality and appropriate for the building type proposed and in recognition of the development context in proximity. Vinyl siding, plastic, plywood, concrete block, darkly tinted and mirrored glass and metal siding utilizing exposed fasteners are discouraged;
- xvi. Signage For residential building forms, signage shall be restricted in size and closely related to the principle building entrance and generally placed in a low wall element. Commercial signage should add diversity and interest to retail streets, but not be overwhelming. Signage is to be compatible with the character of the community in

## WESTON 7 Secondary Plan - Draft 1 for Discussion

proximity. Signage guidelines are to be developed by the City. The following signage types are to be prohibited:

- > Backlit sign boxes;
- > On-sidewalk sandwich board signs;
- > Billboards;
- > Revolving signs;
- > Roof signs;
- > Third party signage of any type.
- d) The design of individual buildings and elements of the Pedestrian Realm and Active Transportation Networks will vary throughout WESTON 7, without making impositions of a particular aesthetic. With respect to architectural design, it is the objective of this Plan to:
  - i. Promote and achieve outstanding architecture;
  - ii. Assure that no jarring building interventions that negatively impact the visual harmony of the Area; and
  - iii. Provide sufficient flexibility in considering architectural design proposals to support and accommodate variety, without any strict imposition on building 'style'.

## 4.2.2 Low-Rise Buildings

- a) Building heights for various locations throughout WESTON 7 are identified on **Schedule 3**. Where Low-Rise Buildings are specifically identified as a permitted built form within any designation in this Plan, the maximum building height shall be 3 storeys, or 11 metres in height, whichever is less.
- b) Built forms that are considered to be Low-Rise Buildings include:
  - i. Street, block and stacked townhouse dwellings and apartment dwellings;
  - ii. Buildings with a mixture of uses; and
  - iii. Any other use that is accommodated in a building that is a maximum of 3 storeys, or 11 metres in height, whichever is less.
- c) Low-Rise Buildings shall generally be located on Local Roads. New Low-Rise Buildings that are located adjacent to Arterial Roads, or Collector Roads will be required, wherever possible, to develop in a manner that will minimize direct access to such roads.
- d) The following design policies shall form the basis of an evaluation of Low-Rise Building proposals:
  - i. Orientation Buildings shall be orientated to face the street with setbacks that are compatible with the immediate neighbours;
  - ii. Front Door/Porches The main front door to the building shall be clearly visible from the street. Front porches are encouraged as features that increase the prominence of the front entrance. The elevation of the front door shall be no more than 1.2 metres above grade;
  - iii. Amenity Space Provide outdoor amenity space for dwelling units either individually or in a shared space;
  - iv. Parking Driveways and/or garage doors must not dominate the front façade of the primary building or the view from the street. Structured parking is preferred;
  - v. Building Mass Building mass should be compatible with buildings in the immediate vicinity. The front wall of the building shall have a traditional scale and proportion, with height generally greater than width;

- vi. Interior Side Yard Setbacks Interion side yard setbacks shall be sufficient to allow safe pedestrian access, and for the inclusion of windows, where they exist, or are proposed; and
- vii. Front/Exterior Side Yard Setbacks The front yard set-back shall be a minimum of 4.5 metres parking/access to parking is not required, or a minimum of 6.5 metres where such yard provides parking or access to parking. The front/exterior side yard set-back shall be appropriately landscaped, and compatible with adjacent buildings. A pedestrian path should provide a route from the front door to the sidewalk. Most of the front/exterior side yard should be soft surface, not hard surface/paved.

#### 4.2.3 Mid-Rise Buildings

- a) Building heights for various locations throughout WESTON 7 are identified on **Schedule 3**. Where Mid-Rise Buildings are specifically identified as a permitted use within any designation in this Plan, they shall be a minimum height of 3 storeys or 11 metres in height, whichever is greater. Mid-Rise Buildings shall be a maximum height of 8 storeys, or 27 metres in height, whichever is less.
- b) For a Mid-Rise Building to achieve the identified maximum height on any site, in any designation in this Plan, the City shall be satisfied that that the building is compatible with, and can be sensitively integrated with the surrounding and abutting land uses. The key is the appropriate transition to adjacent residential uses and Low-Rise built forms and the City shall require supporting studies, such as shadow and privacy assessments, and may implement special measures in the Zoning By-law, such as reduced building heights, angular planes, step backs, increased building setbacks, or enhanced landscape buffers to ensure sensitive integration.
- c) Built forms that are considered to be Mid-Rise Buildings include:
  - i. Street, block and stacked townhouses;
  - ii. Apartment buildings;
  - iii. Office buildings; and
  - iv. Mixed-use buildings.
- d) Proposed development for a Mid-Rise Building shall meet the following criteria, to the satisfaction of the City:
  - i. Suitable Site Mid-Rise Buildings should be on a site of suitable size for the proposed development, and provide adequate landscaping, amenity features, buffering, on-site parking and garbage pickup and recycling services. Mid-Rise Buildings shall have frontage onto a Collector or Arterial Road;
  - i. Proximity to Amenities Mid-Rise Buildings should be located in proximity to the Pedestrian Realm Network, public service facilities and other amenities.
  - iii. Parking For all Mid-Rise Buildings, the City shall encourage the use of underground and/or structured parking facilities to accommodate required vehicular and bicycle parking;
  - iv. Podium/base Mid-Rise Buildings should be placed on a podium building which is a maximum of 3 storeys in height, setting the scale of the appropriate street wall height;
  - v. Massing and Setbacks The portion of the building above the podium structure of any Mid-Rise Building shall maintain a floor plate size and massing configuration that permits adequate sky view and minimizes shadow impacts. The portion of the building above the podium structure of any Mid-Rise Building is required to step back a minimum of 3 metres from the podium façade that forms the street wall;
  - vi. Placement and Orientation Mid-Rise Buildings shall be sited to align to streets and open spaces to frame these areas. The minimum separation between slabs and other buildings is 11 metres for the building elements above the podium, and where there are windows; and
  - vii. Front/Exterior Side Yard Setbacks The front yard set-back shall be a minimum of 4.5 metres parking/access to parking is not required, or a minimum of 6.5 metres where such yard provides parking or access to parking. The front/exterior side yard set-back shall be appropriately landscaped, and compatible with adjacent buildings. A pedestrian path

should provide a route from the front door to the sidewalk. Most of the front/exterior side yard should be soft surface, not hard surface/paved.

## 4.2.4 High-Rise Buildings

- a) Building heights for various locations throughout WESTON 7 are identified on **Schedule 3**. Where High-Rise Buildings are specifically identified as a permitted use within any designation in this Plan, they shall be taller than 8 storeys or 27 metres in height, whichever is greater. The maximum heights for High -Rise Buildings in WESTON 7 are subdivided into two categories as follows:
  - i. For locations identified as High-Rise I on **Schedule 3**, the maximum building Height shall be 20 storeys, or 65 metres, whichever is less; and
  - ii. For locations identified as High-Rise II on **Schedule 3**, the maximum building height shall be 32 storeys, or 110 metres, whichever is less.
- b) For a High-Rise Building to achieve the identified maximum height on any site, in any designation in this Plan, the City shall be satisfied that that the building is compatible with, and can be sensitively integrated with the surrounding and abutting land uses. The key is the appropriate transition to adjacent residential uses and Low-Rise or Mid-Rise built forms and the City shall require supporting studies, such as shadow and privacy assessments, and may implement special measures in the Zoning By-law, such as reduced building heights, angular planes, step backs, increased building setbacks, or enhanced landscape buffers to ensure sensitive integration.
- c) Point Towers are generally the preferred form for High-Rise Buildings that are greater than 8 storeys because they have a reduced negative impact on the Pedestrian Realm Network. High-Rise Point Towers are compact, slim buildings with small floor plates often organized around a central elevator core. This form of building minimizes shadowing and visual impacts from the perspective of the pedestrian, and with appropriate separation, can maximize views between buildings and reduce privacy and over-look impacts. Proposed development for a High-Rise Building shall meet the following criteria, to the satisfaction of the City:
  - i. Suitable Site High-Rise Buildings should be on a site of suitable size for the proposed development, and provide adequate landscaping, amenity features, buffering, on-site parking and garbage pickup and recycling services. High-Rise Buildings shall have frontage on a Collector or Arterial Road;
  - ii. Proximity to Amenities High-Rise Buildings should be located in proximity to the Pedestrian Realm Network, public service facilities and other amenities;
  - iii. Parking For all High-Rise Buildings, the City shall require the use of underground and/or structured parking facilities to accommodate required vehicular and bicycle parking;
  - iv. Podium/base High-Rise Buildings should be placed on a podium building which is a maximum of 3 storeys in height, setting the scale of the appropriate street wall;
  - v. Stepbacks The tower portion of the building above the podium structure of any High-Rise Building is required to step back a minimum of 3 metres from the podium façade that forms the street wall, plus an additional 1 metre for every 25 metres above the initial 25 metres of building height;
  - vi. Massing/Floor Plate The tower (the portion of the High-Rise Building above the podium) shall maintain an average gross floor plate size that is no greater than 750 square metres. The maximum dimension of any side of any residential tower shall be 30 metres;
  - vii. Placement and Orientation Where possible and appropriate, the placement of the High-Rise Building should be focused on the corner of two intersecting streets and staggered from adjacent towers. The narrowest width of a tower should be oriented to the primary street frontage;
  - viii. Minimum Separation The minimum separation between residential towers shall be 25 metres. Where a proposed tower cannot provide an on-site setback of 12.5 metres from any interior side lot line, or rear lot line, legal agreements with abutting, affected landowners shall be required to ensure compliance with required tower separation distances; and
  - ix. Front/Exterior Side Yard Setbacks The front yard set-back shall be a minimum of 6.5 metres. The front/exterior side yard set-back shall be appropriately landscaped, and

compatible with adjacent buildings. A pedestrian path should provide a route from the front door to the sidewalk. Most of the front/exterior side yard should be soft surface, not hard surface/paved.

- d) Where a high-rise building satisfies all other policies, but is intended to accommodate office uses, the building may have a floor plate greater than 750 square metres. Proposed development for a High-Rise Office Building shall meet all of the relevant design criteria for a High-Rise Building, with the exception of the following criteria, to the satisfaction of the City:
  - i. Stepbacks The tower portion of the building above the podium structure of any High-Rise Office Building is required to step back a minimum of 6.5 metres from the podium façade that forms the street wall, plus an additional 1.5 metres for every 25 metres above the initial 25 metres of building height;
  - ii. Massing/Floor Plate The average gross floor plate size for an office building tower shall not exceed 1,800 square metres. The maximum dimension of any side of an office building tower shall be 55 metres; and
  - iii. Minimum Separation I The minimum separation between High-Rise Office Buildings towers shall be 15 metres. Where a proposed office tower cannot provide an on-site setback of 7.5 metres from any interior side lot line, or rear lot line, legal agreements with abutting, affected landowners shall be required to ensure compliance with required tower separation distances.

## 5.0 LAND USE DESIGNATIONS

## 5.1 The Low-Rise Residential Designation

#### 5.1.1 Intent

a) Within the Low-Rise Residential designation it is the intent of the City to promote well-designed and attractive low-rise residential dwellings that acts as a transition to residential communities that are adjacent to the boundary of WESTON 7.

#### 5.1.2 Permitted Built Form/Uses

- a) All development within the Low-Rise Residential designation shall be within a Low-Rise Building. The following uses may be permitted on lands within the Low-Rise Residential designation, as shown on **Schedule 1**, subject to the relevant policies of this Plan:
  - i. Residential dwelling units, including apartments and all forms of townhouses;
  - ii. Additional Needs Housing;
  - iii. Live-work Units;
  - iv. Home-Based Businesses;
  - v. Short-term Accommodations; and
  - vi. Day Care Facilities.
- b) In addition to the identified list of permitted uses, uses accessory to any of the identified permitted uses are also permitted.
- c) The list of permitted uses may be further refined through the Zoning By-law to ensure that new development is appropriate in the context of the adjacent and surrounding community.

## 5.1.3 General Development Policies

a) The City may require a Development Concept Plan or a Block Plan be prepared prior to the approval of any development application - Draft Plan of Subdivision/Condominium, or Zoning By-law Amendment - within the Low-Rise Residential designation identified on **Schedule 1**. The determination of whether a Block Plan is required shall be to the satisfaction of the City based on an assessment of the scale of the proposed development, its proximity to other lands expected to be developed and the general complexity of the issues that need to be resolved.

## WESTON 7 Secondary Plan - Draft 1 for Discussion

- b) The following policies provide a framework that promotes best practices in urban design.
- c) Development is encouraged to be developed in conformity with the policies of this Plan and any sustainable development standards adopted by the City.
- d) Building heights are articulated on **Schedule 2**. The actual height of any development will be calculated from established grade to the top of the building, including the mechanical penthouse and any roof ornamentation.
- e) The maximum density for any development on any site or block within the Low-Rise Residential designation shall be a Floor Space Index of 1.5.
- f) Development shall be designated to:
  - i. Create a pedestrian-oriented and highly interconnected street and block pattern, with connections to adjacent communities and to public service facilities and the transit network;
  - ii. Limit development blocks to no more than 180 metres in length. Blocks that are longer than this in length shall include mid-block landscaped pedestrian links of at least 6 metres in width;
  - iii. Provide appropriate transition to/integration among adjacent uses/built forms;
  - iv. Back lotting of any element of the Pedestrian Realm Network shall be avoided; and
  - v. Locate built form and public space to create gateways to the WESTON 7 community.

## 5.2 The Mixed-Use I Designation

#### 5.2.1 Intent

- a) The Mixed-Use I designation as identified on **Schedule 1**, is focused along Regional Road 7 and is expected to be a focus for a range of commercial uses as well as for residential intensification. Development within the Mixed-Use I designation is intended to be transit supportive, as well as to incorporate the active transportation and Pedestrian Realm Network.
- b) It is the intent of this Plan to promote within the Mixed-Use I designation the development of Mid to High-Rise buildings that include opportunities for retail and service commercial uses, as well as a full range of residential, office, recreational, cultural, entertainment and public service uses and facilities. The lands within the Mixed-Use I designation shall include a diverse mixture of retail and service commercial uses, restaurants, cultural, entertainment and recreational land uses at-grade, as well as office uses and a range of apartment dwellings above the first floor.

## 5.2.2 Permitted Built Form/Uses

- a) All permitted uses within the Mixed-Use I designation shall be developed within Mid-Rise and High-Rise Buildings. Permitted uses on lands within the Mixed-Use I designation may include, subject to the relevant policies of this Plan:
  - i. Retail and service commercial uses;
  - ii. Restaurants;
  - iii. Artisan studios and maker spaces;
  - iv. Home-Based Businesses;
  - v. Short-term Accommodations;
  - vi. Hotels, including ancillary uses;
  - vii. Convention/conference facilities;
  - viii. Private clubs;
  - ix. Office uses;
  - x. Institutional uses;

## WESTON 7 Secondary Plan - Draft 1 for Discussion

- xi. Entertainment uses;
- xii. Places of worship;
- xiii. Public service facilities;
- xiv. Day care facilities;
- xv. Residential Apartments, including Additional Needs Housing; and
- xvi. Commercial and/or accessory parking facilities at-grade and/or in structures.
- b) In addition to the identified list of permitted uses within the Mixed-Use I designation, the following uses may also be permitted, subject to the Zoning By-law:
  - Modestly scaled research and development facilities and warehousing facilities, or other low-impact industrial uses in wholly enclosed buildings. No use that is considered noxious due to materials used or produced, or methods or processes employed, that emit pollution from noise, vibration, odours, smoke, dust or any other forms of pollution is permitted;
  - ii. Uses accessory to any of the identified permitted uses; and,
  - iii. Pop-up uses and activities. The City shall establish policies and procedures to facilitate and regulate the establishment of pop-up uses and activities.
- c) The list of permitted uses may be further refined in the Zoning By-law to ensure that new development is appropriate in the context of the adjacent and surrounding community in terms of the size, type, and/or phasing of uses.

#### 5.2.3 General Development Policies

- a) Buildings and sites throughout the Mixed-Use I designation may develop as individual sites or as comprehensively planned complexes. Comprehensive planning will promote a unified approach to common issues such as urban design, traffic impact and access and stormwater management. Larger sites, or proximal sites, or multiple vacant, or underutilized sites may be required to prepare a Development Concept Plan or a Block Plan as identified in this Plan to support development, to the satisfaction of the City.
- b) Stand-alone, non-residential buildings are permitted within the Mixed-Use I designation. Stand-alone residential buildings are prohibited. All development applications within the Mixed-Use I designation shall include a minimum of 20% of its Gross Floor Area as non-residential land uses.
- c) Where residential development is proposed, it is a requirement of this Plan that no dwelling units be permitted at-grade and a minimum of 75% of the at-grade Gross Floor Area be occupied by non-residential uses, to the satisfaction of the City.
- d) The design of buildings shall enhance the quality of the Pedestrian Realm Network by including transparent frontages, the articulation of facades and the use of quality materials at the street level. Development in the Mixed Use I designation shall enhance the quality of the pedestrian environment by:
  - i. Requiring articulated façades using quality materials and with window displays or outdoor patios that contribute to a pedestrian friendly street environment and shall provide a high activity use at-grade, such as retail stores and restaurants; and
  - ii. Incorporating wayfinding signage to direct residents and visitors to shops, services and attractions.
- e) An array of institutional, cultural, entertainment and recreational uses, as well as public service facilities are encouraged at-grade in the Mixed Use I designation. Where these uses and facilities are proposed for sites within the primary frontage along Enhanced Streetscapes identified on **Schedule 3**, development will be designed in a manner that minimizes the loss of street and sidewalk frontage for retail, service commercial and restaurant purposes.
- f) Building heights are articulated on **Schedule 2**. In addition to the policies for Mid-Rise and High-Rise Buildings in this Plan, the minimum building height shall be 3 storeys, or 11 metres, whatever is greater. In addition, all development shall incorporate a minimum floor to ceiling height of the ground floor of 4.25 metres. The actual height of any development will be

## WESTON 7 Secondary Plan - Draft 1 for Discussion

calculated from established grade to the top of the building, including the mechanical penthouse and any roof ornamentation.

- g) The maximum density of any development on any site or block within the Mixed Use I designation shall be:
  - i. For development that is identified for Mid-Rise Buildings on Schedule 2 a Floor Space Index of 3.75;
  - ii For development that is identified for High-Rise I Buildings on Schedule 2 a Floor Space Index of 6.0; and
  - ii For development that is identified for High-Rise II Buildings on Schedule 2 a Floor Space Index of 7.5.
- h) Notwithstanding the height or density limits specifically established in this Plan, the actual maximum identified building height or density for any new development may only be achieved subject to an analysis of the following performance criteria:
  - i. Building height for any development that includes a Mid-Rise Building, or any form of High-Rise Building shall be considered on the basis of the surrounding existing and planned development context. A combination of building setbacks, step backs, height restrictions, angular planes, façade articulation, enhanced landscape treatments, tree planting and/or fencing will ensure an appropriate street frontage relationship, and an appropriate relationship with other existing and approved development; and
  - ii. Taller building elements shall not create any undue, adverse impact on adjacent properties.
- i) The City shall encourage compatible development, redevelopment and rehabilitation throughout the Mixed-Use I designation by supporting development applications that conform to the policies of this Plan, the Zoning By-law and are consistent with any other applicable Design Guideline, Master Plan or Strategy adopted by the City. Further, the Site Plan Control policies of this Plan shall apply to all development applications in the Mixed-Use I designation.
- j) Where a property within the Mixed-Use I designation abuts the Low-Rise Residential designation, appropriate mechanisms shall be established in the Zoning By-law to ensure compatibility, sensitive integration and an appropriate transition to those abutting properties. Mechanisms may include a reduction in the permitted building height, the implementation of enhanced building setbacks, the requirement for landscape planting strips, shadow assessments, the imposition of a building step back, and/or the imposition of an angular plane.

## 5.3 The Mixed-Use II Designation

## 5.3.1 Intent

- a) It is envisioned that the Mixed-Use II designation, as identified on **Schedule 1**, will develop at transit supportive intensities, where new businesses and residents in will have access to nearby jobs and services and will be connected to the active transportation and Pedestrian Realm Networks.
- b) It is the intent of this Plan to promote within the Mixed-Use II designation the development of Mid to High-Rise buildings that include opportunities for retail and service commercial uses, as well as a full range of residential, office, recreational, cultural, entertainment and public service uses and facilities. The lands within the Mixed-Use II designation are expected to include a diverse mixture of retail and service commercial uses, restaurants, cultural, entertainment and recreational land uses at-grade, as well as office uses and a range of apartment dwellings above the first floor.

#### 5.3.2 Permitted Built Form/Uses

- a) All permitted uses within the Mixed-Use II designation shall be developed within Mid-Rise and High-Rise Buildings. Permitted uses on lands within the Mixed-Use II designation, may include, subject to the relevant policies of this Plan:
  - i. Retail and service commercial uses;
  - ii. Restaurants;

## WESTON 7 Secondary Plan - Draft 1 for Discussion

- iii. Artisan studios and maker spaces;
- iv. Home-Based Businesses;
- v. Short-term Accommodations;
- vi. Hotels, including ancillary uses;
- vii. Convention/conference facilities;
- viii. Private clubs;
- ix. Office uses;
- x. Institutional uses;
- xi. Entertainment uses;
- xii. Places of worship;
- xiii. Public service facilities;
- xiv. Day care facilities;
- xv. Residential Apartments, including Additional Needs Housing; and
- xvi. Commercial and/or accessory parking facilities at-grade and/or in structures.
- b) In addition to the identified list of permitted uses within the Mixed-Use iI designation, the following uses may also be permitted, subject to the Zoning By-law:
  - i. Modestly scaled research and development facilities and warehousing facilities, or other low-impact industrial uses in wholly enclosed buildings. No use that is considered noxious due to materials used or produced, or methods or processes employed, that emit pollution from noise, vibration, odours, smoke, dust or any other forms of pollution is permitted;
  - ii. Uses accessory to any of the identified permitted uses; and
  - iii. Pop-up uses and activities. The City shall establish policies and procedures to facilitate and regulate the establishment of pop-up uses and activities.
- c) The list of permitted uses may be further refined in the Zoning By-law to ensure that new development is appropriate in the context of the adjacent and surrounding community in terms of the size, type, and/or phasing of uses.

## 5.3.3 General Development Policies

- a) Buildings and sites throughout the Mixed-Use II designation may develop as individual sites or as comprehensively planned complexes. Comprehensive planning will promote a unified approach to common issues such as urban design, traffic impact and access and stormwater management. Larger sites may be required to prepare a Development Concept Plan or a Block Pan to support development, to the satisfaction of the City.
- b) Stand-alone, non-residential buildings are permitted within the Mixed-Use II designation. Stand-alone residential buildings are prohibited. All development applications within the Mixed-Use II designation shall include a minimum of 15% of its Gross Floor Area as non-residential land uses.
- c) The design of buildings shall enhance the quality of the Pedestrian Realm Network by including transparent frontages, the articulation of facades and the use of quality materials at the street level.
- d) Building heights are articulated on **Schedule 2**. In addition to the policies for Mid-Rise and High-Rise Buildings in this Plan, the minimum building height shall be 3 storeys, or 11 metres, whichever is greater. The actual height of any development will be calculated from established grade to the top of the building, including the mechanical penthouse and any roof ornamentation.

## WESTON 7 Secondary Plan - Draft 1 for Discussion

- e) The maximum density of any development on any site or block within the Mixed Use I designation shall be:
  - i. For development that is identified for Mid-Rise Buildings on Schedule 2 a Floor Space Index of 3.75;
  - ii For development that is identified for High-Rise I Buildings on Schedule 2 a Floor Space Index of 6.0; and
  - ii For development that is identified for High-Rise II Buildings on Schedule 2 a Floor Space Index of 7.5.
- f) Notwithstanding the height or density limits specifically established in this Plan, the actual maximum identified building height or density for any new development may only be achieved subject to an analysis of the following performance criteria:
  - Building height for any development that includes a Mid-Rise Building, or any form of High-Rise Building shall be considered on the basis of the surrounding existing and planned development context. A combination of building setbacks, step backs, height restrictions, angular planes, façade articulation, enhanced landscape treatments, tree planting and/or fencing will ensure an appropriate street frontage relationship, and an appropriate relationship with other existing and approved development; and
  - ii. Taller building elements shall not create any undue, adverse impact on adjacent properties.
- g) The City shall encourage compatible development, redevelopment and rehabilitation throughout the Mixed-Use II designation by supporting development applications that conform to the policies of this Plan, the Zoning By-law and are consistent with any other applicable Design Guideline, Master Plan or Strategy adopted by the City. Further, the Site Plan Control policies of this Plan shall apply to all development applications in the Mixed-Use II designation.
- h) Where a property within the Mixed-Use II designation abuts the Low-Rise Residential designation, appropriate mechanisms shall be established in the Zoning By-law to ensure compatibility, sensitive integration and an appropriate transition to those abutting properties. Mechanisms may include a reduction in the permitted building height, the implementation of enhanced building setbacks, the requirement for landscape planting strips, shadow assessments, the imposition of a building step back, and/or the imposition of an angular plane.

## 6.0 THE PEDESTRIAN REALM NETWORK

## 6.1 Defining The Pedestrian Realm Network

- a) The Pedestrian Realm Network, identified on **Schedule 3**, in WESTON 7 shall be comprised of various and diverse components, including Urban Parks, Courtyards and Connecting Links and Streetscapes. All of the components play vital roles in animating WESTON 7. The components included within the Pedestrian Realm Network are significant contributions to the provision of recreational opportunities and for social activity. Specific planning, design and maintenance considerations are required to ensure the vitality and longevity of these spaces.
- b) All development shall be required to make contributions to the Pedestrian Realm Network, and all Development Sites greater than 1,500 square metres in size shall make a land contribution on Site.
- c) The various elements of the Pedestrian Realm Network include:
  - i. Urban Park Spaces;
  - ii. Connecting Links and Courtyards; and
  - iii. Streetscapes.

Each element of the Pedestrian Realm Network must be considered in concert with one another and within the context of the evolving WESTON 7 community. A comprehensive understanding of how these spaces work together and complement each other, and their adjacent uses, will lead to a more connected, accessible and logical network of pedestrian spaces throughout the WESTON 7. Moving people in to, out of and through the community easily and safely, and providing a variety of spaces for socializing, special events and recreation, is a priority of this

Plan. The Pedestrian Realm Network works seamlessly with the Active Transportation Network.

d) It shall be the responsibility of the City to ensure appropriate maintenance and, where necessary, the planting of the tree canopy throughout WESTON 7. A healthy and sustainable tree canopy is a fundamental element of the character of WESTON 7. Enhanced maintenance protocols will be established to ensure the ongoing success of these key Pedestrian Realm Network assets.

#### 6.2 Urban Park Spaces

#### 6.2.1 Intent

- a) A key component of the Pedestrian Realm Network is the Urban Park System. The key components of the Urban Park System are identified on **Schedule 3**. It is the intent of this Plan to ensure that the City actively seeks out opportunities to assemble the full range of Urban Park Spaces, including larger parcels of land acceptable for a range of recreational programming within WESTON 7.
- b) A comprehensive understanding of how these Urban Park Spaces work together and complement each other, and integrate with adjacent buildings, will lead to a more connected, accessible and logical Pedestrian Realm Network and associated Active Transportation Network. Moving people through WESTON 7 easily and safely, and providing a variety of spaces for socializing, special events and recreation is a priority.
- c) The Urban Park Space hierarchy appropriate for WESTON 7 is comprised of the following components:
  - Urban Squares The locations for the Urban Squares are identified symbolically on Schedule 1. On Schedule 3 these location, configuration and sizes of the Urban Squares are articulated conceptually;
  - ii. Sliver Parks/Promenades Sliver Parks/Promenades are identified conceptually on Schedule 3; and
  - ii. Pocket Parks Pocket Parks are not identified on the Schedules to this Plan to provide the flexibility to consider these important elements of the Pedestrian Realm Network on a site specific basis.
- d) All of these Urban Park Space elements will play vital roles in animating WESTON 7. Specific planning, design and maintenance considerations are required to ensure the long-term vitality and longevity of these Urban Park Spaces. Adjustments to the location, configuration and sizes of the elements identified on **Schedule 3** can be made through the development application process without an Amendment to this Plan, subject to the City being satisfied that the Pedestrian Realm Network is being achieved.

## 6.2.2 Policies for Urban Park Spaces

- a) The following policies apply to all Urban Park Spaces in WESTON 7. All Urban Parks Spaces will:
  - i. Be safe, secure and accessible to the public for a minimum of 14 hours per day, unless otherwise established through required legal agreements. Urban Parks will include adequate signage that indicates when it is open and accessible to the public;
  - ii. Be well maintained. Comprehensive maintenance schedules will be developed for all Park Spaces, including existing and new, to ensure safe, accessible and healthy landscapes;
  - iii. Prioritize pedestrian comfort. Access to sunlight and protection from wind and other elements will be considered to support year-round use of the Park. Pedestrian amenities, such as backed seating, tables, washrooms, water fountains and waste receptacles shall be of a high quality and readily available within all Urban Parks;
  - iv. Be designed to the highest standards. Top quality building materials, informed planting choices and environmental sustainability are priorities in the design of all Urban Parks;
  - v. Include opportunities for Public Art. Public Art contributions shall be acquired/secured through Section 37 of the *Planning Act*; and

- vi. Be appropriately linked with other elements of the Pedestrian Realm Network and the Active Transportation Network.
- b) Urban Squares, which are the largest element of the Urban Park Spaces anticipated within WESTON 7, are to be distributed within each of the four Quadrants, as conceptually identified on **Schedule 3**, and generally in accordance with **Table 2** below:

Table 2: Urban Squares - Distribution by Quadrant

	Gross Land Area (ha)	Dedicated Urban Squares	Percent of Gross Land Area	Minimum Size of an Urban Square	Minimum Number of Urban Squares
Northwest Quadrant	30 ha	1.7 ha	5.7%	0.5 ha	3 Urban Squares
Southwest Quadrant	15 ha	1.6 ha	10.7%	o.8 ha	2 Urban Squares
Northeast Quadrant	24 ha	1.9 ha	7.9%	o.5 ha	3 Urban Squares
Southeast Quadrant	35 ha	2.3 ha	6.6%	o.6 ha	3 Urban Squares
TOTALS	104 ha	7.5 ha	7.2%		11 Urban Squares

- c) The following policies apply to Urban Squares in addition to the policies for all Urban Park Spaces:
  - i. Urban Squares are pedestrian spaces that accommodate socializing in a dense urban area. An Urban Square in WESTON 7 is defined as a park space that is a minimum of 0.5 hectares in size (5,000 square metres);
  - ii. It is not acceptable to place garbage storage facilities, loading docks or utilities in or directly adjacent to Urban Squares;
  - iii. Urban Squares shall be designed in a manner that is consistent with the following additional criteria:
    - > Have a minimum frontage on a public street of at least 40 percent of its depth. It is encouraged to have multiple public street frontages;
    - > Include high quality, barrier free programmable space that can accommodate the needs of Park users, and facilitate socializing, special events and recreation;
    - > Achieve a minimum of 40 percent tree canopy cover by the end of the 10th year after it is developed. Trees, shrubs and groundcovers will be included in the landscape design to achieve this objective;
    - > Adjacent built form shall have abutting active frontages; and
    - > Shall include facilities shall include seating and a full furniture program, including lighting, opportunities for outdoor cafés and restaurants and facilities that promote a passive, relaxing atmosphere.
- d) Sliver Parks/Promenades are conceptually identified on **Schedule 3**. The following policies apply to Sliver Parks/Promenades, in addition to the policies for all Urban Park Spaces:
  - i. Sliver Parks/Promenades are elements of the Pedestrian Realm Network that add to the width of the public sidewalk system, and create plazas or forecourts between the face of the adjacent building and the street. Sliver Parks are smaller in scale in terms of their width generally less than 5 metres in additional width, and Promenades are substantial additions to the adjacent sidewalk typically greater than 5 metres of additional width;
  - ii. Sliver Parks/Promenades shall be designed in a manner that is consistent with the following additional criteria:
    - > Shall require that adjacent built form have primary and active frontages facing the Sliver Park;
    - > Shall be primarily hard surfaced, with limited planting and soft surface elements; and
    - Shall be flexible to accommodate spill out retail space, and/or outdoor cafés and restaurants.
- e) Pocket Parks are not identified on **Schedule 3**. The following policies apply to Pocket Parks, in addition to the policies for all Urban Park Spaces:

- i. Pocket Parks are small scaled components of the Pedestrian Realm Network. They are expected to be less than 1,000 square metres in size, but generally greater than 75 square metres:
- ii. Pocket Parks shall be designed in a manner that is consistent with the following additional criteria:
  - > Shall have frontage on a public street of a minimum of 7.5 metres;
  - > Shall require that adjacent built form have primary and active frontages facing the Pocket Park, where appropriate;
  - > Shall be primarily hard surfaced, with limited soft surface elements and water features; and
  - > Shall include facilities shall include seating and a full furniture program, including lighting, opportunities for outdoor cafés and restaurants and facilities that promote a passive, relaxing atmosphere.

## 6.3 Connecting Links and Courtyards

## 6.3.1 Intent

- a) Connecting Links and Courtyards are key components of the Pedestrian Realm Network that promote the success and image of an area as a high quality and pedestrian oriented mixed-use centre. The City, in cooperation with the development community, must aggressively leverage this unique quality and identity by promoting a fine-grained network of Connecting Links and Courtyards lined with small stores, restaurants and outdoor cafés.
- b) It is the intent of this Plan that Connecting Links and Courtyards shall be accessible and inviting to pedestrians of all abilities, and of a size appropriate to the scale of adjacent development. They provide valuable opportunities to improve functional and visual connections between the public sidewalk system and the other components of the Pedestrian Realm Network. They will play an important role in the quality of the Pedestrian Realm Network throughout WESTON 7, creating a logical wayfinding system, and assist in the establishment of a more beautiful and inviting place.
- c) Connecting Links and Courtyards are defined as follows:
  - i. Connecting Links are outdoor walkways through a development site, connecting two streets together. They promote a high standard of quality and pedestrian comfort, and can be publicly or privately owned. These spaces should contribute to the logical wayfinding system and help to establish a network of publicly accessible spaces within WESTON 7; and
  - ii. Courtyards are interior or exterior spaces that are surrounded by buildings, but with access to the nearby Pedestrian Public Network. They promote a high standard of quality and pedestrian comfort, and can be publicly or privately owned. These spaces should contribute to the logical wayfinding system within WESTON 7.
- d) Robust urban districts typically include an array of small, intimate laneways that weave in, out, behind and in between buildings. These indoor and outdoor Connecting Links, which include Courtyards, are sometimes public, and often privately owned and publicly accessible. Although they all enable pedestrians to travel through an area quickly and easily, many are destinations unto themselves with outdoor seating, restaurant and retail frontages and unique Public Art.

## 6.3.2 Policies for Connecting Links and Courtyards

- a) This Plan identifies a number of potential Connecting Links and Courtyards on **Schedule 3.** However, this Plan does not preclude additional or alternative locations for this to occur. The provision of publicly accessible Connecting Links and Courtyards is to be highly encouraged on individual sites throughout WESTON 7.
- b) A Connecting Link and/or Courtyard may be publicly owned, or privately owned and publicly accessible. The following policies shall apply:
  - i. Can be outdoor or indoor;

## WESTON 7 Secondary Plan - Draft 1 for Discussion

- ii. Will be safe, secure and accessible and shall include appropriate lighting;
- iii. Shall be provided in high pedestrian volume areas, for ease of movement as well as the creation of unique urban spaces. Width should take into account scale of adjacent buildings. Connecting Links will be a minimum of width of 6 metres;
- iv. Shall include several egress opportunities to the public sidewalk system;
- v. Will be located between pedestrian destinations and may become destinations themselves;
- vi. Shall include opportunities for retail along their length, or alternately a green soft landscape treatment with plantings, furnishings and lighting;
- vii. Shall be designed to the highest standards. Top quality building materials, informed planting choices and environmental sustainability are priorities in the design of new Connecting Links and Courtyards;
- viii. Facilities shall include seating and a full furniture program, including lighting, opportunities for outdoor cafés and restaurants, facilities that promote a passive, relaxing atmosphere, water features and Public Art;
- ix. Shall include comprehensive maintenance schedules to ensure safe, accessible and healthy spaces; and
- x. Shall be open to the public for a minimum of 14 hours per day.

#### 6.4 Streetscapes

#### 6.4.1 Intent

- a) Streetscapes in WESTON 7 comprise a significant element of the Pedestrian Realm Network and associated Active Transportation Network which solidifies their importance as a defining feature of WESTON 7. Streets and lanes can be engaging and safe outdoor places with beautiful trees and plants, seating, shade and Public Art for everyone to enjoy.
- b) WESTON 7 is expected to accommodate a wide variety of pavement widths and street rightsof-way, which requires a flexible approach to Streetscapes, including expanded Pedestrian Realm Network elements, trees/planting programs, street furniture and lighting. Inherent to this design flexibility, programming strategies are also a key element of street life activation.
- c) It is the intent of this Plan:
  - i. That the design and maintenance of the range of Streetscapes in WESTON 7 must reflect its high quality character; and,
  - ii. To create an enhanced Pedestrian Realm Network and support pedestrian movement and other forms of active transportation by expanding the sidewalk width, and employing mid-block access, well designed promenades and intersections and potential new Connecting Links and Courtyards.
- d) How built form interfaces with the Streetscape is important to animating the street and creating a safe, welcoming environment for pedestrians and cyclists. This crucial interface of Streetscape and built form is dependent upon the scale of the buildings, the width and function of the street and the size of the building setbacks. Active frontages generally correspond to existing at-grade uses, and the level of animation also de ne the type of Streetscape that is appropriate. On **Schedule 3**, two Street Character Types are defined according to existing or anticipated levels of pedestrian and vehicular traffic and adjacent land uses and built form:
  - i. Enhanced Urban Streetscape; and
  - ii. Typical Urban Streetscape.

## 6.4.2 Policies for All Streetscapes

a) All streets within WESTON 7 are to be defined by their attractive, tree-lined open space character and by their emphasis on environmental quality. Streetscape design will place an emphasis on creating comfortable and convenient facilities for pedestrians and cyclists, and

they may also incorporate transit routes. The following design policies apply to all the various Street Character Types:

- i. All Streets will be safe, accessible, secure and shall implement the relevant policies of the Ontarians with Disabilities Act. All streets shall include sidewalks on both sides of the street;
- ii. Street furnishings, plantings, materials, and techniques must be consistent in physical form and spacing and be of the highest quality. Pattern and repetition are essential to imprint a recognizable sense of place;
- iii. The design of streetscapes shall create defined and continuous zones for planting, street furnishings, utilities and pedestrian, cyclist and vehicular traffic; and
- iv. The City-Wide Streetscape Implementation Manual level of service to guide the design of all new streets in WESTON 7. Generally, all streets will be built with pedestrian zones and cycle tracks on both sides, street trees and vehicular and pedestrian scale lighting. Pedestrian zones include sidewalks and other hardscaping. In addition, all Streetscapes within WESTON 7 shall:
  - > Be designed using sustainable infrastructure innovations;
  - > Incorporate pathways and sidewalk space for cyclists and pedestrians; and
  - > Include street trees and create opportunities for environmental cover, such as shrubs, ground cover, and other plants in addition to street trees to enhance the Pedestrian Realm Network.
- b) Enhanced Streetscapes are identified on **Schedule 3** where non-residential land uses are required at-grade. The built form shall engage with both the vehicular and pedestrian traffic. The extension of display windows, transparency to the second floor level, and appropriately scaled signage, will all respond well to the significant vehicular functions of these streets. Moreover, significant amounts of transparency and canopy coverings will support the pedestrian experience. If outdoor cafés are provided, they should be setback, elevated or bounded by landscaping treatment to mitigate noise and air quality from the high levels of vehicular traffic.
- c) On Typical Urban Streetscapes, active, non-residential land uses are permitted and encouraged at-grade. A positive pedestrian experience will rely on the effectiveness of the streetscaping treatment. The built form shall incorporate landscaping treatment to enliven otherwise neutral building edges.

### 7.0 TRANSPORTATION, SERVICE INFRASTRUCTURE + UTILITIES

### 7.1 A Multi-Modal Transportation System

### 7.1.1 Intent

- a) It is the intent of this Plan to:
  - i. Maintain a safe, multi-modal, and integrated Transportation System, including an Active Transportation facilities, that permits the safe and efficient movement of people and goods within WESTON 7 and beyond;
  - iii. Enhance the Region's and City's transit system by ensuring that transit routes are connected to the Pedestrian Realm and Active Transportation Networks, Public Service Facilities, and that transit is frequent and reliable enough to serve the needs of WESTON 7 and beyond; and
  - iv. Create and enhance a connected Active Transportation Network that is fully integrated with the Pedestrian Realm Network that serves WESTON 7's anticipated population and business community, and to foster a seamless, multi-modal community where daily travel does not rely primarily on the use of a private automobile.
- b) The multi-modal Transportation System in WESTON 7, as depicted on **Schedule 4**, consists of two equally important elements: the Road Network and the Active Transportation Network. The Transportation System serves as the framework on which to provide for travel by all modes, with a focus on, but not limited to, walking, cycling, emerging mobility opportunities and transit.

### **City of Vaughan**

### WESTON 7 Secondary Plan - Draft 1 for Discussion

- c) The Transportation System is delineated on **Schedule 4**. It is premised on the pattern of development and increases in traffic volumes anticipated within WESTON 7 over time. All development, including all public works related to the Transportation System, shall conform with the relevant policies of the VOP 2010 and this Plan. This Plan provides a broad based policy framework with respect to:
  - i. The Active Transportation Network;
  - ii. The Road Network;
  - iii. Public transit;
  - iv. Parking; and
  - v. Transportation Demand Management.

### 7.1.2 The Active Transportation Network

- a) The intent of the Active Transportation Network is to provide enhanced connectivity to maximize access to, from and within WESTON 7. The Active Transportation Network is planned to provide a fine-grained and highly connected network, intended to allow Active Transportation options and to have the same or shorter travel times than automobiles.
- b) The Active Transportation Network is fundamentally connected to the Pedestrian Ream Network identified on **Schedule 3** and includes sidewalks and cycle tracks (vertically-separated cycling facilities) on both sides of every road, as well as the Active Transportation Links identified conceptually on **Schedule 4**.
- c) The Active Transportation Network must be safe and comfortable in support of the City's Pedestrian and Bicycle Master Plan. This will ensure the greatest amount of encouragement for travelers in WESTON 7 to travel by means other than the private automobile. The Active Transportation Network shall be designed to:
  - i. Provide comfortable, pedestrian-friendly and cycling-friendly environments which may include shade trees, street furniture, parking for bicycles, lighting and signed and safe street crossings and other traffic controls;
  - ii. Where possible and applicable, connect to Active Transportation Networks in communities adjacent to WESTON 7 to create a continuous network;
  - iii. Minimize road crossings and, where viable, provide pedestrian overpasses/underpasses constructed where the Active Transportation Network intersects with major roads;
  - iv. Include sidewalks with sufficient width to accommodate accessible and comfortable pedestrian flows, and personal mobility devices;
  - v. Minimize hazard and conflict exposures through the provision of adequate lighting, signage and wayfinding as well as the management of vehicle speeds where on-road facilities are provided;
  - vi. Incorporate changes in elevation and direction, however, steep grades should be avoided; and
  - vii. Incorporate suitable travel surfaces appropriate for the intended type of traffic and be of a material that requires little maintenance.
- d) Active Transportation Links shall have a minimum right-of-way width of 7.5 metres. However, the actual location and design of the identified Active Transportation Links will be determined by the City through the development approval process.
- e) The City may adjust the location and/or alignment of the Active Transportation Links identified on **Schedule 4**, to accommodate the actual on-ground route, and to respond to new opportunities and/or constraints that arise from time-to-time, without the need for an Amendment to this Plan.

### 7.1.3 The Road Network

a) The planned Road Network is intended to establish the pattern of development Blocks within WESTON 7. That pattern is expected to be fine-grained with most development blocks having

a maxim permitted frontage on a public road of approximately 180 metres. Where a development block exceeds 180 metres on any public road, it shall be provided with a midblock Active Transportation Link, as identified conceptually on **Schedule 4**.

- b) The planned Road Network identified on **Schedule 4** shall have minimum rights-of-way as follows:
  - i. Regional Road 7 A Regional Rapid Transit Corridor The right-of-way width and design of Regional Road 7 shall comply with the requirements of the Region of York;
  - ii. Weston Road A Major Arterial Road The right-of-way width and design of Weston Road shall comply with the relevant policies of the VOP 2010;
  - iii. Collector Roads Collector Roads shall have a minimum right-of-way width of 26 metres. Collector Roads shall have sidewalks and cycle tracks on both sides of the Road. They shall include 2 travel lanes (1 in each direction) and a centre turn lane, where necessary;
  - iv. Local Roads Local Roads shall have a minimum right-of-way width of 20 metres. Local Roads where parking is to be provided on one side of the road shall have a minimum right-of-way width of 22 metres. Local Roads and Local Roads with Parking shall have sidewalks and cycle tracks on both sides of the Road. They shall have 2 travel lanes (1 in each direction); and
  - v. Laneways Laneways shall have a minimum right-of-way width of 10 metres.
- c) The Road Network provides connectivity within, as well as to and from WESTON 7. Collector and Local Roads form the internal road network, with Local Roads primarily connecting to development and Collector Roads primarily connecting to Regional Road 7 and Weston Road.
- d) The Road Network within WESTON 7 should be designed to an appropriate speed limit to minimize the potential for motorist speeding. Speed limits should be reviewed in the context of the City's Speed Limit Policy to encourage lower speed limits on streets, wherever technically justified, to increase safety for vulnerable road users.
- e) Priority will be placed on providing safe and comfortably designed spaces for pedestrians and cyclists, with streetscapes that encourage users to walk or bicycle. Street design may be modified to ensure good architectural design can be achieved, while maximizing connectivity for pedestrians and cyclists.
- f) The number, type, and design of permitted entrances shall protect the existing, or planned function of the road. Development abutting Collector and Local Roads shall consolidate vehicular accesses wherever possible to minimize conflicts with the Pedestrian Realm and Active Transportation Networks and to limit impacts on traffic flow.
- g) Vehicular access to development for parking, servicing and pick-up/drop-off shall be provided from local streets unless technically unfeasible. Shared private driveways will provide vehicular and servicing access to development blocks and shall be coordinated within the blocks to give access to multiple buildings. Shared private driveways will be designed to meet technical standards of the City and enhance pedestrian safety through providing adequate lighting, connecting with a street at both ends, and providing sufficient landscaping to buffer from outdoor amenity areas.
- h) Entrances on to the public road network shall comply with the standards established by the City, the Region, or the Province. All new entrances on to the public road network shall require the approval of the agency having jurisdiction. Changes in land use, or the density of development may also require the approval of the agency having jurisdiction.

### 7.1.4 Colossus Drive Corridor Protection Area

a) Schedule 4 identifies the Colossus Drive Corridor Protection Area. The intent of this delineation is to preclude the consideration of any application for development until such time as a future Environmental Assessment has identified and defined an appropriate corridor for the required Colossus Drive Extension that connects WESTON 7 with the VMC, over Highway 400.

### 7.1.5 Public Transit

a) WESTON 7 is well served by local and Regional. This Plan encourages the use of transit by connecting patrons and residents with transit services through the accommodation of local transit service and the Pedestrian Realm and Active Transportation Networks. The provision of high-quality walking and cycling facilities is encouraged to further increase the potential

catchment area of transit services within WESTON 7.

b) Vaughan is committed to working with the relevant transit agencies, especially York Region Transit, to support the transit service improvements required to ensure the success of WESTON 7. In addition, as part of the development approval process, the City will ensure that lands are secured where appropriate for transit facilities.

### 7.1.6 Parking, Access and Service Facilities

- a) It is the intent of this Plan to minimize the amount of surface automobile parking in WESTON 7 in order to realize the intensity of built-form anticipated by this Plan. In accordance with the relevant policies of the VOP 2010, vehicle parking will be managed to minimize adverse impacts including environmental and visual impacts.
- b) Adequate parking, loading and garbage collection/storage facilities for all permitted land uses shall be provided on-site. Parking facilities for Low-Rise Buildings are encouraged to be in structure. Parking facilities for Mid-Rise and High-Rise Buildings shall be primarily accommodated in structure and, where possible, so should loading and garbage collection areas.
- c) It is recognized that surface parking may be provided for development in the Low-Rise Residential designation, or on an interim basis in the early phases of new development in other designations. It is a requirement of this Plan that all applications for development demonstrate the transition to an end state scenario where buildings, rather than parking, become the predominant feature of the streetscape.

Where surface parking currently exists or is proposed as part of an initial phase of development, a phasing plan shall demonstrate how such parking will be eventually minimized. Surface automobile parking facilities shall be designed in a manner which does not impede the active transportation components of the transportation network.

Where provided, the design of surface parking shall consider:

- i. Planting strips and landscaped traffic islands, medians, or bump-outs shall also be provided within lots to break up the expanse of hard surface; and
- ii. Pedestrian-scaled lighting, walkways, landscaping, and signage to enhance pedestrian safety, movement and comfort through parking lots to the adjacent sidewalks.
- d) The majority of parking, other than short-term surface parking (taxi, delivery, pick-up and dropoff), for any Mid-Rise or High-Rise Building shall be primarily provided in underground, or in above-ground parking structures. Parking structures shall:
  - ii. Have well designed facades which appear as a fenestrated building, with well-articulated openings and high-quality materials;
  - iii. Have entrances off of public or private roads and be integrated with the design of the building; and
  - iv. Have pedestrian entrances to integrated parking structures which are easily identified, well-lit and designed with consideration for CPTED principles.
- e) Access to parking/loading facilities that are within buildings shall be designed to accommodate trade vehicles, moving vans, garbage trucks and delivery vehicles. In general, loading, garbage collection and parking areas should not be located where they are perceived from the Streetscape and should be hidden from view. Where possible, access to parking, loading and garbage collection areas should be located on the road with the least pedestrian traffic.
- f) Where above-ground parking structures front onto a public or private road or element of the Pedestrian Realm Network, active ground floor uses are encouraged to provide attractive facades, animate the streetscape and enhance pedestrian and cyclist safety.

The above-ground structure should incorporate minimum 4.25 m floor to floor height requirements for future conversion of the at-grade parking level to active, non-residential land uses. Parking within above-ground structures shall be screened from view at the sidewalk level. The street and park frontage wall where an active use is not provided for, shall be enhanced by architectural detailing such as architectural panels and display windows.

g) Bicycle parking, carpool and carshare parking should be prioritized and located in convenient and accessible locations in proximity to main entrance points or destinations.

- h) Service and loading facilities, including garbage storage, shall be enclosed within a building for all Mid-Rise and High-Rise Buildings and in all cases shall be accessed from a Local Road. Where loading and servicing is visible at the rear or side of a building, it shall be screened by the main building, landscape treatment or other screening. Underground loading and service areas shall be encouraged.
- i) The City may consider permitting parking, including access to parking, under Local Roads or under the elements of the Pedestrian Realm and Active Transportation Networks provided the purpose, function and character of these facilities is not materially or qualitatively compromised, and subject to the City's design and construction requirements and a strata title agreement with conditions established to the satisfaction of the City.
- j) Where a development cannot provide off-street parking on its own site, the City may permit the provision of the required parking spaces on an alternative site, provided that the alternative site is within convenient walking distance (200 metres) of the proposed development, and the developer enters into an agreement with the City to ensure the continued availability of the alternative site as a parking area.
- k) The provision of automobile parking shall be encouraged to be minimized, and will include the establishment of minimum and maximum parking standards, in accordance with the relevant provisions of the VOP 2010 and the City's Zoning By-law. If through the development approval process relief from either the minimum or maximum parking rates is sought, the proposed rates must be justified by a Parking Study, submitted in association with a Travel Demand Management Plan. Further, and where appropriate, the City may accept cash-in-lieu of parking as an alternative to providing any required parking. Where cash-in-lieu of parking is accepted, the funds generated shall be used to provide additional public parking or the aesthetic and/or functional improvement of existing public parking areas within the Downtown Core Designation.
- I) The City shall monitor the need for public parking in WESTON 7 and may prepare a public parking strategy that addresses, among other matters, the role of a municipal parking authority in accordance with the relevant policies of the VOP 2010.
- m) Both short-term street-level bike parking, as well as long-term sheltered bike parking shall be provided. Bicycle parking facilities shall be designed to maximize user convenience in terms of physical location, weather protection, security and ease of use, including but not limited to meeting the provisions of the City's Zoning By-law. Bicycle parking requirements will be identified through the development approval process.

### 7.1.7 Transportation Demand Management

a) The City may implement a comprehensive Transportation Demand Management program and may consider reduced parking requirements for development and/or redevelopment where a comprehensive Transportation Demand Management Report is submitted to the satisfaction of the City.

### 7.1.8 Implementation of the Transportation System

- a) The implementation of the Transportation System for WESTON 7 will be planned and designed to accommodate all modes of travel and for universal accessibility, prioritizing walking, cycling and transit. The planned street network, in accordance with the relevant policies of the VOP 2010 will balance the needs of all users while recognizing the importance of encouraging a range of active street life during both day and night.
- b) The Transportation System will be established incrementally through the development approval process. The network will be developed in conformity with the relevant policies of the VOP 2010. The intent is to ultimately develop a connected and continuous, grid-like network, while recognizing constraints that create barriers which limit the achievement of a completely connected network.
- c) Minor adjustments to the Transportation System identified on **Schedule 4**, through the development approval process, will not require an Amendment to this Plan provided the general intent and purpose of this Plan is maintained and the City is satisfied that the role and function of such roads and facilities are maintained.
- d) The Road Network identified on **Schedule 4** shall be conveyed to the municipality as a condition of approval of development.

### 7.2 Service Infrastructure + Utilities

### 7.2.1 General Policies

- a) Municipal service infrastructure includes water, wastewater and stormwater facilities that are a critical element in the development of WESTON 7. The objectives of this Plan with respect to municipal service infrastructure are to:
  - i. Provide adequate and sufficient systems of water supply, sanitary sewage disposal and storm drainage to all areas of development in WESTON 7 in accordance with the phasing policies this Plan and based on sound financial planning; and
  - ii. Develop necessary municipal service infrastructure enhancements and undertake improvements to existing servicing infrastructure bearing in mind the ultimate servicing requirements of the municipality, and the municipality's ability to finance such projects.
- b) Municipal service infrastructure in WESTON 7 shall be planned in an integrated and financially sustainable manner, having regard for the long-term development potential for WESTON 7 and including evaluations of long-range scenario-based land use planning and financial planning supported by infrastructure master plans, asset management plans, environmental assessments and other relevant studies and should involve:
  - i. Leveraging investments in municipal service infrastructure enhancements to direct growth and development in accordance with the policies of this Plan;
  - ii. Providing sufficient municipal service infrastructure capacity for the ultimate intensification of WESTON 7;
  - iii. Identifying the full life cycle costs of municipal service infrastructure and developing options to pay for these costs over the long-term, as determined by the City; and
  - iv. Considering the impacts of a changing climate.
- c) All development within WESTON 7 shall be provided with full municipal servicing infrastructure, unless otherwise exempted by this Plan.
- d) Generally, municipal service infrastructure and public and private utilities are permitted in any land use designation, with the exception within WESTON 7.
- e) In planning for the expansion of existing municipal service infrastructure corridors, the City will encourage the co-location of linear water, wastewater and stormwater service infrastructure, wherever possible.
- f) The processing and approval of development applications shall be contingent upon the availability of water and wastewater capacity within the local municipal system in addition to capacity identified by the Region of York.

Before the approval of any application for development, the City must be satisfied that adequate municipal service infrastructure, including overall system capacity, is available or can efficiently and economically be provided to support the proposal, in accordance with the phasing policies of this Plan.

Where adequate municipal service infrastructure does not exist, the City may not approve the application, or may use Holding (H) provisions in the Zoning By-law to regulate the timing of development. Where adequate servicing does not exist to support a proposed development, the City will not be obligated to provide such servicing in advance of development.

### 7.2.2 Municipal Water and Wastewater Servicing Infrastructure

a) Servicing infrastructure for water and wastewater shall be planned in a comprehensive manner and shall be guided by the recommendations contained in the City-wide Integrated Urban Water Master Plan Class Environmental Assessment. Phasing of development shall be coordinated with the phasing of municipal water and wastewater services.

### 7.2.3 Storm water Management Infrastructure

a) Storm water management in WESTON 7 shall be in accordance with the relevant policies of the VOP 2010 and shall be guided by the recommendations contained in the City-Wide Integrated Urban Water Master Plan Class Environmental Assessment.

b) Development in WESTON 7 is required to incorporate Low Impact Development measures wherever feasible to minimize runoff, reduce water pollution and enhance groundwater. These measures may include porous pavements, bioretention basins, enhanced swales, green roofs and rain gardens among others.

### 7.2.4 Utilities and Telecommunications Facilities

- a) Public and private utilities will be permitted in all land use designations and will be installed, where possible, within public road allowances. Where facilities cannot be located in a public road allowance, the provision of easements shall be permitted provided that their location does not detract from the function, amenity or safety of adjacent land uses.
- b) In planning for the expansion of existing and planned transportation and/or infrastructure corridors, the City will encourage the co-location of linear utilities and telecommunication facilities.
- c) All utilities and telecommunication facilities shall be located underground and be grouped into a single utility conduit, where feasible, in a road allowance or easement. Where facilities are required to be located above grade, such as telecommunications towers, the City shall require that appropriate locations are identified and/or cluster sites in consideration of City policies or procedures and that may take into consideration the location requirements for larger infrastructure elements, whether within public rights-of-way, or on private property.
- d) The City will support the provision of electronic communications technology involving high capacity fibre optics to enhance telecommunications services.

### 8.0 IMPLEMENTATION + INTERPRETATION

### 8.1 Implementation

### 8.1.1 Upper Tier Legislation/Plans

- a) The City shall implement this Plan by using the power conferred upon it by the Planning Act, the Municipal Act, the Development Charges Act and such other statutes as may be applicable. Further, the implementation and interpretation of this Plan shall be in accordance with the relevant policies of the VOP 2010 and the policies of this Plan.
- b) The City shall work cooperatively with the Province, York Region, relevant transit authorities and any other agency having jurisdiction, as well as with landowners, the public and developers, in order to facilitate and coordinate implementation of public and private development in WESTON 7, in accordance with this Plan.
- c) The City shall ensure that all construction shall adhere to the regulations of the Ontario Building Code, the Accessibility for Ontarians with Disabilities Act and any other relevant legislation.

### 8.1.2 Infrastructure

- a) The City shall assist York Region in protecting and obtaining lands required for rights-of-way, street widening and other facilities for the provision of public transit services including parking, other transportation facilities, services and utilities through the *development* process.
- b) Planned municipal service infrastructure enhancements and transportation system improvements shall be implemented through the *development* process as set out in the VOP 2010, including the conveyance of streets through the plan of subdivision, rezoning and/or site plan approval process. The City, at its discretion, in exceptional circumstances, may also directly purchase lands for planned infrastructure improvements.

### 8.1.3 This Plan

### **Plan Review**

- a) The City will review the policies of this Plan to identify planning issues and trends affecting the ongoing evolution of WESTON 7, to analyze the effectiveness of the policies of this Plan and to allow for adjustments and updating. It is critical to review, update, and consolidate this Plan from time to time to ensure its continued relevance and usefulness.
- b) The City will review existing and future legislation contained in the Planning Act, the Municipal Act, the Ontario Heritage Act, the Development Charges Act and other relevant Provincial

statutes that apply to areas of municipal jurisdiction. The City will, where appropriate, amend existing policy and/or By-laws or pass new By-laws to ensure land uses are properly regulated in accordance with the policies of this Plan, relevant legislation and associated regulations.

### Monitoring

- c) In order to evaluate the effectiveness of this Plan, the City will monitor development activity and changes in land use and may develop key performance indicators for this Plan. Where it is deemed necessary due to changes in the physical, social or economic makeup of the municipality, or as a result of new Provincial and/or municipal planning policy priorities/directions, this Plan shall be appropriately updated. The monitoring and measuring the performance of this Plan is critical to determine if:
  - i. The assumptions inherent to this Plan remain valid;
  - ii. The implementation of the policies fulfills the overall vision, principles and intent of the policies of this Plan;
  - iii. That development is being carried out in conformity with the policies of this Plan and consistent with the associated plans, guidelines and manuals adopted by the City; and
  - iv. The priorities identified in this Plan remain constant or require change.

### Amendments to this Plan

- d) An Amendment to this Plan shall be required where a policy, designation, Schedule, or principle is added, deleted or significantly altered. The City will consider applications for Amendments to this Plan within the context of the policies and criteria set out throughout this Plan. All Amendments to this Plan shall proceed in accordance with the Planning Act approval requirements set out in the VOP 2010. The responsible approval authority may be assisted in their review of a proposed Amendment by the any agency having jurisdiction.
- e) An applicant of an Amendment to this Plan shall be required to submit a Planning Justification Report to demonstrate the rationale for such an Amendment, and shall be required to evaluate and address such matters, including but not limited to:
  - i. Conformity/consistency with relevant Provincial legislation, policies and plans;
  - ii. Conformity to the vision, community values and policies of this Plan, and other City adopted By-laws, plans and guidelines;
  - iii. The need for the proposed Amendment;
  - iv. Suitability of the lands for the proposal;
  - v. Land use compatibility with the existing and future uses and built forms on surrounding lands; and
  - vi. Adequacy of municipal servicing infrastructure, the transportation system and public service facilities to support the proposed use.

### **Technical Revisions to this Plan**

- f) Technical revisions to this Plan will not require an Official Plan Amendment provided they do not change the intent of the Plan. Technical revisions include:
  - i. Changing the numbering, cross-referencing and arrangement of the text, tables, Schedules and maps;
  - ii. Altering punctuation or language for consistency;
  - iii. Correcting grammatical, dimensional and boundary, mathematical or typographical errors:
  - iv. Changing or updating appendices; and/or
  - v. Changing format or presentation.

### City of Vaughan WESTON 7 Secondary Plan - Draft 1 for Discussion

### 8.1.4 Development Applications

### **Pre-Consultation Meeting**

- a) To ensure that the development process is understood by all involved, the City shall require pre-consultation meeting(s) in accordance with the relevant provisions of the VOP 2010 to identify the need for and the scope of any required studies, information and materials to be submitted as part of the development application review process. The person or public body requesting approval shall submit a pre-consultation package for review by the City.
- b) Development applications submitted to the City prior to the formal pre-consultation meeting shall be considered incomplete and returned to the applicant, unless pre-consultation is not required by By-law or is waived.

### **Application Requirements**

- c) All applications for development within WESTON 7 shall be evaluated in the context of:
  - i. The availability of capacity within the municipal service infrastructure systems and the transportation system;
  - ii. Conformity with this Plan and the relevant policies of the VOP 2010; and
  - iii. Consistency with any applicable Design Guidelines, Master Plans, or any sustainable development standards adopted by the City.
- d) To ensure orderly development of WESTON 7, and the most efficient and economical use of existing infrastructure, justification shall be required with a development application to demonstrate through a Municipal Financial Impact Assessment, as it relates specifically to the development proposal, to the satisfaction of the City that:
  - i. Municipal service infrastructure capacity shall be identified by York Region and allocated to the proposed development by the City, and the associated capital costs for any enhancements shall not adversely affect the City's budget;
  - ii. Transportation system requirements, including transit, street network, and the Active Transportation Network are in place and/or available within a timeframe deemed acceptable to the City, and the associated capital costs for any improvements shall not adversely affect the City's budget;
  - iii. The requirements for the Pedestrian Realm Network and the delivery of Public Service Facilities are in place and/or available within a timeframe deemed acceptable to the City, and the associated capital costs associated with the Pedestrian Ream Network and Public Service Facilities required for the development shall not adversely affect the City's budget; and
  - iv. Adequate school capacity has been confirmed by the school boards including provision of school sites, as required, or such other alternative solution has been agreed upon by the school boards.
- e) As a condition of approval of development in WESTON 7, the City shall require the implementation of appropriate development agreements and other measures which may include front ending agreements and/or cost sharing agreements, to ensure that new development in WESTON 7 is coordinated and that the required commitments of funds, lands and services are secured and/or in place.

These agreements and other measures shall ensure that the reasonable costs of the identified municipal service infrastructure enhancements, transportation system improvements and the delivery of the Pedestrian Realm and Active Transportation Networks and Public Service Facilities are fairly and equitably shared without adverse impact on the City's financial capability. The agreements and measures permitted by this policy shall be only those permitted by law and otherwise agreed to by the landowner(s) and the City.

### **Complete Application Submission Requirements**

f) Any or all of the information outlined in the VOP 2010 and this Plan may be requested by the City from applicants to ensure that all relevant and required information pertaining to a development application is available at the time of submission, enabling the City to make informed decisions within the time periods prescribed by the Planning Act. Any information

### **City of Vaughan**

### WESTON 7 Secondary Plan - Draft 1 for Discussion

provided in support of an application for development submitted under the Planning Act is considered public, and is available for public review.

- g) In accordance with the relevant provisions of the VOP 2010, the City may require other important studies, information and materials to be submitted as part of the development application review process depending upon the nature, scale, location and potential impact of any specific application for development.
- h) For any application for development to be deemed complete, the following mandatory items shall be submitted to the City with all applications for development, and shall be carried out to the satisfaction of the City.
  - i. Application Form;
  - ii. Covering Letter;
  - iii. Record of Pre-consultation;
  - iv. Materials required by legislation/regulation;
  - v. Supporting documentation as required by the City and applicable agencies; and
  - iii. Required Fees and deposits, including a signed contingency deposit agreement where applicable.
- i) Within WESTON 7, the following studies shall be required for all applications for an Amendment to this Plan, or for an Implementing Zoning By-law:
  - i. Planning Justification Report;
  - ii. Development Concept Report or Block Plan, as determined by the City;
  - iii. Municipal Financial Impact Assessment;
  - iv. Attainable/Assisted Housing Delivery Strategy, where residential dwellings are proposed;
  - v. Infrastructure Capacity Impact Study;
  - vi. Transportation Impact Assessment;
  - vii. Record of Site Condition; and
  - viii. Assessment of Endangered Species/Species at Risk.
- j) The City may develop terms of references, guidelines, and/or standards to provide direction on the circumstances where certain supporting documentation will be required if not stipulated by this Plan and/or the content of the documents.
- k) The City may develop performance checklists or indices to assist with evaluating the merits of development applications in the context of the policies in this Plan addressing such matters as but not limited to healthy development, sustainability, climate change resiliency, green development and urban design.

### **Application Deemed Complete/Incomplete**

- I) All Information, supporting studies and materials prepared in accordance with the VOP 2010 and the policies of this Plan shall be subject to the following requirements for any application for development to be deemed complete:
  - i. All information, studies and materials required by the City shall be prepared by an appropriately designated qualified professional, in accordance with applicable legislation, to the satisfaction of the City, retained by, and at the sole expense of the applicant;
  - ii. The City may request or conduct a peer review of any information, studies and materials submitted where the City:
    - > Lacks the appropriate expertise and/or internal resources to review such information, studies and materials; and/or

> Is not satisfied with the extent and quality of the work submitted by the applicant.

Such peer review shall be completed by an appropriate agency or professional consultant retained by the City, at the applicant's expense. Where a peer review is requested by the City, the application may not be deemed complete until:

- > The peer review study has been submitted to the City, and the City is fully satisfied with the extent and quality of the work, including any requirements for additional or supplementary work identified through the peer review process; and
- > The City has been fully reimbursed by the applicant for the cost of the peer review study.
- m) Incomplete applications submitted to the City will not be accepted and shall be returned to the applicant. The City may deem an application to be incomplete and refuse all information, supporting documents and materials submitted as part of a complete application(s) if the city considers the quality of the submission unsatisfactory.

### 8.1.5 Implementing Zoning By-laws

- a) It is anticipated that this Plan will be implemented through a number of Implementing Zoning By-laws that are Development Site or Block specific. Implementing Zoning By-laws shall implement the policies of this Plan by regulating the use of land, buildings or structures in accordance with the provisions of the Planning Act and, where appropriate, may be more restrictive than this Plan.
- b) Implementing Zoning By-laws shall:
  - i. Include and refine the lists of permitted uses identified in this Plan. It is not the intent of this Plan that every permitted use within each designation necessarily be permitted on every site within the designation;
  - ii. Include regulations for development to ensure compatibility and appropriate transitions between different uses and built forms. Development standards within the Zoning Bylaw may include, among other matters, building setbacks, build-within zones, step backs, angular planes, lot area, lot coverage, lot frontage, height and gross floor area restrictions;
  - iii. Be approved by the City where the City is satisfied that:
    - > The proposed use and/or building/structure will be compatible with adjacent development;
    - > The proposed use does not pose a danger to adjacent uses by virtue of any defined hazardous nature;
    - > The proposed use will not pollute any water and/or soil or otherwise threaten the environment, including any endangered species or species at risk;
    - > The proposed use conforms to the policies and designations of this Plan, the VOP and the provision of the Planning Act; and
    - > Municipal service infrastructure, including municipal water and wastewater capacity and the transportation system is sufficient and available to support the proposed use.

### 8.1.6 Site Plan Approval

- a) Site Plan Approval will be used by the City in accordance with the provisions of the Planning Act as a means of achieving well-designed, functional, accessible, safe, sustainable built form and public space. Site Plan Approval is one of the key tools for implementing the City's policies on urban design in accordance with this Plan. Site Plan Approvals shall also be consistent with all applicable studies, master plans, guidelines and standards approved by the City.
- b) All development within WESTON 7, including public buildings shall be subject to:
  - i. Site Plan Approval, with the specific exemption of residential development that includes 10 dwelling units or less; and

- ii. The City's design review process, including review by the City's Design Review Panel, prior to the submission of formal *development* applications in accordance with the requirements of the Panel.
- c) Notwithstanding b) above, the City may exempt forms of development which would otherwise be subject to Site Plan Approval where it considers such approval to be unnecessary due to the type or scale of development proposed.

### 8.1.7 The Committee of Adjustment

- a) The Committee of Adjustment may consider minor variances, and other matters, to the Zoning By-law, in accordance with the provisions of the Planning Act.
- b) Decisions of the Committee of Adjustment will maintain the general intent and purpose of this Plan, and will be in accordance with requirements of the Planning Act and all other applicable legislation.

### 8.1.8 The Subdivision of Land

- a) Lot creation within WESTON 7 shall only be permitted where:
  - i. The lands are serviced by full municipal water supply and sanitary sewage disposal; and
  - ii. Access is provided to a City or Region-owned road of suitable function and quality to accept traffic generated by the proposed use.

### 8.1.9 Existing Uses

a) Land uses which legally existed as of the date of adoption of this Plan may be recognized by an appropriate zoning category in the Zoning By-law and extensions and/or the construction of accessory buildings may be permitted in accordance with the relevant policies of this Plan.

### 8.1.10 Other Planning Tools

### **Inclusionary Zoning**

a) Pursuant to the Planning Act, Inclusionary Zoning may be implemented by the City within WESTON 7. Inclusionary Zoning would authorize the inclusion of attainable/assisted housing units within buildings or projects containing other residential units, and for ensuring that those attainable/assisted housing units are maintained as such over time.

### **Community Improvement**

b) The City may identify WESTON 7 as a Community Improvement Area under the Planning Act. Further, WESTON 7 may in whole or in part be further designated by by-law as a Community Improvement Project Area, for which a detailed Community Improvement Plan will be prepared in accordance with policies of the VOP 2010.

### Community Benefits Charge By-law

- c) The City may prepare a background study and enact a By-law under the provisions of the Planning Act, to ensure that the capital cost of defined Community Benefits can be collected. The background study will articulate those community benefits that may be considered for funding under the Community Benefits Charge By-law, including consideration of:
  - i. Attainable/assisted housing;
  - ii. Public art;
  - iii. Improvements to the Pedestrian Realm and/or Active Transportation Networks; and
  - iv. Other public service facilities.
- d) It is the objective of this Plan that any Community Benefit fees collected in WESTON 7 be spent in WESTON 7. As such, the City may enact a Community Benefits Charge By-law that applies only to WESTON 7.
- e) In addition to the exemptions included within the Planning Act, the City may exempt some or all of the Community Benefits Charge or exempt certain development or redevelopment from

the Community Benefits Charge as a means to promote specific development, redevelopment or revitalization objectives in accordance with this Plan.

### **Parkland Dedication**

- f) The City has the authority to require parkland dedication, or cash-in-lieu of parkland dedication under the Planning Act. That authority shall be utilized to acquire the Urban Park elements of the identified Pedestrian Realm Network. Within WESTON 7, all cash-in-lieu of parkland dedication funds resulting from development within WESTON 7, shall be spent by the City to enhance the supply of public parkland or to fund parkland improvement projects within WESTON 7. Parkland dedication shall be required at the rate of:
  - i. 2% of the land area for industrial or commercial development;
  - ii. 1 hectare per 600 dwelling units for residential development; and
  - iii. 5% for all other forms of development.
- g) Notwithstanding f) above, residential developments and mixed use developments with Development Sites greater than 5 hectares shall make a maximum parkland dedication, or cashin-lieu equivalent contribution of 15% of the Development Site area. Residential developments and mixed use developments on Development Sites of 5 hectares or less shall make a maximum parkland dedication/cash-in-lieu equivalent contribution of 10% of the Development Site area.
- h) It is the objective of the City to utilize its parkland dedication authority to acquire/secure the Urban Squares identified symbolically on **Schedule 1** as a first priority. Second priority Pedestrian Realm elements include the smaller scale Urban Park elements identified on **Schedule 3**.
- i) On all development sites or blocks of 1,500 square metres or greater, the proposed development shall include an Urban Park land contribution with a minimum frontage on a public street of 7.5 metres, and a minimum size of 75 square metres.
- j) The City shall accept Strata Parks as contributions to the required parkland dedication on a site by site basis, subject to appropriate legal agreements, to the satisfaction of the City. The City shall also Privately Owned Public Spaces (POPS) as contributions to the required parkland dedication on a site by site basis, if all of the following requirements have been secured through appropriate legal agreements, to the satisfaction of the City. The subject POPS shall be:
  - i. Designed in accordance with City design guidelines;
  - ii. Maintained in accordance with City maintenance protocols; and
  - iii. Open and accessible to the public for at least 14 hours per day.

### **Development Charges By-law**

- k) To implement specifically the required growth related costs anticipated for the long-term development of WESTON 7 in accordance with the policies of this Plan, the City may prepare a background study and enact an Area Specific By-law under the Development Charges Act, to ensure that the initial capital cost of growth related services does not place a financial burden upon the City's existing taxpayers, and to ensure that new taxpayers bear no more than the growth-related net capital cost attributable to providing the current level of services.
- I) The City shall exempt all components of any development that fulfills the attainable/assisted housing target within WESTON 7. Further, the City may exempt some or all of the Development Charge or exempt certain development or redevelopment from the Development Charge as a means to promote specific development, redevelopment ,or revitalization objectives in accordance with this Plan.

### **Community Planning Permit System**

m) The City may prepare a background study and enact a By-law under the provisions of the Planning Act, to establish a Community Planning Permit System within WESTON 7.

### **Holding By-law**

n) Pursuant to the Planning Act, the City may pass a Holding By-law for the purpose of delaying development within specific areas until the development criteria contained in the phasing

policies of the various land use designations in addition to all other relevant policies of the City, Region and Province has been satisfied.

- o) Land subject to holding provisions shall be identified within the Zoning By-law by the placement of an "H" immediately after the relevant zone symbol. Permitted uses within areas subject to holding provisions shall be limited to the uses existing at the time of the passing of the Holding By-law. The Holding By-law may also be utilized to restrict the expansion of existing uses.
- p) Without limiting the generality of the foregoing, it is the intent of this Plan that holding provisions may be applied in circumstances where the anticipated use of a parcel of land conforms with this Plan but the actual development of the lands for the intended use to be premature pending the requirements and/or conditions of development. Such municipal requirements and/or conditions of development may include, but shall not be limited to, the following:
  - i. That adequate municipal service infrastructure, including water and wastewater capacity allocation are available to service the proposed development;
  - ii. That necessary capacity in the transportation system facilities is available to service the proposed development;
  - iii. That a Development Concept Plan or Block Plan for one or more parcels of land has been prepared;
  - iv. That draft plans of subdivision/condominium and/or site plan agreements, where deemed appropriate, have been executed; and
  - vi. That all necessary studies have been prepared.
- q) The holding symbol shall be removed from the lands so zoned by an Amendment to the Zoning By-law once the City is satisfied that development can proceed in accordance with the policies of this Plan and that the provisions of the Hold are met, including any required studies and entering into development agreements with the City, where applicable.

### **Interim Control By-law**

r) Where the City, has by By-law or Resolution, directed that a review or a study be undertaken with respect to development within WESTON 7, it may pass an Interim Control By-law pursuant to the Planning Act which serves to control the use of land, buildings or structures within WESTON 7.

### **Temporary Use By-law**

- s) Pursuant to the Planning Act, temporary uses may be permitted. Before passing a By-law to permit a temporary use, the City shall be satisfied that the following requirements, which are relevant to the specific application are, or will be, fulfilled in order to safeguard the wider interests of the general public:
  - i. That the proposed development is consistent with the temporary nature of the proposal;
  - ii. That the proposed use will be compatible with adjacent uses;
  - iii. That the size of the parcel of land and the building to be used is appropriate for the proposed use;
  - iv. That services such as water, sewage disposal and roads are sufficient;
  - v. That any undue, adverse impacts such as noise, vibration, fumes, smoke, dust, odour, lighting and traffic generating capacity are considered to ensure that the temporary use will not be detrimental to adjacent uses or the wider community,
  - vi. Where necessary, neighbouring uses will be protected by the provision of areas for landscaping, buffering or screening, appropriate setbacks for buildings, structures or uses, devices or measures to reduce nuisances, regulations for alleviating undue, adverse effects;
  - vii. That the By-law has suitable regulations in regard to setbacks, lot coverage, parking and other such items as may be required either through the text of the By-law or by reference to the City's Zoning By-law; and

viii. That the use is in keeping with the intent of this Plan.

### 8.1.11 Conveyance/Acquisition of Lands

- a) Where lands have been identified as required for the construction of the street network or for parkland, and where such lands are the subject of a development application, the dedication of such lands shall be required as a condition of development approval, in accordance with the Planning Act.
- b) It is the intent of the City to work cooperatively with the Region, the Province, the Government of Canada, Land Trusts and private property owners to increase of supply of attainable/assisted housing in accordance with the policies of this Plan.
- c) The City may establish a Land Securement Fund to be used to contribute to the costs of land acquisitions for the purposes of implementing this Plan in accordance with the provisions of the Planning Act. Mechanisms to secure lands within WESTON 7 for the purposes of implementing this Plan in accordance with the provisions of the Planning Act may include, but are not limited to, the following property acquisition tools:
  - i. Land dedications/conveyance;
  - ii. Voluntary sale and public purchase through funds allocated in the City's budget;
  - iii. Land swaps/exchanges;
  - iv. Donations, gifts, bequests from individuals and/or corporations;
  - v. Density transfers; and/or
  - vi. Other appropriate land acquisition methods.
- d) The City may provide an annual budget allocation for a Land Securement Fund and may authorize staff to pursue funding partners and other funding opportunities for the purposes of implementing this Plan.

### 8.1.12 Municipal Finance

- a) The implementation of this Plan must be fiscally responsible, by ensuring that the required capital expenditures to provide required municipal service infrastructure enhancements and transportation system improvements are paid for in an equitable and appropriate manner.
- b) Development will be monitored to ensure that a balance is maintained between demands for municipal service infrastructure enhancements and transportation system improvements and the overall fiscal capacity of the City.
- c) Where possible, the City will use financial mechanisms available to it under any legislative authority, including the Municipal Act, Development Charges Act, Planning Act and any other applicable legislation, for the purposes of land use planning and the provision of municipal service infrastructure enhancements, transportation system improvements, the Public Realm and Active Transportation Networks and any identified community benefits.
- d) The City may request a Municipal Financial Impact Assessment from the owner/applicant of any development application. The terms of reference of such a study will be determined by the City. The Assessment will be prepared, and may be peer reviewed at the owner/applicant's expense. Development applications or proposals may be refused or deferred on the basis of financial impact and burden on the City, if suitable mitigation measures are not available.
- e) It is the intent of this Plan that, wherever possible, the City, on the basis of the policies contained within this Plan, establish a staged program for the implementation of municipal service infrastructure enhancements, transportation system improvements, public works and/or any other municipally-assisted projects within WESTON 7. A five-year capital improvement program should be developed to systematically implement necessary capital improvements. This program should be reviewed annually as part of the capital budget procedure.
- f) The City will undertake capital works programs, in accordance with the approved capital budget, to provide the municipal service infrastructure enhancements and the transportation system improvements that are necessary to facilitate the ongoing development of WESTON 7.

### 8.2 Interpretation

### 8.2.1 Land Use Boundaries and Roads

- a) The location of boundaries and symbols, including land use designations shown on the Schedules to this Plan, are intended to indicate the general location, except where they coincide with highways, roads, railways, watercourses or other bodies of water, or other clearly recognizable or defined physical features. Future road and active transportation networks shown on the Schedules to this Plan are illustrated in approximate locations only. As such, Amendments to this Plan will not be required in order to make minor adjustments to the approximate land use boundaries, location of roads, or service area boundaries, provided that the general intent of this Plan is preserved. Such minor deviations will not necessarily be reflected on the attached Schedules to this Plan.
- b) Where a parcel of land is subject to two or more land use designations, the policies of each designation shall apply to the portion of the lands so designated.

### 8.2.2 Numeric Standards

a) It is intended that all numeric standards be considered approximate and not absolute. Amendments to this Plan shall not be required for minor variations from the criteria providing the general intent of this Plan is maintained.

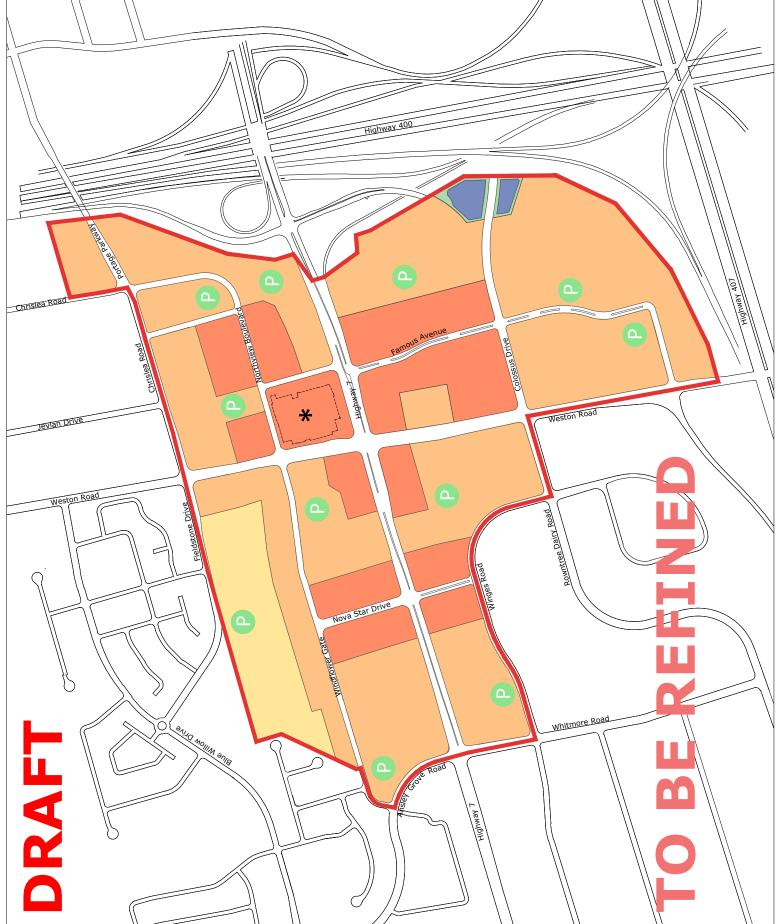
### 8.2.3 Subsequent Legislation/Companion Documents

- a) Where a Provincial or Federal Act, regulation or guideline is referred in this Plan, it is intended that such reference be interpreted to include any subsequent legislation, regulation or guideline that may replace the specified Act. Similarly, where reference is made to Region or Provincial Ministries or agencies, it is intended that such reference be intended to include any Ministry, agency or government branch who may assume responsibility for a particular policy/regulation currently administered by the referenced organization.
- b) Where reference is made to any Council adopted Master Plan, Strategy, Guidelines Manual, or municipal By-law, or any Appendix to this Plan, it is intended that such reference be interpreted to include any subsequently revised or updated version, policy, regulation or guideline that may replace the specified companion document, or municipal By-law or any Appendix to this Plan.

### 8.2.4 Technical Revisions

a) Where an error is discovered in the text or a Schedule such as a typographical, grammatical, spelling, numbering or other similar type of mistake, the error may be corrected without obtaining an amendment to the Official Plan provided that the general intent, purpose and substance of the Official Plan is maintained.

## Schedule 1 Weston 7 Land Use Designations Legend Low-Rise Residential Mixed-Use II Mixed-Use II Mixed-Use II Mixed-Use II Amangement Pond \* Existing Stormwater Management Pond \* Existing Development (Centro Square) Quadrants Quadrants August 2023



# DRAFT

## **Schedule 2**Weston 7 Building Height

### Legend

Secondary Plan Area

Low-Rise - up to 3 Storeys

Mid-Rise - up to 8 Storeys

High-Rise I - up to 18 Storeys

High-Rise II - 19+ storeys

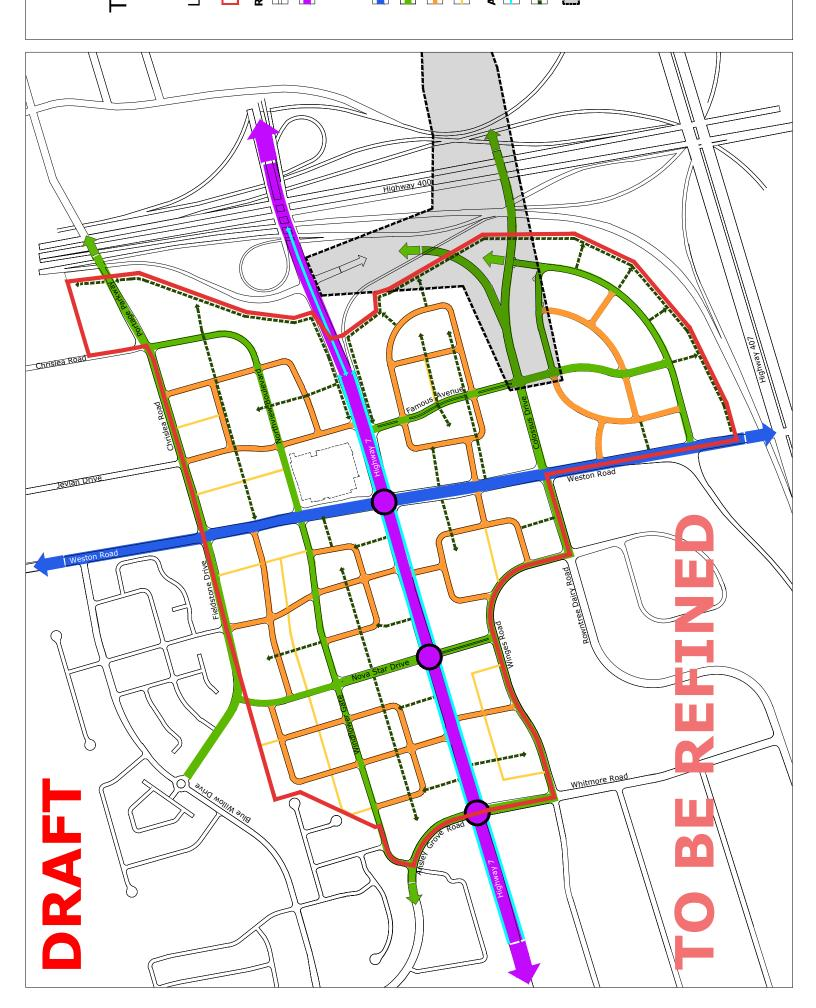
Existing Development (Centro Square)

## **Schedule 3**Weston 7 Pedestrian Realm Network

DRAFT

Connecting Links/Courtyards

August 2023



## Schedule 4 Weston 7

Transportation System

### Legend

Secondary Plan Area

### Road and Transit Network

Existing Roads

Regional Road 7 - Regional Rapid Transit Corridor

Bus Rapid Transit (BRT) Stop

Weston Road - Major Arterial Road

Collector Road

Local Road

Laneway

## **Active Transportation Network**

Existing Cycle Track

Active Transportation Link

Colossus Drive Corridor Protection Area

