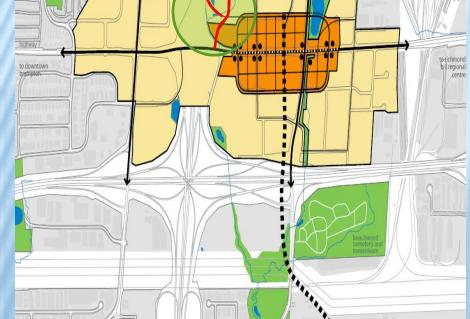
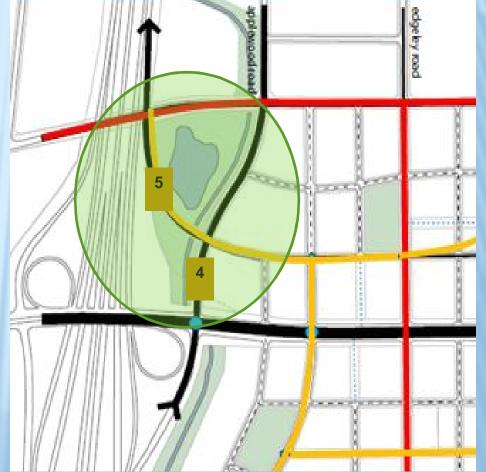


## Links 4 and 5 Still Key Elements

# Official Plan Amendment 528 Reconfigured Links 4 and 5







#### **Creditstone Road Upgrading**



- Support intensification with in VMC and Jane Street corridor
- widening from 2 to 5 lane cross section south of Highway 7
- widening from 4 to 5 lane cross section north of Highway 7 to Rutherford Road
- serves as an eastern bypass to divert truck traffic from Highway 7 to Portage, Langstaff and eventually Colossus
- ROW widening required to 35 m.







#### **Portage Parkway Extension**



- new 4 lane collector from Jane Street to Creditstone Road
- requires creek crossing and some property for new ROW
- compatible with OPA 528
- provides relief for Highway 7 by functioning as a northern bypass particularly for trucks







### **Colossus Drive Extension-Long Term** (new crossing of Highway 400)



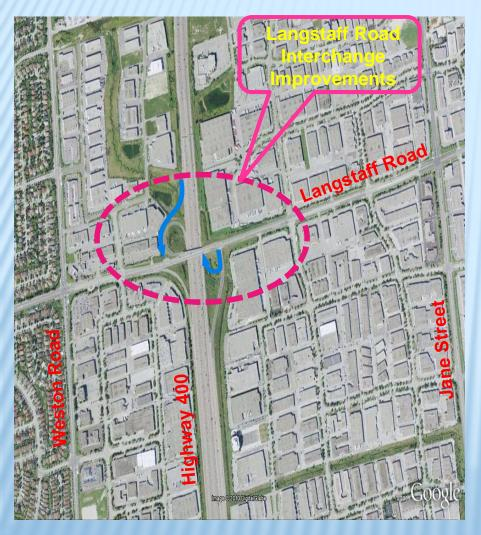
- 4 lane collector from West of Highway
   400 to Interchange Way
- Highway 7 Serves as a southern bypass to divert traffic from Highway 7 including trucks.
  - Increases roadway system capacity
  - Improves travel times
  - Facilitates enhanced transit
  - Costly, but significant system benefits







### Langstaff Road / Hwy. 400 Interchange Improvements



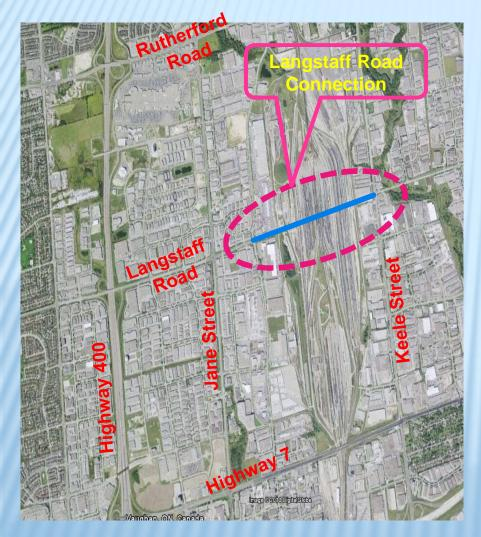
- NB on-ramp is proposed to be located in the SE quadrant of the interchange (existing NB off-ramp may need to be relocated)
- SB off-ramp is located in the NW quadrant (existing SWM pond may need to be reconfigured)
- new traffic signal required on Langstaff Road west of Hwy. 400
- integral component of VMC truck strategy
- divert traffic away from Hwy. 7 interchange, particularly trucks







### Langstaff Road Across CN Rail Yard



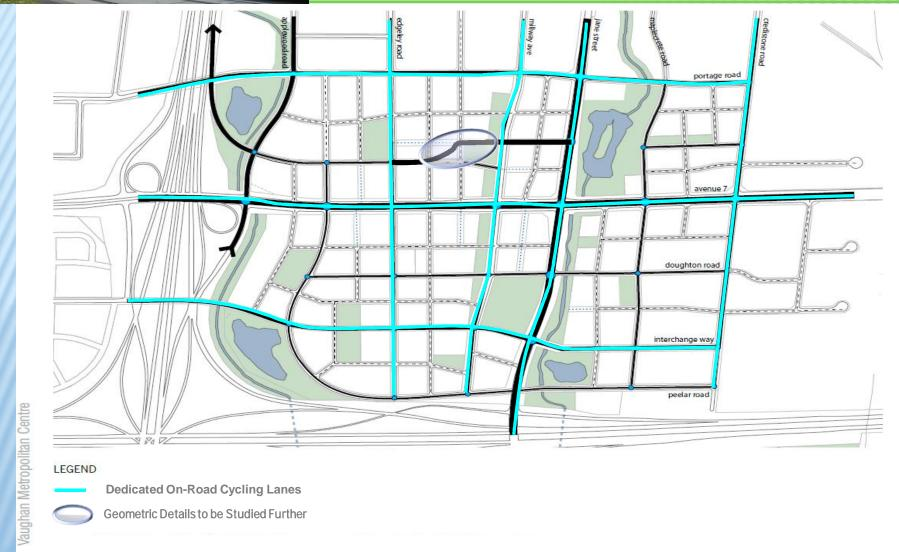
- would increase the traffic movements at the Highway 400 / Langstaff Road interchange, thus relieving the Highway 7/400 and Rutherford/400 interchanges.
- new connection would provide a substantial increase in east-west capacity.
- this link will provide relief to both Highway 7 and Rutherford Road.
- will link residential developments west of Weston Road to industrial areas east of CN rail yard.







### VMC Proposed Cycling Network



### **Truck Route Proposals**

