

COMMITTEE OF THE WHOLE (PUBLIC HEARING) – FEBRUARY 5, 2019 COMMUNICATIONS

		<u>ltem</u>
Distr	ibuted February 4, 2019	
C1	C. Afentakis, Kirby Road, Kleinburg, dated January 30, 2019	1 & 2
C2	Robert Lenz and Family, Kirby Road, Vaughan, dated February 4, 2019	1 & 2
<u>Distr</u>	ibuted February 5, 2019	
C3	Ms. Hannah Cardaci, dated February 4, 2019	3
<u>Distr</u>	ibuted February 5, 2019 (at the meeting)	
C4	Mr. Claudio P. Brutto, Brutto Consulting, Edgeley Boulevard, Vaughan, dated February 5, 2019	1 & 2
C4	Presentation material provided by Mr. Claudio Brutto, Brutto Consulting, dated February 5, 2019	1 & 2

Disclaimer Respecting External Communications

Communications are posted on the City's website pursuant to Procedure By-law Number 7-2011. The City of Vaughan is not responsible for the validity or accuracy of any facts and/or opinions contained in external Communications listed on printed agendas and/or agendas posted on the City's website.

Please note there may be further Communications.

January 30, 2019

PUBLIC HEARING COMMUNICATION

Date: Feb 5/19 ITEM NO. 122

City of Vaughan 2141 Major Mackenzie Dr. Vaughan, ON L6A 1T1

Attention: Mark Antoine, Senior Planner OR

To Whom it may Concern

Hello:

My name is Constantine Afentakis. I received your letter about

Property 11363 Regional Road 27 File # OP.17.007 and

Property 11063 and 11197 Regional Road 27 File # OP.17.008

Basically you are proposing a meeting to tell me (us) about your plans to destroy another section of this beautiful land!

We all know that this is a done deal, all you are trying to do with your letter and your meetings is to throw dust in our eyes, and tell us how beautiful this is going to be for us!

Since you are giving me the opportunity to reply, here are my thoughts.

This part of our earth you plan to destroy by covering it with cement will never see the daylight. A land that produces local food for us, birds, flowers, butterflies, find home here, trees that produce oxygen, a land full of life is going to live in darkness for millions of years. In my opinion, it is the funeral of this land.

Did it ever occur to you, Mr. Developer, and you politicians?? that the ground is the lungs of the earth? What will happen if you keep covering it with cement and put weight on it (so fast) every single day? How long will it last before it explodes? And all this for what? For Mr. Developers to put more money into your big pockets, well, more property taxes so you can spend it unwisely as usual. It is sad, really sad. Politicians, what politicians, a joke!: As Plato said, "If you never enter politics in your life you will be always governed by people worse than yourself."

All about money!

Listen to ABBA's song sometime!

Please explain to me what "Entering the Green Belt" means?? How big is the Green Belt, and why do you call it "Green Belt"? Is it supposed to be protected?? From construction?

Since your mind has been made up already and nothing will stop you, what remains only are some questions by me, a concerned citizen that loves nature in our neighbourhood so I can say at least I did something about it.

Questions

- 1. Which road is going to carry this heavy traffic? A very tired, poor, old, exhausted, sad looking, already busy Hwy 27? One lane highway? What a joke! I demand an answer whether a study was conducted on this issue.
- 2. Was an environmental study done? Did you notice there is a river nearby? Take a walk and look at all the garbage people are throwing near the bridge. Did you consider of this river being flooded if the water has no place to go? With all your cement where are you going to put it? I demand an answer if an environmental study has been done?

In conclusion, this is what you will be doing:

- 1. Kill a beautiful part of our earth
- 2. Increase traffic so driving to work will be a nightmare (already is).
- 3. Increase pollution
- 4. Increase noise
- 5. Upset people that live around this area for a long time and love it
- 6. Collect a lot of property taxes money
- 7. Fill Mr. Developers' big pockets with more cash.

Mr. Developers, do something different. You are already multimillionaires. <u>Buy a section of earth and protect it, let it be, give it as a gift to our earth,</u> but to do that you must love this earth and have a vision. Imagine for a minute, if you do that the happiness you will feel deep inside your heart.

As the late Hawking said, "We are in danger of destroying ourselves by our greed and stupidity. We cannot remain looking inwards at ourselves on a small and increasingly polluted area of our overcrowded planet."

Mr. Developers and politicians put your signature on this deal.

"I participated in destroying (killing) this beautiful part of our earth."

Shame, shame, shame.

C. Afentakis Kirby Road Kleinburg, ON Subject:

FILE OP.17.007 AND OP.17.008 - HEARING SUBMISSIONS

PUBLIC HEARING COMMUNICATION

CZ

Date: Fcb 5/19 ITEM NO. 140

From: Robert Lenz &

Sent: February-04-19 8:57 AM

To: DevelopmentPlanning@vaughan.ca

Cc:

Subject: FILE OP.17.007 AND OP.17.008 - HEARING SUBMISSIONS

Good day, please find a list of requests and comments from property owners at Kirby Road regarding the development applications OP.17.007 and OP.17.008, Kirby 27 Developments Limited and East Kleinburg Developments Inc./1045501 Ontario Inc for councils consideration at the upcoming Committee of the Whole (Public Hearing) February 5, 2019.

- 1. Elimination of Street "B" intersection at north end of property with Kirby Road. With regards to safety, location is very poor for this intersection to be placed here and will cause vehicular accidents in the future as the road is crested by a blind hill to the west and a blind curve approaching from a lower elevation to the east. Cars entering and exiting will not have sufficient sight line and time to negotiate oncoming traffic. Also, traffic congestion on Kirby is already unacceptable at rush hour times, this road can not handle additional traffic traveling on it.
- 2. Property at Kirby Road be allowed at the developers expense and property owners approval, noise, barrier and light intrusion prevention measures to safeguard the existing property if an intersection is allowed at Street "B" and Kirby Road. Possible items could include as additions to the property noise solutions through increased vegetation, fencing, headlamp absorption alternatives so head lamps from vehicles are not shining onto the property, traffic control to stop cars that may drive straight through the intersection.
- 3. Developer to safeguard and guarantee the continued, satisfactory and uninterrupted use of well water supply to all adjacent properties.
- 4. Creation of a buffer zone along north end of property adjacent to Kirby Road to allow proper accommodation of City Planned Trails (Pedestrian and Bicycle Network: Facility Types, Vaughan Nov. 2012) as is allowed for along west side of the property adjacent to Highway No. 27.
- 5. All new residences to be fully detached in keeping with the current area style.
- 6. Street "A" at Highway No. 27 should be controlled by signals for safety.
- 7. Pedestrian walkways leading from inside the new neighbourhood to access the trail around the development in the buffer zone.

Sincerely,

Robert Lenz and Family

Kirby Road



February 04, 2019

RECEIVED

FEB 0 4 2019

CITY OF VAUGHAN CLERKS DEPARTMENT

Public Hearing

Committee of the Whole Vaughan City Hall, Council Chamber PUBLIC HEARING C3

Date: Feb 5/19 ITEM NO. 3

To Mayor Bevilaqua and Council,


Re: Property Development 88 Simmons Street,

located south of Rutherford Road and west of

Regional Road 27, Shown as "Subject Lands"

on Attachments # I and # 2 - Ward 2.

Thank you for including my considered evaluation the above proposed property. After examining the "Notice and all Attachments, as well as consulting with an architect opinion, I believe that this particular area is much more suited for industrial and Commercial development pather than for recidential development particularly because of the proximity to the railway tracked and its potential hazards to the environment, but also because the entire sorroundings are already heavily industrialized. It is clear to me that condor should mainly be built on main arteries and certainly with residential housing excess trappic, excess shade, and falling ice months. I am a bed-bound disabled elderly am unable to attend the council meeting and truly hope that my most considered opinion in the form of this letter truly taken into



12.5

Monra respectfully,

Stanhah (asolaci)

Hannah Cardaci

(Public Spirited Citizen)



999 Edgeley Blvd -- Unit 6 Vaughan, ON, L4K 5Z4 PUBLIC HEARING CH COMMUNICATION

Date: Feb 5 | 9 | ITEM NO. | +2

(416) 453-6197 Email: cbrutto@bruttoconsulting.ca

February 5th, 2019

Mr. Jason Schmidt-Shoukri

Deputy City Manager, Planning and Growth Management City of Vaughan 2141 Major Mackenzie Drive Vaughan, ON L6A 1T1

Re:

11363 & 11063/11191 Highway 27, City of Vaughan File No. OP.17.007 and OP.17.008

Dear Mr. Schmidt-Shoukri:

We are the Planning Consultants for Humberplex Developments Inc. who are owners of property to the immediate south of the subject applications.

We have had an opportunity to review the materials that were available via the City's website. This letter outlines our questions and concerns arising from our review to date of the applications that are before the Committee of the Whole Public Hearing of February 5th 2019. We will be providing further input as the approval process continues. Our comments are noted below and do not appear in any particular order but we have outlined our concern with the Transitional Policies of the Greenbelt Plan first in this submission.

1. The applicant has gone to great lengths to justify why the lands which are partially within the Greenbelt Plan enjoy transitional status under the Plan. The proponent indicates that OPA 601 was in place prior to the approval of the Greenbelt Plan (December 16, 2014).

In such cases the proponent advises that the lands are not required to conform to the Greenbelt Plan. The key reference in the Greenbelt plan is Section 5.2.1. Careful consideration needs to be applied to the interpretation of Section 5.2.1. The heading of this section reads "Decisions on Applications Related to Previous Site-Specific Approvals".

It is important to note that OPA 601 was not a site-specific approval. OPA 601 is a comprehensive Community Plan in which the subject lands are located. OPA 601 designates the Golf Course lands as Special Use-Golf. Within that designation there is a provision that limited residential development may occur provided the development does not detract from the major use of the lands as a golf course.

There has been a liberal use of the transitional provisions in the Greenbelt Plan which requires a more rigorous review by staff.

2. Comment Number 1 leads to some misgivings about the future status of environmental features on the properties. The proposal stretches the interpretation of the need to conform to the Greenbelt Plan to the benefit of the applicant for development purposes rather than embracing an environment first approach to development.

This misgiving is heightened by the proponent's request to maintain the valley lands associated with the Humber River Valley with OP.17.007 in private ownership. It begs the question; what entity is best suited to be the stewards of environmental protection on these two sites? It is noteworthy to observe that there are already a significant number of golf holes within the Humber River Valley associated with the Golf Course.

Is the retention of the easterly lands within the OP.17.007 intended to keep open the possibility that additional golf associated uses are intended for that land? We ask Council and the TRCA to subject this request to a further and fulsome review. Is it not the policy of the City and the TRCA to maintain environmental lands in the public trust?

3. We note that a considerable amount of technical work has been undertaken on the subject applications. There appears to be a distinct lack of communication about the whole process. There has been no formal outreach to our Client and others in the neighbourhood that are most affected by this proposal; that is, the Boulevard neighbourhood to the immediate south of the subject applications.

This development is a major departure from the existing development on site. Particularly in respect of the golf course lands. There was no indication in OPA 601 or VOP 2010 that the tableland portions of the golf course would be considered for such dense residential development. Section 9.2.2.17 clearly provides; inter alia, that:

"a. Private open Spaces shall consist of cemeteries and golf courses, which shall contribute to the overall open space network, and the former Keele Valley Landfill and form Township of Vaughan Landfill Sites."

Property owners along the southerly boundary of the proposal have very serious concerns in respect of the subject development proposal, having relied on VOP 2010 and OPA 601 as important and valid planning documents directing land use in Kleinburg-Nashville as part of their due diligence undertakings. There is a need for clarity and certainty in respect of the interpretation of the Greenbelt Plan transitional policies.

4. While the applicant relies considerably on OPA 601 in their interpretation of Greenbelt Plan transitional status, the applicant fails to adhere to the basic land use tenants of OPA 601. OPA 601 envisaged future residential development of the lands associated with OP.17.008. It is clear from OPA 601 that there would be modest residential growth on those lands.

The application that is before Committee cannot be described as modest. In fact, quite the opposite when a request is being made for a midrise building on the golf course lands. It is apparent that the

applicant is cherry picking policies in OPA 601 to its apparent advantage in recusing these lands from the Greenbelt Plan while proposing significant residential development which OPA 601 advised would be modest - thereby ignoring this policy direction.

5. It is noteworthy to point out that OPA 601 envisaged limited residential development within the area of the current golf course and that this type of development should not detract from the major use of the site as a golf course. OPA 601 is clear. Residential uses should be ancillary to the golf course.

The proponent's Planning Justification Report for OP.17.008 omits critical language from OPA 601. The consultants planning report states at page 49 that the subject site was identified for Special Use-Golf with permissions for residential uses (the word *limited* not included in planners' statement). As noted above, the policy speaks to "limited" residential development. This begs the question of the validity of the Planning Justification Reports as it pertains to this item and the use of OPA 601 to justify the transitional status relative to the Greenbelt Plan. We ask staff to carefully consider all matters pertaining the transitional status and the use of OPA 601 for the sole purpose of justifying significant residential density on site.

- 6. It is highly noteworthy to advise that OPA 601 makes its way into the very Official Plan Amendments that the proponent seeks to have approved. References to OPA 601 within the proposed amendment speak to not only Greenbelt transitional status but also indicates as follows "The development proposal meets the general intent of the Special Use-Golf and Valley Area land use provisions of OPA 601". This statement requires rigorous scrutiny. A major residential development was not envisaged on the subject lands in OPA 601 or VOP 2010. We do not agree that the proposal meets the general intent of OPA 601 as it relates to the subject applications.
- 7. This leads us to the adoption of VOP 2010. The City Official Plan 2010 is consistent with OPA 601. It designates the property, Schedule 13, as Private Open Space in respect of its development as a golf course. If there was an intent to redevelop the golf course for the type of intensive residential uses currently proposed, it ought to have been reviewed as such during the processing of the VOP 2010. This was not the case. That would have been the ideal time as the VOP 2010 underwent a City-wide comprehensive review.

The proposal that is before the Committee should be subject to a municipal wide review given the scale of the proposed development and the major departures from the current designation. The City is being asked, without a comprehensive city-wide review, to approve two Official Plan Amendments that would result in revisions to:

Schedule 1 Urban Structure,
Schedule 2 Natural Heritage Network,
Schedule 3 ESAs and ANSIs,
Schedule 13 Land Use,
Schedule 14 c Areas Subject to Site Specific Plans (Volume 2 of VOP 2010).

8. VOP 2010 underwent a vigorous municipal wide review and was subject of many public consultations and reports that came before Council. As part of the VOP 2010 planning exercise the City was required to identify areas of Intensification to satisfy Provincial intensification targets. The area of Kleinberg-Nashville is not identified as an area of intensification.

Intensification areas are noted as:

Vaughan Metropolitan Area, Regional Intensification Corridors like Highway 7 and Yonge Street, Primary Centers,

Primary Intensification Corridors such as Jane Street and Major Mackenzie Drive, Key Development Areas which are Intensification Corridors that link and complement planning for Primary and Local Centers and Local Centers.

We ask that careful consideration be undertaken in respect of the City intensification policies as it relates to the subject sites. The land use designation contained in VOP 2010 for the golf course was considered to be appropriate for the use existing on site.

- 9. The amendments that are being sought would permit golf course uses into the Natural Area according to the planning reports prepared by the applicant. Golf course uses could include clubhouse facilities, maintenance buildings and driving ranges. The applicant advises simply that the expansion or relocation of the clubhouse further into the "Natural Areas" is not contemplated. This is no guarantee that it would not happen as the applicant will continue to rely on the Greenbelt transition policies if its transition policy interpretation were to prevail.
- 10. VOP 2010 provides that should a Private Open Space (golf course included) cease to exist, appropriate alternate land use shall be determined through an Official Plan Amendment process and be subject to an area specific study.

In reviewing the documents that have been posted on the website, we see no evidence of an area specific study being undertaken. The City is being asked to process two proposed Official Plan amendments without the benefit of an area specific study. That study should involve the entire community of Kleinburg-Nashville.

Also, the proponent is seeking to undertake a Scoped Block Plan subsequent to the approval of the proposed Official Plan Amendment. We believe that this planning process is flawed. Approving the proposed Official Plan Amendment(s) first invalidates the Scoped Block Plan process which would follow. A scoped Block Plan is contemplated and there is no valid reason for scoping the process.

It is noteworthy to advise that these applications can be deemed to be Major Development in light of the area in which the development is contemplated. The development of these lands will have far reaching implications on the community as a whole. It is far too simplistic to scope the Block Plan without proper regard for implications on the wider community. The scoped Block Plan process is fundamentally flawed from the perspective of proper community planning.

11. In reviewing the proposed Official Plan Amendments, we note that they will not be finally determinative of the ultimate density or built form on the subject properties. If the proposed Official Plan Amendments are approved as currently constituted, there is no clear mechanism for controlling the number, type and location of units that could be built on this site.

The Concept Plans that are included in the Planning Justification Reports do not and will not form part of the Official Plan Amendments. The Scoped Block Plan is not a *Planning Act* mandated process. The next *Planning Act* mandated process will be the Plans of Subdivision and Rezoning's. There is no control on the number of units if the plans of subdivision are consistent with the Land Use Schedules that form part of the Official Plan Amendment.

The majority of the subject properties are proposed to be designated as Low-Rise Residential. This designation permits Detached Houses, Semi-Detached Houses, Townhouses and Public and Private Institutional Buildings. In the event that these Official Plan Amendments are approved as they are currently constituted each of these built forms will be permitted anywhere on the respective sites. As indicated, the Concept Plan does not form part of the Official Plan Amendment.

There is a great deal of uncertainty as to the type of units, number of units or the location of where each of the built forms will be situated. This is being deferred to the Plan of Subdivision and Zoning stages. Regarding the Mid-Rise Mixed Use proposed designation. There is a great deal of uncertainty as to what could be built in that location and what impacts it may have on the community and whether this is the appropriate location for this type of intensification.

The Planning Consultant indicates in letters to the City dated December 5th 2018, as it relates to Population and Density the following:

The development, including the golf course, will have an estimated population of 1,500 people, 360 jobs and will achieve a density of approximately 10 units per hectare and approximately 41 residents and jobs per hectare. The population and density for the proposed development may change through the planning process as layout, unit type and yield are determined in conformity with the VOP 2010 and this Official Plan Amendment (OPA)

In our opinion, the applications as currently constituted are premature. The process has been non-inclusive as it pertains to the most affected residents to the south of the golf course. There are significant implications to the environment resulting from inconsistent applications of the Greenbelt Plan.

There is a request to maintain in private ownership the lands associated with the Humber River Valley which is not consistent with the typical process whereby these lands are deeded to a public entity. Stewardship of natural environmental lands should rest with a public authority. There is a clear direction in the proposal that any golf course related uses could be located within the natural environmental area. There exists only a notation in the proponents Planning Justification Report that advises that at this time no further golf course related development is contemplated in the natural environmental area. This provides no assurance that golf course related uses will not be placed in the natural environmental area. Full protection of the natural environmental area is a mainstay of VOP 2010.

There is a lack of clarity in the density and location of unit types built into the proposed Official Plan Amendments. The impacts of approving the Official Plan Amendments as currently constituted will only be determined at the stage of the Plans of Subdivision and Rezoning. It is conceivable that the ultimate plans of subdivision could propose many more residential units than are currently illustrated as the plans are conceptual in nature.

In closing, there are many concerns that arise from the two Official Plan Amendment applications that are before this Committee. First and foremost is the proper interpretation of the Greenbelt Plan transitional policies. Vaughan is understood to be a City where plans are well vetted and expressed to the Public in a comprehensive fashion. These applications raise many questions and concerns that should be addressed by City Planners and other experts that are reviewing the reports and plans. There is a common theme in the reports that is disturbing as it relates to certainty in protecting the natural environment area which is a vested right for all of the residents of Vaughan.

On behalf of our Client we would like to ensure that this communication forms part of the record for this Public Meeting. We respectfully ask to receive directly any correspondence of decisions of Council arising from these two applications. We would invite and appreciate an opportunity to meet with City staff, the TRCA and the Province as well as the Proponent at any mutually convenient time.

Yours truly,

Claudio P. Brutto, MCIP, RPP

Claused Buto

President

Brutto Consulting

cc. Mark Antoine (Mark.Antoine@vaughan.ca), Senior Project Planner, City of Vaughan

cc. Humberplex Developments Inc., Client

cc. Gerard C. Borean, J.D (gborean@parenteborean.com), Client Solicitor

PUBLIC HEARING C5
COMMUNICATION C5
Date: 6519 ITEM NO. 1+2

Presentation to Committee of the Whole Public Hearing

February 5th, 2019


Brutto Consulting on behalf of Humberplex Developments Inc.

11363 & 11063/11191 Highway 27, City of Vaughan

File No. OP.17.007 and OP.17.008



Major Development for Kleinburg-Nashville



BEFORE



AFTER

OP Schedule Amendments

- The City is being asked to approve two Official Plan Amendments that would result in revisions to:
 - 1) Schedule 1 Urban Structure
 - 2) Schedule 2 Natural Heritage Network
 - 3) Schedule 3 Environmentally Sensitive Areas (ESAs) and Areas of Natural Scientific Interest (ANSIs)
 - 4) Schedule 9 Future Transportation Network
 - 5) Schedule 13 Land Use
 - 6) Schedule 14c Areas Subject to Site Specific Plans





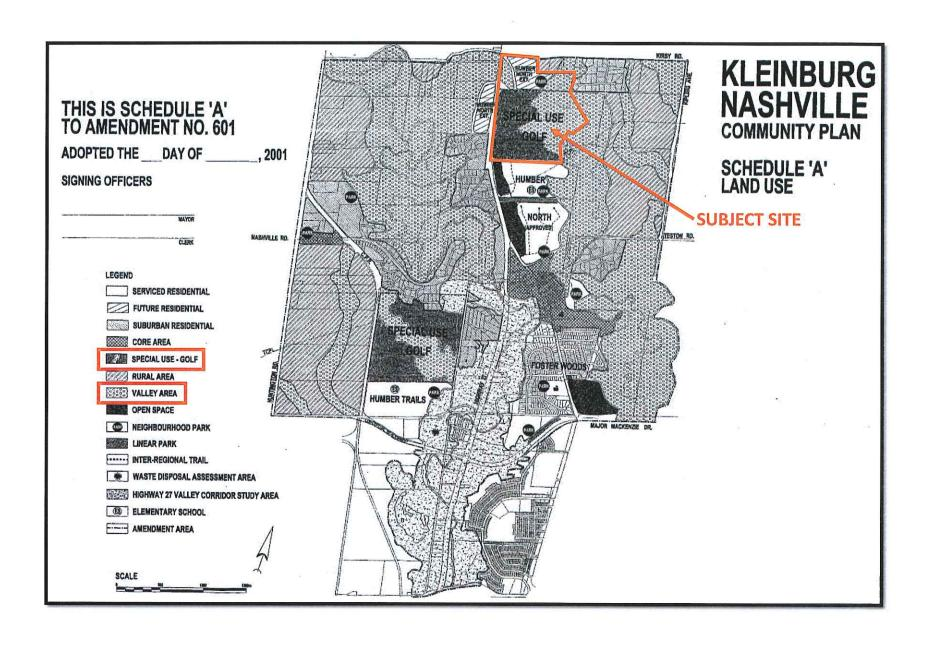
Greenbelt (2017) Transition Policies

5.2.1 Decisions on Applications Related to Previous Site-Specific Approvals

Where an official plan was amended prior to December 16, 2004 to specifically designate land use(s), this approval may continue to be recognized through the conformity exercise addressed in section 5.3 and any further applications required under the *Planning Act* or the *Condominium Act*, 1998 to implement the official plan approval are not required to conform with this Plan.

Where a zoning by-law was amended prior to December 16, 2004 to specifically permit land use(s), this approval may continue to be recognized through the conformity exercise described in section 5.3, and any further applications required under the *Planning Act* or the *Condominium Act*, 1998 to implement the use permitted by the zoning by-law are not required to conform with this Plan.

Applications to further amend the site-specific official plan or zoning by-law permissions referred to above for uses similar to or more in conformity with the provision of this Plan are also permitted. All such applications should, where possible, seek to achieve or improve conformity with this Plan.



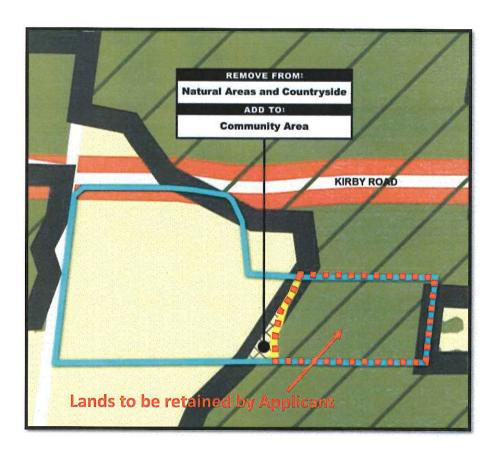
Intensification Areas of VOP (2010)

- The Subject Properties are not within the "Intensification Areas" of the VOP (2010).
- Kleinburg-Nashville is not identified as an Intensification Area.
- The VOP 2010 notes the following Intensification Areas:
 - · Vaughan Metropolitan Centre;
 - Regional Intensification Corridors like Highway 7 and Yonge Street;
 - · Primary Centers;
 - Primary Intensification Corridors such as Jane Street and Major Mackenzie Drive;
 - Key Development Areas which are Intensification Corridors that link and complement planning for Primary and Local Centers and Local Centers.
- The properties are considered "Stable Areas" and are designated "Natural Areas and Countryside" and "Community Areas" under Schedule 1 – Urban Structure of the VOP (2010).



Retaining Valley lands in Private Ownership (OP.17.007)

- As part of OP. 17.007 the applicant is proposing to retain the eastern part
 of the site generally associated with the Humber River Valley consisting of
 approximately 16 acres.
- It is general policy that environmental lands be transferred to a public body, either the City or the Toronto Region Conservation Authority (TRCA).
- The eastern portion of the of the Subject Lands designated "Natural Areas and Countryside" are proposed to be retained by the applicant.
- It is unclear to what the intent is in keeping this portion of the lands.



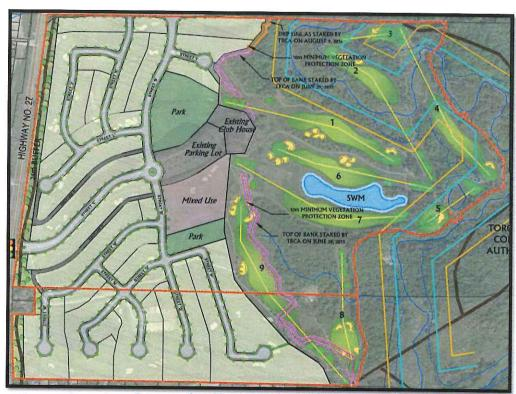
Community Outreach

- There has been no formal outreach to the immediate local community to the south that we are aware of, yet a considerable amount of technical work has been undertaken on the subject applications.
- This development is a major departure from the existing development on site. Particularly in respect of the golf course lands.
- There was no indication in OP 601 or VOP (2010) that the tableland portions of the golf course would be considered for such dense residential development.
- The development of these lands will have far reaching implications on the community as a whole.



Golf Course Uses in Natural Area

- The applicant advises simply that the expansion or relocation of the clubhouse further into the "Natural Areas" is not contemplated.
 - This is no guarantee that it would not happen.



Proposed Golf Course Uses in Natural Area

Prematurity

- Should Private Open Space (golf courses included) be redesginated, the VOP (2010) requires that appropriate alternate land uses be determined through an Official Plan Amendment process and be subject to an Area Specific Study.
- The City is being asked to process two Official Plan Amendments without the benefit of an Area Specific Study.
- The Official Plan Amendment applications also do not include a cap on density.
 - The proposed residential uses may range from single detached home to townhouses and up to 12 storey buildings
- The development of these lands will have far reaching implications on the community as a whole. It is far too simplistic to include only the subject lands without proper regard for implications on the wider community.
- The proposed OPAs are premature and fundamentally flawed from the perspective of proper community planning.

POPULATION & DENSITY

The development will have an estimated population of 780 people, 20 jobs and will achieve a density of approximately 11 units per hectare and approximately 43 residents and jobs per hectare. The population and density for the proposed development may change through the planning process as layout, unit type and yield are determined in conformity with the VOP 2010 and this Official Plan Amendment (OPA).

OFFICIAL PLAN AMENDMENT

Amendments to Schedules 9 and 13 in Volume 1, Schedule 14-C in Volume 2, and to site-specific policies in Volume 2, Chapter 13 of the City of Vaughan's Official Plan are required to implement the proposed redevelopment of the site.

LAND USE

The "Low-Rise Residential" Official Plan designation proposed for the lands will permit ground related built form such as single detached dwelling units and townhouses, as well as parks and stormwater management faculties.

Extract from Addendum to Planning Opinion Report for OP.17.007 (Dec 5th, 2018)

POPULATION & DENSITY

The development, including the golf course, will have an estimated population of 1,500 people, 360 jobs and will achieve a density of approximately 10 units per hectare and approximately 41 residents and jobs per hectare. The population and density for the proposed development may change through the planning process as layout, unit type and yield are determined in conformity with the VOP 2010 and this Official Plan Amendment (OPA).

OFFICIAL PLAN AMENDMENT

Amendments to Schedules 9 and 13 in Volume 1, Schedule 14-C in Volume 2, and to site-specific policies in Volume 2, Chapter 13 of the City of Vaughan's Official Plan are required to implement the proposed redevelopment of the site.

LAND USE

The "Low-Rise Residential" Official Plan designation proposed for the lands will permit ground related built form such as single detached dwelling units and townhouses. "Mid-Rise Mixed-Use" permits mid-rise mixed-use buildings up to a max height of 12 stories.

Extract from Addendum to Planning Opinion Report for OP.17.008 (Dec 5th, 2018)

Concluding Comments

- · Validity of applying Greenbelt Plan Transition Policies
- Disposition of Valleylands (Public vs. Private)
- · Communications with most affected community
- Significant changes to VOP 2010
- Approval of Official Plan Amendments prior to full consideration of densities and built form is premature
- The first order in the planning process should be the determination of Transition Policies